
Crime in Utah Quarter y Report Department of Public Safety

January - September 2002





Department of Public Safety Robert L. Flowers, Commissioner

Bureau of Criminal Identification Nannette Rolfe, Bureau Director



Introduction

This quarterly *Crime in Utah* report is published by the Bureau of Criminal Identification to give governmental leaders and citizens a better understanding of criminal activity in the state. The report is a compilation of crime data reported by local law enforcement agencies throughout the state. The data is reported under the guidelines of the Uniform Crime Reporting (UCR) program, a national program which uses generic crime definitions to ensure that crime data is comparable across political boundaries. BCI forwards data collected from Utah law enforcement agencies to the FBI, who in turn combines it with data from other states to compile and publish an annual report called *Crime in the United States*.

UCR data is collected in two formats: "summary based reporting" which has undergone only minor changes since the 1930's, and "incident based reporting" (IBR) which uses computer technology to collect more detailed information. The summary based system is still used by about half of Utah law enforcement agencies. Therefore, the data from agencies participating in the IBR system is also presented in the summary format to ensure comparable numbers. IBR data is also presented in more detail in a separate section of this report.

In the summary based system, crimes are divided into two categories: *Part I Crimes*, which include criminal homicide (murder, nonnegligent manslaughter, and manslaughter by negligence), forcible rape, robbery, aggravated assault, burglary, larceny-theft, motor vehicle theft, and arson; and *Part II Crimes*, which include all other non-traffic crimes. The Part I crimes, except manslaughter by negligence, make up the "crime index" used by the FBI to track our nation's crime situation. Therefore, these crimes are often referred to as *index crimes*. The number of known offenses and arrests are reported on Part I Crimes, while only arrests are reported on Part II Crimes. If multiple Part I offenses are committed in the same criminal episode, only the most serious offense is reported.

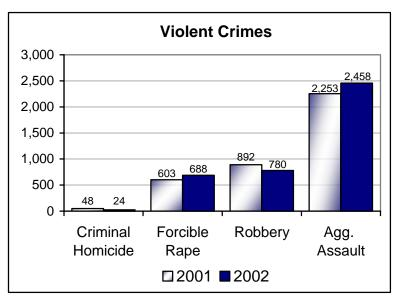
The Part I Crimes are also categorized as *violent crimes* (murder and nonnegligent manslaughter, forcible rape, robbery, and aggravated assault) and *property crimes* (burglary, larceny-theft, motor vehicle theft, and arson) for analysis purposes.

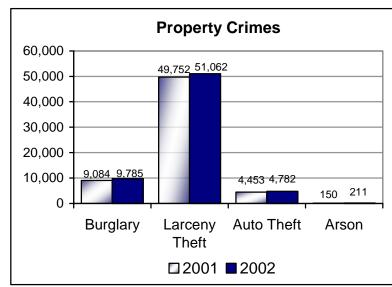
The statistics presented in this report are only as accurate as the data provided by the local law enforcement agencies. Sixteen law enforcement agencies did not submit data for this report.

Summary Analysis

- ◆ During the first nine months of 2002 a total of 69,790 index crimes were reported. This is a 3.8% increase over the same period in 2001, in which there were 67,235 index crimes reported.
- ♦ Violent crime **increased 4.06%**. Murder decreased 50.0%, robbery decreased 12.56%, while rape increased 14.10%, and aggravated assault increased 9.10%.
- ♦ Property crime **increased 3.78%**. Burglary increased 7.72%, larceny increased 2.63%, motor vehicle theft increased 7.39%, and arson increased 40.67%.
- ♦ There were 86,946 arrests reported in the first nine months of 2002. This is up 1.07% from the same time last year. Adult arrests **increased 2.41%**, juvenile arrests **decreased by 3.01%**.
- ♦ The dollar value of property stolen during the first nine months of 2002 was \$62,956,972, down by 16.95% from last year. Reported recoveries totaled \$18,257,324, a 38.22% decrease from last year.

SUMMARY BASED REPORTING Crime Trends - January to September 2002





PROPERTY BY TYPE AND VALUE	Sto	len	Reco	vered
Type of Property	2001	2002	2001	2002
Currency, Notes, Etc.	\$4,160,984	\$4,578,942	\$150,739	\$662,303
Jewelry and Precious Metals	\$7,495,652	\$3,847,303	\$4,384,021	\$189,741
Clothing and Furs	\$1,289,161	\$1,514,326	\$142,818	\$125,916
Locally Stolen Motor Vehicles	\$22,776,434	\$25,054,435	\$10,820,800	\$11,826,803
Office Equipment	\$13,137,510	\$2,883,885	\$158,167	\$153,159
Televisions, Radios, Stereos, etc.	\$5,740,535	\$5,657,398	\$260,257	\$228,845
Firearms	\$337,883	\$392,749	\$47,887	\$46,303
Household Goods	\$1,385,024	\$922,426	\$52,770	\$89,051
Consumable Goods	\$464,391	\$340,115	\$48,866	\$52,169
Livestock	\$93,616	\$214,155	\$34,664	\$93,558
Miscellaneous	\$18,924,044	\$17,551,238	\$13,449,423	\$4,789,476
Total	\$75,805,234	\$62,956,972	\$29,550,412	\$18,257,324

Crime Index Offenses By Contributing Agency -- January to September 2002

				Agg.			Auto			
Agency	Homicide	Rape	Robbery	Assault	Burglary	Larceny	Theft	Arson**	2002 Total	2001 Tota
Beaver County S.O.	0	0	2	7	9		1	0	64	100
Minersville PD			Reports No	t Received						
Box Elder County S.O.	0	1	1	0	21	70	4	. 0	97	143
Brigham City PD	0	5	1	13	101	344	24	- 2	490	455
Garland PD			Reports No	t Received						
Mantua PD			Reports No	t Received						
Perry PD	0	0	0	3	13	24	2	. 0	42	13
Tremonton PD	0	1	0	3	22	109	6	0	141	135
Willard PD	0	0	0	3	12	24	4	. 0	43	39
Cache County S.O.	0	5	0	12	36	200	13	0	266	412
Cache-Rich Drug Task Force***	0	0	0	0	0	0	0	0	0	(
Logan PD	0	10	0	23	81	642	11	0	767	599
North Park PD	0	2	0	8	23	153	2	. 0	188	151
Smithfield PD	0	6	0	2	13	65	1	0	87	
USU PD	0	0	0	0	7	93	0	0	100	
Carbon County S.O.	0	4	0	7	30	50	4	. 0		
CEU PD	0	1	0	0			1	0		
East Carbon PD	0	0		4	11	25	0			
Helper PD	0	0		5	9		3			32
Price PD	0	4	2	13	56	277	11		364	
Wellington PD	0	0			1	9	0			
Daggett County S.O.	0	0		2	3		0			
Davis County S.O.	, ,		•	ata on Page				0		Ì
Bountiful PD	0	1	3		89	607	35		1	638
Centerville PD	0	1	0	6	52	242	8			
Clearfield PD	0	12		24	123	530	39	-		
Clinton PD	0	0		5	34	144	7		191	136
Farmington PD	0	3		7	28		6	· ·		210
Kaysville PD	0	8		10		277	10	-	388	
Layton PD	2	17	9	60	271	1,441	81	14	1	
North Salt Lake PD	0	1		3	49		15			
Sunset PD	0	6			15	56	8	1		84
Syracuse PD	0	0		6		96	10		137	
West Bountiful PD	0	0		0		124	4	0	1	
Woods Cross PD	0	3		3		146	18	-		176
Duchesne County S.O.	0	0		6		67	9			
Roosevelt PD	0	2		8	12	105	12	-		
Emery County S.O.	0	2			24		6			
Garfield County S.O.			Reports No	-		100			100	17.
Grand County S.O.	0	3	1	1	15	68	15	0	106	114
Moab PD	0	1	0	9	42	238	9			
Iron County S.O.	0	2					9	-		
Brian Head Marshal	0									
Cedar City PD	0	0		18			17	1		
Parowan PD		0		t Received	30	700	- 17	<u> </u>	. 525	12
SUU PD	0	1	0	1	0	25	0	0	26	
Juab County S.O.		-	Reports No	Ţ		20	0	1		72
Nephi PD	0	1		2	28	59	1	. 0	95	96
Kane County S.O.	U		Reports No	t Received	20	38		T	. 33	30
Big Water Marshal				t Received						NA
Kanab PD	0	1		1	5	39	1	0	49	
Millard County S.O.	1	2		11	32		26	-		
Morgan County S.O.	<u>'</u>			ata on Page		223	20	0		50
Piute County S.O.	0	0			3	7	2		1	
Rich County S.O.***	0	1					Δ	. 0		
Salt Lake County S.O.	5	91			1,129	6,592	642	1		
Alta Marshal	3	91	Reports No		1,129	0,092	042		0,142	11,10
Granite School District PD	0	0			4.4	90	0	0	100	17/
	0	0		80 t Received	11	90	0	1	182	179
Jordan School District PD				1	101	070	46.	_	105	4.004
Midvale PD	0	20			161	870	124		, -	
Murray PD	1	21					166			
Salt Lake City PD	4	75		437	1,549		1,202			
SLCC PD	0	0					0	0		
Sandy PD	0	16	20	95	398	1,937	126	15	2,607	2,53

^{*}This agency did not submit a full nine months of data
**The Bureau of Criminal Identification receives the arson statistics from the State Fire Marshal.
***The Cache-Rich Drug Task Force covers both Cache and Rich counties.

Crime Index Offenses By Contributing Agency -- January - September 2002

Agency	Homicide	Rape	Robbery	Agg. Assault	Burglary	Larceny	Auto Theft	Arson*	2002 Total	2001 Total
South Jordan PD	0	2	3			423	16	4	617	492
South Salt Lake PD	1	32	29	55	254	811	238	0	1,420	1,53
University Of Utah PD	0	2	0		16	428	16	0	468	444
West Jordan PD	0	22	19	94	324	1,924	182	0	2,565	1,539
West Valley City PD	1	43	78	226	646	3,613	493	22	5,122	5,326
San Juan County S.O.	0	0	0	11	9	22	1	1	44	36
Blanding PD	1	1	0	4	13	12	0	0	31	
Monticello PD	0	0	0	0	0	9	2	0	11	28
Sanpete County S.O.	0	2	1	6	49	71	3	0	132	107
Ephraim PD	0	1	0	2	22	66	2	0	93	38
Fairview PD			Reports No	t Received						
Fountain Green PD			Reports No	t Received						
Gunnison PD	0	1	0	7	4	25	0	0	37	66
Moroni PD			Reports No	t Received						
Mt Pleasant PD			Reports No	t Received						
Sevier County S.O.	0	5	1	3	26	95	5	1	136	143
Richfield PD	0	7	1	3	28	229	2	0	270	233
Salina PD	0	1	0	3		135	6	0	151	96
Summit County S.O.	0	1	0			132	9	0	159	346
Kamas PD				t Received						
Park City PD	0	5	3		60	389	10	0	470	289
Tooele County S.O.	0	2	0			107	4	9	167	107
Grantsville PD	0	3	<u>v</u>	8		82	7	0	122	100
Stockton/Rush Valley PD	0	0	0			3	0	0	5	100
Tooele PD	0	10	8			321	57	0	566	24
Wendover PD	0	0	0			10	0	0	21	24
Uintah County S.O.	0	0				91	9	0	169	20.
-	0	0	0			19	6	0	37	204
Naples PD	0	0		9						41
Vernal PD		1	2			293	10	0	342	328
Utah County S.O.	0	7	3			151	19	0	258	150
Alpine/Highland PD	0	0	0			148	8	0	201	165
American Fork PD	0	3	0			590	41	2	765	574
BYU PD	0	0	0			250	2	0	262	217
Lehi PD	0	2	1	8		170	25	0	320	264
Mapleton PD	0	0	0			67	6	0	100	79
Orem DPS	1	10	11	26		2,314	130	0	2,767	2,376
Payson PD	0	3	1	5		237	19	0	309	282
Pleasant Grove/Lindon PD	0	1	2	5		564	45	4	717	398
Provo PD	0	29	21	85		1,923	91	24	2,475	2,439
Salem/Woodland Hills PD	0	0	0		39	90	1	0	131	100
Santaquin/Genola PD	0	1	0			71	4		96	5′
Spanish Fork PD	1	1	3			567	16		720	748
Springville PD	1	3	0	21	150	468	26	0	669	620
Utah County Major Crimes Task Force	0	0	0		1	5	2	0	9	19
UVSC PD	0	0	0	5	1	67	0	0	73	66
Wasatch County S.O.	1	0	0	8	30	75	5	0	119	85
Heber City PD	0	0	0	0	8	10	1	0	19	45
Washington County S.O.	0	8	1	45		218	30	0	357	207
Dixie College PD			Reports No	t Received						
Hildale PD	0	0	0	1	0	1	0	4	6	ţ
Hurricane PD	0	1	0	2	22	124	17	0	166	130
Leeds PD	0	0	0	0	0	0	0	0	0	(
St. George PD	1	56	0	63	172	884	65	13	1,254	99
Wayne County S.O.	0	0	0	5	4	29	1	0	39	43
Weber County S.O.	0	3	1	10	116	370	31	7	538	595
Harrisville PD	0	0	1	0		43	0	0	51	68
North Ogden PD	0	1	0	5	35	182	4	0	227	234
Ogden PD	3	69	64	234		2,607	320	17	3,955	3,854
Pleasant View PD	0	3	0			117	4	0	156	124
Riverdale PD	0	1	4	6		281	22	1	335	325
Roy PD	0	11	5			513	37	3	709	717
South Ogden PD	0	0	4	0		444	21	1	526	44
Washington Terrace PD	0	3	0			181	7	1	225	125
WSU PD	0	<u> </u>	0			76	1	0	92	7

^{*}This agency did not submit a full nine months of data
**The Bureau of Criminal Identification receives the arson statistics from the State Fire Marshal.

Arrest Data by Agency - January to September 2002

Agency	Adult Arrests	Juvenile Arrests
Beaver County Sheriff	193	
Minersville PD*		IDS
Box Elder County Sheriff*	106	11
Brigham City PD	190	
Garland PD*	N	IDS
Mantua PD*		IDS
Perry PD	61	8
Tremonton PD	70	57
Willard PD	36	1
Cache County Sheriff	580	295
Cache-Rich Drug Task Force	4 264	0 656
Logan PD North Park PD	1,264 143	54
Smithfield PD	29	34
USU PD	62	13
Carbon County Sheriff	186	8
CEU PD	0	0
East Carbon PD	75	29
Helper PD	116	10
Price PD	354	144
Wellington PD*	51	0
Daggett County Sheriff*	66	5
Davis County Sheriff**		
Bountiful PD	323	234
Centerville PD	363	75
Clearfield PD	608	328
Clinton PD	170	64
Farmington PD	237	171
Kaysville PD	215	194
Layton PD	1,302	622
North Salt Lake PD	197	35
Sunset PD	242	98 100
Syracuse PD West Bountiful PD	230 252	90
Woods Cross PD	408	107
Duchesne County Sheriff	285	71
Roosevelt PD	626	225
Emery County Sheriff	233	36
Garfield County Sheriff*		IDS
Grand County Sheriff	178	26
Moab PD	391	117
Iron County Sheriff	325	32
Brian Head Marshal*	4	0
Cedar City PD	811	241
Parowan PD*		IDS
SUU PD	11	
Juab County Sheriff*		IDS
Nephi PD	186	
Kane County Sheriff* Big Water Marshal*		IDS IDS
Kanab PD	188	
Millard County Sheriff*	260	123
Morgan County Sheriff**	200	123
Piute County Sheriff*	36	5
Rich County Sheriff	44	16
Salt Lake County Sheriff	7,508	
Alta Marshal*		IDS
Granite School District PD	71	1,032
Jordan School District PD*	N	IDS
Midvale PD	856	382
Murray PD	1,562	363
Salt Lake City PD	11,283	1,309
SLCC PD*	18	0
Sandy PD South Jordan PD	1,584	1,217
	431	248

Ageney	Adult Arrests	Juvenile Arrests
Agency South Salt Lake PD	948	119
University Of Utah PD	96	8
West Jordan PD	1,661	805
West Valley PD	3,153	1,389
San Juan County Sheriff	97	15
Blanding PD	142	59
Monticello PD*	29	15
Sanpete County Sheriff	68	42
Ephraim PD	121	28
Fairview PD*	N	DS
Fountain Green PD*		DS
Gunnison PD	148	
Moroni PD*		DS
Mt Pleasant PD*		DS
Sevier County Sheriff*	196	100
Richfield PD	267	154
Salina PD	78	59
Summit County Sheriff*	169	16
Kamas PD*		DS
Park City PD	264	72
Tooele County Sheriff Grantsville PD	206 136	29
	136	66
Stockton/Rush Valley PD Tooele PD	823	0 280
Wendover PD*		0
Uintah County Sheriff	37 842	267
Naples PD	142	267
Vernal PD	642	227
Utah County Sheriff	1,175	242
Alpine/Highland PD	106	69
American Fork PD	647	251
BYU PD	121	21
Lehi PD*	232	85
Mapleton PD	190	33
Orem DPS	1,788	776
Payson PD	405	122
Pleasant Grove/Lindon PD	397	286
Provo PD	2,279	628
Salem/Woodland Hills PD	124	47
Santaquin/Genola PD	88	80
Spanish Fork PD	611	222
Springville PD	526	203
Utah CO Maj Crimes T Force	378	13
UVSC PD	56	25
Wasatch County Sheriff	154	7
Heber City PD*	144	0
Washington County Sheriff	801	0
Dixie College PD*		DS
Hildale PD	7	22
Hurricane PD	102	10
Leeds PD	2 709	1 164
St. George PD Wayne County Sheriff	2,708 41	1,164 13
Wayne County Sheriff Weber County Sheriff*	642	105
Weber County Sheriff* Harrisville PD*	93	105
North Ogden PD	239	89
Ogden PD	5,188	1,257
Pleasant View PD	3,166	1,237
Riverdale PD	300	108
Roy PD	513	174
South Ogden PD	418	139
Washington Terrace PD	265	63
WSU PD	66	5
STATE TOTAL	66,398	20,548

NDS - No Data Submitted

Juvenile: an individual 17 years of age or younger - Adult: an individual 18 years of age or older

*This agency submitted less than 9 months of data

**These agencies are in NIBRS "Testing Status." They submitted NIBRS test data, but no summary based data, so arrest totals cannot be shown for them.

Arrest Data by Offense January to September 2002

Juvenile Arrests		
	Total A	rrests
Crime Category	2001	2002
Murder & Nonnegligent Manslaughter	4	5
Manslaughter by Negligence	0	1
Forcible Rape	50	43
Robbery	31	41
Aggravated Assault	281	327
Burglary	442	414
Larceny/Theft	4,750	4,578
Motor Vehicle Theft	235	253
Simple Assault	1,575	1,531
Arson	84	87
Part 1 Crime Arrests	7,452	7,280
Forgery and Counterfeiting	58	69
Fraud	49	57
Embezzlement	6	5
Stolen Property Offenses	154	143
Vandalism	1,089	1,099
Weapons Offenses	269	213
Prostitution	3	0
Sex Offenses	139	130
Sale/Opium	4	1
Sale/Marijuana	94	65
Sale/Synthetic Narcotics	2	12
Sale/Other	24	26
Possess/Opium	13	30
Possess/Marijuana	822	863
Possess/Synthetic Narcotics	15	27
Possess/Other	208	269
Bookmaking (Horse and Sport)	0	0
Numbers and Lottery	0	0
All Other Gambling	0	0
Offense Against Family and Children	24	25
D.U.I.	134	148
Liquor Laws	2,135	2,110
Drunkenness	167	74
Disorderly Conduct	1,347	1,515
Vagrancy	168	123
All Other Offenses	4,637	4,398
Curfew and Loitering	1,472	1,228
Run-Aways	701	638
Part 2 Crime Arrests	13,734	13,268
Grand Totals	21,186	20,548

Adult Arrests		
	Total A	Arrests
Crime Category	2001	2002
Murder & Nonnegligent Manslaughter	36	23
Manslaughter by Negligence	5	4
Forcible Rape	119	87
Robbery	191	169
Aggravated Assault	558	669
Burglary	653	757
Larceny/Theft	6,359	6,845
Motor Vehicle Theft	224	368
Simple Assault	6,047	5,885
Arson	50	41
Part 1 Crime Arrests	14,242	14,848
Forgery and Counterfeiting	744	834
Fraud	469	610
Embezzlement	13	5
Stolen Property Offenses	410	484
Vandalism	1,277	1,351
Weapons Offenses	481	567
Prostitution	291	164
Sex Offenses	235	193
Sale/Opium	175	120
Sale/Marijuana	498	226
Sale/Synthetic Narcotics	42	39
Sale/Other	155	148
Possess/Opium	389	405
Possess/Marijuana	2,521	2,416
Possess/Synthetic Narcotics	167	179
Possess/Other	1,016	1,613
Bookmaking (Horse and Sport)	0	6
Numbers and Lottery	0	C
All Other Gambling	0	C
Offense Against Family and Children	935	985
D.U.I.	6,273	5,511
Liquor Laws	7,928	7,173
Drunkenness	4,020	3,675
Disorderly Conduct	2,485	2,923
Vagrancy	10	12
All Other Offenses	20,060	21,911
Part 2 Crime Arrests	50,594	
Grand Totals	64,836	66,398

Juvenile: an individual 17 years of age or younger Adult: an individual 18 years of age or older

INCIDENT BASED REPORTING

Introduction – What is Incident Based Reporting?

The National Incident Based Reporting System (NIBRS) is an updated method of collecting crime data within the UCR program. It was designed to provide more comprehensive data for the management of crime in our society. In an incident based reporting (IBR) system, computer technology is used to collect more detailed information about the crimes that occur. The availability of detailed information about criminal activity, stored in a computer data base, makes the analysis of criminal activity a viable tool for law enforcement administrators and other public officials.

The Utah Incident Based Reporting System was implemented in 1991; 58 agencies submitted IBR data for this report. The data accepted by the Utah repository is also forwarded to the NIBRS repository where the FBI uses it to depict criminal activity nationwide.

The data from the IBR system is not directly comparable to the data from the summary based reports. Information about each incident and arrest is collected for 22 offense categories comprised of 46 Group A offenses. All offenses that occur in a criminal episode are reported, not just the most serious. Only arrest data is collected for 11 Group B crimes.

Converting to IBR takes a lot of planning, work, and patience. It also requires enough foresight to see the value of accurate, detailed crime data in understanding and managing this serious problem. BCI appreciates the following agencies which have made the commitment to participate in the NIBRS program:

Annay	Months Submitted
Agency	
Alpine/Highland PD BYU PD	9
	9
Cache-Rich Drug Task Force Carbon County Sheriff	9
Centerville PD	9
Clearfield PD	9
Clinton PD	9
Davis County Sheriff*	9
Duchesne County Sheriff	9
East Carbon PD	9
Farmington PD	9
Grantsville PD	9
Harrisville PD	5
Heber City PD	8
Helper PD	9
Kaysville PD	9
Layton PD	9
Logan PD	9
Midvale PD	9
Morgan County Sheriff*	9
Murray PD	9
Naples PD	9
North Salt Lake PD	
Ogden PD*	9
Payson PD	9
Pleasant Grove/Lindon PD	9
Price PD	9
Provo PD	9
Riverdale PD	9

	Months
Agency	Submitted
Roosevelt PD	9
Roy PD	9
Salt Lake City PD	9
SLCC PD	4
Salt Lake County Sheriff	9
Sandy PD	9
South Jordan PD	9
South Ogden PD	9
South Salt Lake PD	9
SUU PD	9
Spanish Fork PD	9
St. George PD	
Sunset PD	9
Syracuse PD	9
Tooele County Sheriff	9
Tooele PD	9
Tremonton PD	9
Uintah County Sheriff	9
University Of Utah PD	9
Utah CO Major Crimes Task Force	9
Vernal PD	9
Wasatch County Sheriff	9
Washington County Sheriff	9
Washington Terrace PD	9
Weber County Sheriff	
Wellington PD	3 9 9
West Jordan PD	9
West Valley PD	9
Woods Cross PD	9

^{*}These agencies are in the process of becoming IBR certified, which requires an error rate of 4% or less over a four month period.

INCIDENT BASED REPORTING January - September 2002 - Crimes Against Persons, Crimes Against Society

Since 58 of the 113 reporting agencies are currently participating in the IBR program, IBR statistics should not be considered an accurate depiction of criminal activity statewide.

	Assault			Sex						
A	Offenses	Hamisida I	/: .l !		Sex Offenses	D	O-mblin.	Pornog-	Pros-	Weapon
Agency	(AII)				(Nonforcible)			raphy	titution	Offenses
Alpine/Highland PD	13		0				0	0		
BYU PD	14		0		0		0	0		
Cache-Rich Drug Task Force	0		0		_		0	0		
Carbon County Sheriff	65	0	2		1	33	0	0		
Centerville PD	62	0	6		-		0	0		
Clearfield PD	208	0	0	36			0	0		21
Clinton PD	27	0	1	12	0	42	0	2	0	9
Davis County Sheriff	45	0	1	9	0	185	0	2	0	14
Duchesne County Sheriff	58	0	3	3	2	97	0	1	0	12
East Carbon PD	40	0	0	4	0	21	0	0	0	2
Farmington PD	63	0	2	19	0	85	0	1	0	12
Grantsville PD	57	1	0	10	1	39	0	0	0	5
Harrisville PD*	2	0	0	1	0	40	0	1	0	0
Heber City PD*	0	0	0	0	0	0	0	0	0	0
Helper PD	19		0		_		0	0		
Kaysville PD	62	0	0	18	_		0	0		
Layton PD	544	1	<u>0</u> 56		_		0	1	0	
	152	0	30				0	0	, and	
Logan PD	455	4	<u>3</u>				0	0		
Midvale PD		1								
Morgan County Sheriff	15	0	1	5			0	0		
Murray PD	536		2				0	0		
Naples PD	7	0	2	2			0	0		
North Salt Lake PD	54	0	1				0	0		
Ogden PD*	313	0	3				0	0		38
Payson PD	38	0	3	5	0		0	0		9
Pleasant Grove/Lindon PD	107	0	1	19	1	97	0	2	0	15
Price PD	104	0	6	9	1	123	0	0	2	8
Provo PD	608	0	29	84	7	565	0	3	2	79
Riverdale PD	62	0	2	11	0	45	0	1	0	6
Roosevelt PD	105	1	4	11	0	81	0	1	0	8
Roy PD	170	0	9	33	1	54	0	1	0	13
Salt Lake City PD	3,528	5	49	235	3	1,724	0	8	209	193
SLCC PD*	3	0	0	0	0	2	0	0	0	4
Salt Lake County Sheriff	1,911	5	32	263	6	907	1	7	1	126
Sandy PD	726	0	9	86	0	413	0	3	0	44
South Jordan PD	151	0	0		1		0	0	0	
South Ogden PD	96	0	4				0	1		12
South Salt Lake PD	336	1	4				0	1	1	29
SUU PD	1	0	. 0				0	0	0	
Spanish Fork PD	89	1	0		4		0	0		
St. George PD	287	1	8					0		
Sunset PD	48		0							
	40		0				0	0		
Syracuse PD										
Tooele County Sheriff	26		0		_			0		
Tooele PD	302		16				0	0		
Tremonton PD	42		0				0	2		
Uintah County Sheriff	69		11	10			0	2		
University Of Utah PD	37		1	-			0	2		
Utah County Major Crimes Task Force	2	0	0				0	1		
Vernal PD	105		5				0	1		
Wasatch County Sheriff	43	1	0	12	3	38	0	0	0	
Washington County Sheriff	114	0	1	46	0	221	0	0	0	32
Washington Terrace PD	119	0	4	9	0	57	0	0	0	
Weber County Sheriff*	124	0	4	23	4	132	1	3	1	16
Wellington PD*	8		0				0	0	0	
West Jordan PD	675		6				0	7		
West Valley PD	1,976		14				2			
Woods Cross PD	50		2	-				0		
TOTAL - IBR AGENCIES	14,920		313			10,420		61		

^{*}Less than nine months of data submitted

IBR OFFENSES CONTINUED ON NEXT PAGE

INCIDENT BASED REPORTING January - September 2002 - Crimes Against Property

Since 58 of the 113 reporting agencies are currently participating in the IBR program, IBR statistics should not be considered an accurate depiction of criminal activity statewide.

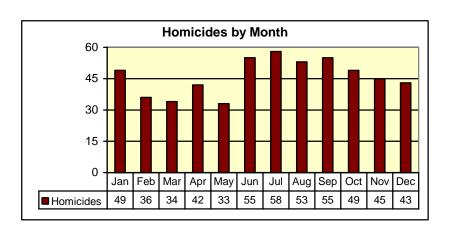
South Salt Lake PD 3 0 257 93 404 2 1 71 821 248 29 25 2,577		not be co	nsiae	ered an ac	curate d	depiction of	Crim	ıınaı	activity	statewid	е.			
BYU PD 3 0 7 0 16 0 1 4 250 5 0 2 315 Carbe-Rich Phot Task Force 0 0 0 0 0 0 0 0 0 0 0 0 0 0 0 0 0 0 0	Agency	Arson	Bribery	Burglary	Counterfeiting	Destruction of Property	Embezzlement	Extortion	Fraud	Larceny/ Theft	Motor Vehicle Theft	Robbery	Stolen Property	ALL IBR
Cache-Rich Drug Task Force	Alpine/Highland PD	0	0	44	4	72	0	0	3	162	8	0	3	366
Carbon County Sheriff 3 0 3 0 5 6 0 0 2 2 6 1 7 0 3 286 Clast Field PD 2 0 54 45 129 0 0 26 27 14 0 0 17 766 Clast field PD 6 1 122 41 365 2 0 0 37 596 42 3 115 148 Clast field PD 2 0 34 8 121 0 1 1 1 1 1 6 87 20 2 0 1 1 4 42 Davis County Sheriff 5 0 32 10 6 1 1 1 1 1 1 87 20 0 0 2 0 2 8 277 0 0 1 8 8 1 1 1 0 1 1 0 87 20 0 0 1 1 1 0 0 389 East Cannon PD 5 0 0 0 1 1 1 1 1 1 1 4 0 0 0 1 2 6 0 0 0 1 1 0 0 388 East Cannon PD 6 0 0 0 1 1 1 1 1 1 1 4 0 0 0 1 2 6 0 0 0 1 1 7 7 238 East Cannon PD 6 0 0 0 2 2 7 7 5 8 0 0 0 7 7 238 East Canno PD 6 0 0 0 7 7 4 1 1 0 0 0 7 7 238 East Cannon PD 6 0 0 0 7 7 4 1 1 0 0 1 5 0 0 0 2 2 8 2 8 9 1 0 0 0 1 1 0 0 1 2 8 8 8 8 8 8 8 8 8 8 8 8 8 8 8 8 8 8	BYU PD	3	0	7	0	16	0	1	4	250	5	0	2	315
Centerwise PD	Cache-Rich Drug Task Force	0	0	0	0	0	0	0	0	0	0	0	0	6
Charterle P	Carbon County Sheriff	3	0	30	3	62	0	0	2	61	7	0	3	285
Clanton PD	Centerville PD	2	0	54	45	129	0	0	26	279	14	0	17	766
Davis County Sheriff	Clearfield PD		1		41		2	0	37	595	42	3	15	1,686
Duchesne County Sheriff			_	34	8	121	0	1	11	160	11	0	1	442
East Carbon PD	Davis County Sheriff		_				1	-	10	87				
Farmington PD	•		_					_						
Caratswille PD													1	
Harriswille PD*			_											
Heber City PD'													1	
Helger PD								_						
Kayswille PD		0											1	
Layton PD 13 0 278 210 895 0 0 92 1,604 99 9 0 4,124 Logan PD 0 0 83 35 249 0 0 59 696 13 0 10 1,563 Morgan County Sheriff 0 0 21 3 4 4 0 0 1 1 65 7 0 3 186 Morgan County Sheriff 0 0 21 3 4 4 0 0 1 1 65 7 0 3 186 Morgan County Sheriff 0 0 121 3 4 4 0 0 1 1 65 7 0 3 186 Morgan County Sheriff 0 0 1 21 0 24 0 0 1 1 26 7 0 0 3 188 Naples PD 0 0 122 0 24 0 0 1 26 7 0 0 11 1 North Salt Lake PD 0 0 55 6 52 0 0 2 233 23 4 7 492 Ogden PD* 1 0 102 38 437 1 0 19 486 59 11 4 1,752 Payson PD 1 0 102 38 437 1 0 19 486 59 11 4 1,752 Payson PD 1 0 102 38 437 1 0 19 486 59 11 4 5 679 Payson PD 1 0 103 2,070 1 15 5 5 5 1 1385 Pice PD 7 0 59 15 122 0 0 3 318 13 2 11 80 Roverdale PD 1 1 0 20 44 101 1 0 31 286 22 4 8 649 Rosewell PD 1 1 0 20 48 101 1 0 3 31 286 22 4 8 649 Rosewell PD 1 0 14 7 69 0 1 2 120 17 0 1 443 Rosewell PD 3 0 98 47 333 0 0 4 5 581 9 800 1,439 382 253 24258 Salt Lake City PD 7 2 0 1,740 881 3,184 18 7 5 48 9,800 1,439 382 253 24258 Salt Lake County Sheriff 32 1 1,502 727 3,428 8 11 744 8,080 823 72 98 18,765 Sandy PD 1 3 0 401 174 637 8 8 0 163 1,956 172 20 5 7 4,882 South Jordan PD 1 3 0 401 174 637 8 0 16 13 1,956 172 20 5 7 4,882 South Jordan PD 1 3 0 401 174 637 8 0 16 1 2 0 2 2 4 3 0 0 0 1 3 1,956 172 20 5 7 4,882 South Jordan PD 1 3 0 401 174 637 8 0 16 1 2 1 7 1 8 1 8 1,755 8 1 1,755 8		1						-			-			
Logan PD 0													1	
Midrogan County Sheriff	-												1	
Morgan County Sheriff			_											
Murray PD									85		136		1	
Naples PD 0 0 12 0 24 0 0 1 1 26 7 0 0 110 North Salt Lake PD 0 0 50 6 50 6 52 0 0 2 233 23 4 7 492 Ogden PD* 1 0 102 38 437 1 0 19 486 59 11 4 1,752 Payson PD 0 0 46 29 122 0 0 19 297 21 1 5 6 679 Pleasant Grove/Lindon PD 9 0 96 38 300 0 45 581 55 2 15 1,385 Price PD 7 0 59 15 122 0 0 3 3 318 13 2 11 803 Provo PD 13 0 308 132 482 0 0 62 2,516 116 21 85 5,112 Riverdale PD 1 1 0 20 48 1011 1 0 31 286 22 4 8 649 Rossevelt PD 1 1 0 14 7 69 0 1 1 2 250 4 8 649 Salt Lake City PD 7 0 5 9 8 47 323 0 0 40 5 5 4 9 9 1 1 1 4 43 Roy PD Salt Lake City PD 7 0 0 5 9 1,740 881 3,184 18 7 548 9,000 1,439 362 253 24,258 SLCC PD* 0 0 0 5 0 12 0 0 2 5 6 0 0 0 6 8 2 5 1 1 1 8 1 1 1 1 1 1 1 1 1 1 1 1 1 1 1			_						100		240			
North Salt Lake PD Ogden PD* 1 0 0 0 50 6 52 0 0 2 233 23 4 7 492 Ogden PD* 1 1 0 102 38 437 1 0 19 486 59 11 4 1.752 Pleasant Grove/Lindon PD 0 0 46 29 122 0 0 19 297 21 1 5 679 Pleasant Grove/Lindon PD 9 0 96 38 30.02 0 0 45 581 55 2 15 1.385 Price PD 7 0 59 15 122 0 0 3 318 13 2 11 803 Provo PD 1 1 0 30 88 132 482 0 0 62 2.516 116 21 85 5.112 Riverdale PD 1 1 0 20 48 101 1 0 31 286 22 4 8 649 Roosevelt PD 1 1 0 14 7 69 0 1 2 120 17 0 1 443 Roy PD 3 0 98 47 323 0 0 40 520 40 5 3 1.380 Salt Lake City PD 7 0 1,740 881 3,184 18 7 548 9,800 1,439 362 253 24.258 Salt Lake County Sheriff 3 2 1 1,502 727 3,428 8 11 7,44 8,080 823 72 98 18.765 Sandy PD 1 3 0 401 177 637 8 0 163 1,555 172 20 57 4,882 South Ogden PD 1 1 0 150 18 334 0 2 2 2 4 1.88 South Ogden PD 1 3 0 401 177 637 8 0 163 1,555 172 20 57 4,882 South Ogden PD 1 3 0 401 177 10 10 464 20 4 10 10,268 South Sordan PD 1 0 1 0 150 18 334 0 2 250 0 2 24 3 6 1,429 South Ogden PD 2 0 127 102 250 0 0 0 13 37 1 26 25 25.577 SUU PD 3 0 127 102 250 0 0 0 13 3 7 8 1 1,497 Spanish Fork PD 3 0 16 18 304 0 2 17 18 21 24 20 2 5 2.577 SUU PD 3 0 127 102 250 0 0 0 13 3 7 1 0 2 20 3 5 1 1,497 Spanish Fork PD 3 0 16 18 30 0 0 0 13 3 7 0 82 1 1,497 Spanish Fork PD 3 0 0 0 0 2 11 0 0 2 5 48 2 1 1 1 7 1 0 1 1,000 77 1 0 2 20 5 7 4.882 Spanish Fork PD 3 0 0 0 0 2 11 0 0 3 3 25 0 0 2 2 4 3 6 1,429 Spanish Fork PD 3 0 0 0 0 2 11 0 0 3 3 25 0 0 2 2 4 5 2.577 SUU PD 4 0 0 0 0 0 2 11 0 0 0 3 3 25 0 0 2 2 4 5 2 2.577 SUU PD 5 0 0 0 0 0 0 2 11 0 0 0 3 3 25 0 0 2 2 4 5 2 2.577 SUU PD 5 0 0 0 0 0 0 0 0 0 0 0 0 0 0 0 0 0 0 0								_						
Ogden PD* 1 0 102 38 437 1 0 19 486 59 11 4 1,752 Payson PD 0 0 48 29 122 0 0 19 297 21 1 5 679 Pleasant Grove/Lindon PD 9 0 96 38 302 0 45 581 55 2 15 1,385 Price PD 13 0 308 132 482 0 62 2,516 116 21 803 Provo PD 13 0 308 132 482 0 62 2,516 116 21 885 5.112 10 2 48 649 Rosevett PD 1 0 14 7 699 0 1 2 120 17 0 1 44 8.64 Rosevett PD 3 0 98 47 323 0	•		_											
Payson PD Pleasant Grove/Lindon PD Pleasant Grove/Lindon PD Pice PD Price P			_				1	_					1	
Pleasant Grove/Lindon PD Pices PD Price PD Prov PD Pro														
Price PD 7 0 59 15 122 0 0 3 3 318 13 2 11 803 Provo PD 13 0 308 132 482 0 0 6 62 2,516 116 21 85 5,112 Riverdale PD 1 1 0 20 48 101 1 0 31 286 22 4 8 649 Roosevelt PD 1 1 0 14 7 69 0 1 2 120 17 0 1 443 Roy PD 3 0 98 47 323 0 0 40 520 40 5 3 1,360 Salt Lake City PD 7 2 0 1,740 881 3,184 18 7 548 9,800 1,439 362 253 24,258 SLCC PD* 0 0 5 0 12 0 0 2 56 0 0 0 84 Salt Lake City PD 13 0 401 174 637 8 1 1 744 8,060 823 72 98 18,766 Sandy PD 13 0 401 174 637 8 11 744 8,060 823 72 98 18,766 Sandy PD 13 0 401 174 637 8 10 163 1,956 172 20 57 4,882 South Jordan PD 1 0 150 18 384 0 0 29 502 24 3 6 1,429 South Sodra PD 3 0 0 2 2 11 0 0 1 464 20 4 10 1,023 South Salt Lake PD 3 0 0 0 2 2 11 0 0 0 2 2 65 0 0 0 0 3 6 1,429 South Sort PD 1 3 0 401 174 637 8 10 163 1,956 172 20 57 4,882 South Sort Roy PD 1 3 0 401 174 637 8 10 163 1,956 172 20 57 4,882 South Sort Roy PD 1 3 0 401 174 637 8 10 163 1,956 172 20 57 4,882 South Sort Roy PD 1 3 0 257 93 404 2 1 71 821 248 29 25 25.77 SUU PD 0 0 0 2 2 11 0 0 3 25 0 0 2 4 3 6 1,429 South Salt Lake PD 3 0 0 0 2 2 11 0 0 0 3 25 0 0 2 4 8 Spanish Fork PD 2 1 17 102 250 0 0 40 776 20 3 5 1,497 St. George PD 3 0 16 18 80 0 0 9 59 8 0 0 0 308 Syracuse PD 3 0 16 18 80 0 0 9 59 8 0 0 0 308 Syracuse PD 3 0 16 18 80 0 0 9 59 8 0 0 0 308 Syracuse PD 3 0 16 18 80 0 0 9 59 8 0 0 0 308 Syracuse PD 3 0 16 18 80 0 0 9 59 8 0 0 0 308 Syracuse PD 3 0 16 18 80 0 0 9 59 8 0 0 0 308 Syracuse PD 3 0 16 18 80 0 0 0 9 59 8 0 0 0 308 Syracuse PD 3 0 16 18 80 0 0 0 9 59 8 0 0 0 308 Syracuse PD 3 0 16 18 80 0 0 0 9 59 8 0 0 0 308 Syracuse PD 3 0 16 18 80 0 0 0 9 59 8 0 0 0 308 Syracuse PD 3 0 16 18 80 0 0 0 9 59 8 0 0 0 308 Syracuse PD 3 0 16 18 80 0 0 0 9 59 8 0 0 0 308 Syracuse PD 3 0 16 18 80 0 0 0 9 59 8 0 0 0 308 Syracuse PD 3 0 16 18 80 0 0 0 9 59 8 0 0 0 308 Syracuse PD 3 0 16 18 80 0 0 0 9 59 8 0 0 0 308 Syracuse PD 3 0 12 14 10 0 0 0 113 97 10 0 1 1 31 14 14 14 14 14 14 14 14 14 14 14 14 14	-							-					1	
Provo PD														
Riverdale PD			_					_						
Roosevelt PD 1 0 14 7 69 0 1 2 120 17 0 1 443 Roy PD 3 0 98 47 323 0 40 520 40 5 3 1,368 Salt Lake City PD 72 0 1,740 881 3,184 18 7 548 9,800 1,439 362 253 24,258 SLCC PD* 0 0 5 0 12 0 0 2 56 0 0 0 84 Salt Lake County Sheriff 32 1 1,502 727 3,428 8 11 744 8,060 823 72 98 18,765 Sandy DD 13 0 401 174 637 8 0 163 1,756 172 20 57 4,882 South Ogden PD 4 0 566 73 174 0 0								_						
Roy PD			_											
Salt Lake City PD 72 0 1,740 881 3,184 18 7 548 9,800 1,439 362 253 24,258 SLCC PD* 0 0 5 0 12 0 0 2 56 0 0 0 84 Salt Lake County Sheriff 32 1 1,502 727 3,428 8 11 744 8,060 823 72 98 18,765 Sandy PD 13 0 401 174 637 8 0 163 1,956 172 20 57 4,882 South Jordan PD 1 0 150 18 384 0 0 29 502 24 3 6 1,429 South Jordan PD 4 0 56 73 174 0 0 10 44 1 1 1,229 South Salt Lake PD 3 0 257 93 404 2													1	
SLCC PD* 0 0 5 0 12 0 0 2 56 0 0 0 84 Salt Lake County Sheriff 32 1 1,502 727 3,428 8 11 744 8,060 823 72 98 18,765 Sandy PD 13 0 401 174 637 8 0 163 1,956 172 20 57 4,882 South Ordan PD 1 0 150 18 384 0 0 29 502 24 3 6 1,429 South Ogden PD 4 0 56 73 174 0 0 10 464 20 4 10 1,023 South Salt Lake PD 3 0 257 93 404 2 1 71 821 248 29 25 2,577 SUP D 0 0 0 2 11 0 0<	-							_					1	
Salt Lake County Sheriff 32 1 1,502 727 3,428 8 11 744 8,060 823 72 98 18,765 Sandy PD 13 0 401 174 637 8 0 163 1,956 172 20 57 4,882 South Ordan PD 1 0 150 18 384 0 0 29 502 24 3 6 1,429 South Ogden PD 4 0 56 73 174 0 0 10 464 20 4 10 1,023 South Salt Lake PD 3 0 257 93 404 2 1 71 821 248 29 25 2,577 SUPD 0 0 0 2 11 0 0 3 25 0 0 2 48 Spraish Fork PD 3 0 176 52 493 7				,									1	
Sandy PD 13 0 401 174 637 8 0 163 1,956 172 20 57 4,882 South Jordan PD 1 0 150 18 384 0 0 29 502 24 3 6 1,429 South Ogden PD 4 0 56 73 174 0 0 10 464 20 4 10 1,023 South Salt Lake PD 3 0 257 93 404 2 1 71 821 248 29 25 2,577 SUU PD 0 0 0 2 11 0 3 25 0 0 2 48 Spanish Fork PD 2 0 127 102 250 0 0 40 776 20 3 5 1,497 St. George PD 3 0 166 18 80 0 9 59		32	1	1,502	727	3,428			744		823	72	98	18,765
South Ogden PD 4 0 56 73 174 0 0 10 464 20 4 10 1,023 South Salt Lake PD 3 0 257 93 404 2 1 71 821 248 29 25 2,577 SUU PD 0 0 0 2 11 0 0 3 25 0 0 2 48 Spanish Fork PD 2 0 127 102 250 0 40 776 20 3 5 1,497 St. George PD 3 0 176 52 493 7 0 82 1,060 77 1 0 2,805 Sunset PD 3 0 16 18 80 0 9 59 8 0 0 308 Syracuse PD 8 0 21 10 70 0 13 97 10 0	Sandy PD	13	0	401	174	637	8	0	163	1,956	172	20	57	
South Sait Lake PD 3 0 257 93 404 2 1 71 821 248 29 25 2,577 SUU PD 0 0 0 2 111 0 0 3 25 0 0 2 48 Spanish Fork PD 2 0 127 102 250 0 0 40 776 20 3 5 1,497 St. George PD 3 0 176 52 493 7 0 82 1,060 77 1 0 2,805 Sunset PD 3 0 16 18 80 0 9 59 8 0 0 308 Syracuse PD 8 0 21 10 70 0 0 13 97 10 0 1 331 332 58 8 11 1,443 1 70 0 13 332 58	South Jordan PD	1	0	150	18	384	0	0	29	502	24	3	6	1,429
SUU PD 0 0 0 2 11 0 0 3 25 0 0 2 48 Spanish Fork PD 2 0 127 102 250 0 0 40 776 20 3 5 1,497 St. George PD 3 0 176 52 493 7 0 82 1,060 77 1 0 2,805 Sunset PD 3 0 16 18 80 0 9 59 8 0 0 308 Syracuse PD 8 0 21 10 70 0 0 13 97 10 0 1 331 331 332 5 8 0 0 287 7 10 0 1 433 11 1,443 1 1,443 1 1,443 1 1,443 1 1 0 2 2 0 287	South Ogden PD	4	0	56	73	174	0	0	10	464	20	4	10	1,023
Spanish Fork PD 2 0 127 102 250 0 40 776 20 3 5 1,497 St. George PD 3 0 176 52 493 7 0 82 1,060 77 1 0 2,805 Sunset PD 3 0 16 18 80 0 0 9 59 8 0 0 308 Syracuse PD 8 0 21 10 70 0 0 13 97 10 0 1 331 Tooele County Sheriff 6 0 42 1 66 0 0 123 5 0 0 287 Tooele PD 2 0 121 36 367 0 31 332 58 11 1,443 Tremonton PD 0 0 23 5 51 0 0 4 1111 7 0 0	South Salt Lake PD	3	0	257	93	404	2	1	71	821	248	29	25	2,577
St. George PD 3 0 176 52 493 7 0 82 1,060 77 1 0 2,805 Sunset PD 3 0 16 18 80 0 0 9 59 8 0 0 308 Syracuse PD 8 0 21 10 70 0 0 13 97 10 0 1 331 Tooele County Sheriff 6 0 42 1 66 0 0 0 123 5 0 0 287 Tooele PD 2 0 121 36 367 0 0 113 332 58 8 11 1,443 Tremonton PD 0 0 23 5 51 0 0 4 111 7 0 0 260 Unitath County Sheriff 6 0 55 6 109 0 1 6	SUU PD	0	0	0	2	11	0	0	3	25	0	0	2	48
Sunset PD 3 0 16 18 80 0 9 59 8 0 0 308 Syracuse PD 8 0 21 10 70 0 0 13 97 10 0 1 331 Tooele County Sheriff 6 0 42 1 66 0 0 0 123 5 0 0 287 Tooele PD 2 0 121 36 367 0 0 31 332 58 8 11 1,443 Tremonton PD 0 0 23 5 51 0 0 4 111 7 0 0 260 Uintah County Sheriff 6 0 55 6 109 0 1 6 148 12 0 4 706 Utah County Sheriff 0 0 16 3 94 0 8 431 17	-						0					3		
Syracuse PD 8 0 21 10 70 0 13 97 10 0 1 331 Tooele County Sheriff 6 0 42 1 66 0 0 123 5 0 0 287 Tooele PD 2 0 121 36 367 0 31 332 58 8 11 1,443 Tremonton PD 0 0 23 5 51 0 4 111 7 0 0 260 Uintah County Sheriff 6 0 55 6 109 0 1 6 148 12 0 4 706 University Of Utah PD 0 0 16 3 94 0 0 8 431 17 0 3 654 Utah County Major Crimes Task Force 0 0 1 3 7 0 0 2 6 2 0							7					1		
Tooele County Sheriff 6 0 42 1 66 0 0 123 5 0 0 287 Tooele PD 2 0 121 36 367 0 0 31 332 58 8 11 1,443 Tremonton PD 0 0 23 5 51 0 0 4 111 7 0 0 260 Uintah County Sheriff 6 0 55 6 109 0 1 6 148 12 0 4 706 University Of Utah PD 0 0 16 3 94 0 0 8 431 17 0 3 654 Utah County Major Crimes Task Force 0 0 1 3 7 0 0 2 6 2 0 12 593 Vernal PD 2 0 30 26 163 0 0 87								_						
Tooele PD 2 0 121 36 367 0 0 31 332 58 8 11 1,443 Tremonton PD 0 0 23 5 51 0 0 4 111 7 0 0 260 Unitah County Sheriff 6 0 55 6 109 0 1 6 148 12 0 4 706 University Of Utah PD 0 0 16 3 94 0 0 8 431 17 0 3 654 Utah County Major Crimes Task Force 0 0 1 3 7 0 0 2 6 2 0 12 593 Vernal PD 2 0 30 26 163 0 0 3 309 10 2 7 800 Wasatch County Sheriff 1 0 30 0 42 0 0													1	
Tremonton PD 0 0 23 5 51 0 0 4 111 7 0 0 260 Uintah County Sheriff 6 0 55 6 109 0 1 6 148 12 0 4 706 University Of Utah PD 0 0 16 3 94 0 0 8 431 17 0 3 654 Utah County Major Crimes Task Force 0 0 1 3 7 0 0 2 6 2 0 12 593 Vernal PD 2 0 30 26 163 0 0 3 309 10 2 7 800 Wasatch County Sheriff 1 0 30 0 42 0 0 87 5 0 1 264 Washington County Sheriff 0 0 58 9 151 1 0 1	1						_						1	
Uintah County Sheriff 6 0 55 6 109 0 1 6 148 12 0 4 706 University Of Utah PD 0 0 16 3 94 0 0 8 431 17 0 3 654 Utah County Major Crimes Task Force 0 0 1 3 7 0 0 2 6 2 0 12 593 Vernal PD 2 0 30 26 163 0 0 3 309 10 2 7 800 Wasatch County Sheriff 1 0 30 0 42 0 0 87 5 0 1 264 Washington County Sheriff 0 0 58 9 151 1 0 12 246 29 1 2 923 Washington Terrace PD 1 0 33 3 124 0 0														
University Of Utah PD 0 0 16 3 94 0 0 8 431 17 0 3 654 Utah County Major Crimes Task Force 0 0 1 3 7 0 0 2 6 2 0 12 593 Vernal PD 2 0 30 26 163 0 0 3 309 10 2 7 800 Wasatch County Sheriff 1 0 30 0 42 0 0 87 5 0 1 264 Washington County Sheriff 0 0 58 9 151 1 0 12 246 29 1 2 923 Washington Terrace PD 1 0 33 3 124 0 0 5 182 10 0 4 556 Weber County Sheriff* 1 0 119 11 260 3 0														
Utah County Major Crimes Task Force 0 0 1 3 7 0 0 2 6 2 0 12 593 Vernal PD 2 0 30 26 163 0 0 3 309 10 2 7 800 Wasatch County Sheriff 1 0 30 0 42 0 0 0 87 5 0 1 264 Washington County Sheriff 0 0 58 9 151 1 0 12 246 29 1 2 923 Washington Terrace PD 1 0 33 3 124 0 0 5 182 10 0 4 556 Weber County Sheriff* 1 0 119 11 260 3 0 16 396 38 1 1 1,154 Wellington PD* 0 0 2 0 3 0														
Vernal PD 2 0 30 26 163 0 0 3 309 10 2 7 800 Wasatch County Sheriff 1 0 30 0 42 0 0 0 87 5 0 1 264 Washington County Sheriff 0 0 58 9 151 1 0 12 246 29 1 2 923 Washington Terrace PD 1 0 33 3 124 0 0 5 182 10 0 4 556 Weber County Sheriff* 1 0 119 11 260 3 0 16 396 38 1 1 1,154 Wellington PD* 0 0 2 0 3 0 0 11 1 0 0 32 West Jordan PD 9 0 332 234 1,124 0 188 1,996						94								
Wasatch County Sheriff 1 0 30 0 42 0 0 0 87 5 0 1 264 Washington County Sheriff 0 0 58 9 151 1 0 12 246 29 1 2 923 Washington Terrace PD 1 0 33 3 124 0 0 5 182 10 0 4 556 Weber County Sheriff* 1 0 119 11 260 3 0 16 396 38 1 1 1,154 Wellington PD* 0 0 2 0 3 0 0 11 1 0 0 32 West Jordan PD 9 0 332 234 1,124 0 188 1,996 195 19 33 5,431 West Valley PD 26 0 672 415 1,407 4 5 313 <td></td> <td></td> <td></td> <td></td> <td></td> <td>100</td> <td></td> <td></td> <td></td> <td></td> <td></td> <td></td> <td></td> <td></td>						100								
Washington County Sheriff 0 0 58 9 151 1 0 12 246 29 1 2 923 Washington Terrace PD 1 0 33 3 124 0 0 5 182 10 0 4 556 Weber County Sheriff* 1 0 119 11 260 3 0 16 396 38 1 1 1,154 Wellington PD* 0 0 2 0 3 0 0 11 1 0 0 32 West Jordan PD 9 0 332 234 1,124 0 0 188 1,996 195 19 33 5,431 West Valley PD 26 0 672 415 1,407 4 5 313 3,761 541 78 126 10,782 Woods Cross PD 1 0 24 15 50 5 0								-						
Washington Terrace PD 1 0 33 3 124 0 0 5 182 10 0 4 556 Weber County Sheriff* 1 0 119 11 260 3 0 16 396 38 1 1 1,154 Wellington PD* 0 0 2 0 3 0 0 11 1 0 0 32 West Jordan PD 9 0 332 234 1,124 0 0 188 1,996 195 19 33 5,431 West Valley PD 26 0 672 415 1,407 4 5 313 3,761 541 78 126 10,782 Woods Cross PD 1 0 24 15 50 5 0 20 149 20 4 12 480	•		_					_					1	
Weber County Sheriff* 1 0 119 11 260 3 0 16 396 38 1 1 1,154 Wellington PD* 0 0 2 0 3 0 0 0 11 1 0 0 32 West Jordan PD 9 0 332 234 1,124 0 0 188 1,996 195 19 33 5,431 West Valley PD 26 0 672 415 1,407 4 5 313 3,761 541 78 126 10,782 Woods Cross PD 1 0 24 15 50 5 0 20 149 20 4 12 480	-												1	
Wellington PD* 0 0 2 0 3 0 0 0 11 1 0 0 32 West Jordan PD 9 0 332 234 1,124 0 0 188 1,996 195 19 33 5,431 West Valley PD 26 0 672 415 1,407 4 5 313 3,761 541 78 126 10,782 Woods Cross PD 1 0 24 15 50 5 0 20 149 20 4 12 480			_				2	_					4	
West Jordan PD 9 0 332 234 1,124 0 0 188 1,996 195 19 33 5,431 West Valley PD 26 0 672 415 1,407 4 5 313 3,761 541 78 126 10,782 Woods Cross PD 1 0 24 15 50 5 0 20 149 20 4 12 480							ى ر	-						
West Valley PD 26 0 672 415 1,407 4 5 313 3,761 541 78 126 10,782 Woods Cross PD 1 0 24 15 50 5 0 20 149 20 4 12 480								_						
Woods Cross PD 1 0 24 15 50 5 0 20 149 20 4 12 480								-						
	•						5	-					1	

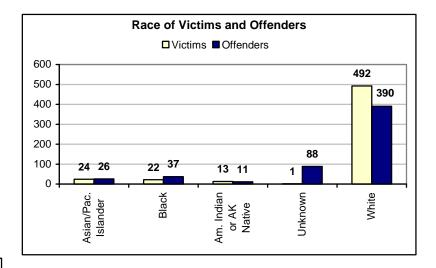
^{*}Less than nine months of data submitted

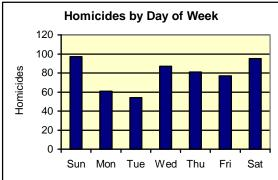
HOMICIDE IN UTAH

An analysis of the past 10 years (1992 to 2001)

County	Homicides
Beaver County	1
Box Elder County	3
Cache County	6
Carbon County	6
Daggett County	3
Davis County	23 3 2 0
Duchesne County	3
Emery County	2
Garfield County	0
Grand County	4
Iron County	6
Juab County	0
Kane County	3 4
Millard County	
Morgan County	1
Piute County	0
Rich County	0
Salt Lake County	351
San Juan County	1
Sanpete County	5 2
Sevier County	2
Summit County	5 13
Tooele County	
Uintah County	4
Utah County	26
Wasatch County	4
Washington County	8
Wayne County	0
Weber County	68
Grand Total	552







The **most homicides** to occur in one month is 10. July 2001 and September 2001 both recorded 10 homicides.

November 1996 had no homicides, the lowest amount in the 10 year period.

	Aç				
Circumstances	Adult Female	Adult Male	Juvenile Female	Juvenile Male	Total
Domestic Violence	75	24	8	3	110
Argument	9	93	1	6	109
Unknown	23	65	6	6	100
Other	13	29	5	3	50
Child Abuse	0	0	19	25	44
Drug Related	4	34	0	1	39
Gang Related	0	21	1	10	32
Robbery	4	22	0	1	27
Murder-Suicide	19	2	2	2	25
All Other Circumstances	2	12	0	2	16
Grand Total	149	302	42	59	552

Adult females are more likely to be killed in domestic violence circumstances, adult males in arguments. Juvenile males and females are most likely killed in incidents of child abuse.

(Juvenile – individuals 17 years of age and younger.)

In accordance with state and federal guidelines, this data does not include homicides that occurred on tribal reservations, national parks, or military bases.

HOMICIDE IN UTAH

An analysis of the past 10 years (1992 to 2001)

CIRCUMSTANCES	1992	1993	1994	1995	1996	1997	1998	1999	2000	2001	Average
Domestic Violence	13	11	11	14	9	6	16	6	8	16	11.0
Argument	10	18	6	8	6	8	13	14	11	15	10.9
Unknown	13	10	11	11	10	11	9	5	11	9	10.0
Other	4	5	6	5	9	6	7	3	1	4	5.0
Child Abuse	4	7	2	4	6	4	4	2	7	4	4.4
Drug Related	2	0	4	11	8	4	1	4	0	5	3.9
Gang Related	0	4	9	3	4	7	3	1	0	1	3.2
Robbery	2	1	1	3	2	5	4	1	1	7	2.7
Murder-Suicide	2	2	1	1	3	3	2	4	2	5	2.5
All Other Circumstances	1	1	2	0	1	3	0	3	2	3	1.6
Grand Total	51	59	53	60	58	57	59	43	43	69	55.2

WEAPON USED	1992	1993	1994	1995	1996	1997	1998	1999	2000	2001	Total
HANDGUN	17	15	25	27	26	32	29	18	14	28	231
KNIFE	7	13	8	5	8	7	6	6	10	10	80
PERSONAL	7	16	1	6	10	5	2	6	9	11	73
GUN	2	3	2	9	5	1	1	2	2	5	32
BLUNT INSTRUMENT	4	3	2	1	2	4	3	0	1	6	26
RIFLE	3	4	5	3	0	0	1	4	0	3	23
SHOTGUN	0	1	3	2	2	2	4	0	3	2	19
OTHER	2	1	4	1	1	1	4	3	1	0	18
UNKNOWN	1	0	2	2	0	3	3	0	1	1	13
STRANGLED	3	0	0	1	0	1	2	2	0	0	9
SUFFOCATED	1	2	1	1	0	0	2	0	1	1	9
VEHICLE	1	1	0	1	2	0	1	1	0	0	7
CUTTING INSTRUMENT	1	0	0	1	0	0	1	0	0	2	5
DRUGS	0	0	0	0	2	1	0	1	1	0	5
EXPLOSIVE	2	0	0	0	0	0	0	0	0	0	2
Grand Total	51	59	53	60	58	57	59	43	43	69	552

RELATIONSHIP – Victim was	Victim Age and Sex									
a(n) of the Offender	Adult Female	Adult Male	Juvenile Female	Juvenile Male	Grand Total					
ACQUAINTANCE	23	113	14	16	166					
UNKNOWN	20	87	5	8	120					
STRANGER	12	61	1	5	79					
WIFE	47	0	0	0	47					
GIRLFRIEND	19	0	5	0	24					
SON	0	1	0	20	21					
DAUGHTER	2	0	14	0	16					
FRIEND	1	11	0	4	16					
HUSBAND	0	9	0	0	9					
EX-WIFE	8	0	0	0	8					
EX-GIRLFRIEND	6	0	0	0	6					
FATHER	0	6	0	0	6					
MOTHER	6	0	0	0	6					
BOYFRIEND	0	3	0	0	3					
BROTHER	0	3	0	0	3					
MOTHER IN LAW	3	0	0	0	3					
STEPSON	0	0	0	3	3					
ALL OTHER RELATIONSHIPS	2	8	3	3	16					
Grand Total	149	302	42	59	552					