
Bureau of Criminal Identification Crime Department of Public Safety

An annual report of crime statistics in Utah






TABLE OF CONTENTS

Acknowledgements	1
2002 Summary Analysis	
Crime Factors	3
Crime Clock	4
Crime Cycle	5
Officers Assaulted	
Law Enforcement Employees Per Agency	8-11
Local Agency Overview (Crimes per Agency)	
Estimated Crime Rates per Agency	
Arrest Data by Agency	
Arrest Data by Offense	
Index Crimes	
Homicide	24-27
Rape	
Robbery	
Aggravated Assault	
Burglary	
Larceny/Theft	
Motor Vehicle Theft	
Hate Crimes	
Property Stolen and Recovered	
Troporty Gloich and Necovered	71
Ten Year Trends	
Index Crimes (Total of all Crimes)	43
Homicide	
Rape	
Robbery	
Aggravated Assault	
Burglary	
Larceny/Theft	
Motor Vehicle Theft	
Wotor verticle Their	40
Incident Based Reporting (IBR)	
IBR Introduction	18
Agencies Submitting IBR Data	
IBR Offenses by Agency	
Domestic Violence Analysis	
Group B Arrest Data	
Clearance Rates	55
Additional Statistics	
	E7 F0
Gang ActivitySalt Lake Area Gang Project	57-58
Sail Lake Alea Gally Ploject	59
Glossarv	60.67
Giussai v	

ACKNOWLEDGEMENTS

The Department of Public Safety would like to acknowledge and recognize the following law enforcement agencies for their dedication to the UCR/IBR programs. Without their efforts to provide BCI with their crime data, this report would not be possible.

BEAVER COUNTY AGENCIES

Beaver County Sheriff's Office

BOX ELDER COUNTY AGENCIES

Box Elder County Sheriff's Office Brigham City PD Perry PD Tremonton PD Willard PD

CACHE COUNTY AGENCIES

Cache County Sheriff's Office Cache-Rich Drug Task Force* Logan PD North Park PD Smithfield PD Utah State University PD

CARBON COUNTY AGENCIES

Carbon County Sheriff's Office College of Eastern Utah PD East Carbon PD Helper PD Price PD Wellington PD

DAGGETT COUNTY AGENCIES

Daggett County Sheriff's Office

DAVIS COUNTY AGENCIES

Davis County Sheriff's Office
Bountiful PD
Centerville PD
Clearfield PD
Clinton PD
Farmington PD
Kaysville PD
Layton PD
North Salt Lake PD
Sunset PD
Syracuse PD
West Bountiful PD
Woods Cross PD

DUCHESNE COUNTY AGENCIES

Duchesne County Sheriff's Office Roosevelt PD

EMERY COUNTY AGENCIES

Emery County Sheriff's Office

GARFIELD COUNTY AGENCIES

None Submitted

GRAND COUNTY AGENCIES

Grand County Sheriff's Office Moab PD

IRON COUNTY AGENCIES

Iron County Sheriff's Office Brian Head Marshal Cedar City PD Southern Utah University PD

JUAB COUNTY AGENCIES

Juab County Sheriff's Office Nephi PD

KANE COUNTY AGENCIES

Big Water Marshal Kanab PD

MILLARD COUNTY AGENCIES

Millard County Sheriff's Office

MORGAN COUNTY AGENCIES

Morgan County Sheriff's Office

PIUTE COUNTY AGENCIES

Piute County Sheriff's Office

RICH COUNTY AGENCIES

Rich County Sheriff's Office Cache-Rich Drug Task Force*

SALT LAKE COUNTY AGENCIES

Salt Lake County Sheriff's Office Granite School District PD Midvale PD Murray PD Salt Lake Area Gang Project Salt Lake City PD Salt Lake Community College PD Sandy PD South Jordan PD South Salt Lake PD University of Utah PD West Jordan PD West Valley PD

SAN JUAN COUNTY AGENCIES

San Juan County Sheriff's Office Blanding PD Monticello PD

SANPETE COUNTY AGENCIES

Sanpete County Sheriff's Office Ephraim PD Gunnison PD Mt. Pleasant PD

SEVIER COUNTY AGENCIES

Sevier County Sheriff's Office Richfield PD Salina PD

SUMMIT COUNTY AGENCIES

Summit County Sheriff's Office Park City PD

TOOELE COUNTY AGENCIES

Tooele County Sheriff's Office Grantsville PD Stockton/Rush Valley PD Tooele PD Wendover PD

UINTAH COUNTY AGENCIES

Uintah County Sheriff's Office Naples PD Vernal PD

UTAH COUNTY AGENCIESUtah County Sheriff's Office

Alpine/Highland PD
American Fork PD
Brigham Young University PD
Lehi PD
Mapleton PD
Orem DPS
Payson PD
Pleasant Grove/Lindon PD
Provo PD
Salem/Woodland Hills PD
Santaquin/Genola PD
Spanish Fork PD
Springville PD
Utah County Major Crimes Task Force
Utah Valley State College PD

WASATCH COUNTY AGENCIES

Wasatch County Sheriff's Office Heber City PD

WASHINGTON COUNTY AGENCIES

Washington County Sheriff's Office Hildale PD Hurricane PD Leeds PD St. George PD

WAYNE COUNTY AGENCIES

Wayne County Sheriff's Office

WEBER COUNTY AGENCIES Weber County Sheriff's Office

Harrisville PD

North Ogden PD Ogden PD Pleasant View PD Riverdale PD Roy PD South Ogden PD Washington Terrace PD Weber State University PD

UTAH STATE AGENCIES

Fire Marshal Highway Patrol Parks and Recreation Wildlife Resources

^{*} Cache-Rich Drug Task Force - serves both Cache and Rich Counties

2002 SUMMARY ANALYSIS

The population figures used in this book are estimates based on data received from the Governor's Office of Planning and Budget. In the *Crime in Utah* editions prior to 1993, BCI used population estimates provided by the FBI. As a result, crime rates published in this report will not be identical to the Utah crime rates used in the FBI publications. BCI uses the Planning and Budget Office figures because they are comparable to the FBI estimates and are available earlier in the year, allowing a more timely publication of this report.

- In 2002, a total of 96,782 index crimes were committed which indicates a 0.88% increase in the overall crime rate from 2001.
- The violent crime rate decreased 0.78% from the previous year, with decreases in the homicide rate (33.13%), and the robbery rate (9.74%). The rape rate increased 2.67%, and the aggravated assault rate increased 2.42%.
- Firearms were used in 51.06% of the homicides reported.
- 42.55% of the homicides reported were domestic homicides, 46.81% were not domestic, and in 10.64% the victim/offender relationship was unknown.
- The property crime rate increased 0.98%.
- The burglary rate increased 5.04%.
- The larceny rate decreased 0.33%.
- The value of property stolen amounted to \$87,834,552. Of that amount, \$24,520,653 was recovered, indicating a 27.9% recovery rate.
- Residential burglaries accounted for 58.7% of all burglaries. Of all residential burglaries, 51.9% were known to be committed during daytime hours (6:00 am to 6:00 pm).
- Reported hate crimes decreased from 70 in 2001 to 55 in 2002, a 21.4% decrease.

The following agencies did not participate in 2002. Their combined populations represent 0.78% of the state's population.

Alta Marshal
Dixie College Police Department
Fairview Police Department
Fountain Green Police Department
Garfield County Sheriff's Office
Garland Police Department
Jordan School District Police Department

Kamas Police Department Kane County Sheriff's Office Mantua Police Department Minersville Police Department Moroni Police Department Parowan Police Department

CRIME FACTORS

In order to produce a meaningful statistical profile of crime within the State of Utah, each law enforcement agency is asked to participate in the Uniform Crime Reporting program (UCR), reporting data on crimes that became known to law enforcement within their jurisdiction. Utah uses the same offense classifications used in the national UCR program so that the resulting crime statistics are comparable to those compiled across the nation.

In the UCR program, crimes are divided into two categories: Part I Crimes (or "Index Crimes"), which include homicide and nonnegligent manslaughter, forcible rape, robbery, aggravated assault, burglary, larceny, motor vehicle theft, and arson; and Part II crimes, which include all other non-traffic offenses. If more than one Part I offense is committed in the same criminal episode, only the most serious offense is reported. Only arrest data is collected on the Part II crimes.

Crime rates in this publication are based on the stable population of the municipality. Although transient populations definitely impact the volume and nature of crime, it is impractical to base crime rate calculations on these fluctuating populations. Therefore, a municipality with high transient populations may have a higher crime rate than another municipality of similar size.

Characteristics of the community influence criminal activity and should be considered when attempting to interpret crime statistics presented herein. Thirteen Utah law enforcement agencies did not report crime statistics to the state; these agencies are listed on Page 2.

Below are some factors which will affect the type and volume of crime that occurs and is subsequently reported in a given location.

- Density and size of the population of the community and of the surrounding area.
- Relative stability of the population, including seasonal, commuter, and other transient populations.
- Composition of the population, particularly with reference to age, sex, and socioeconomic status.
- Economic status, including job availability and mores of the population.
- Climate, including seasonal weather conditions.
- Cultural conditions such as educational levels, recreational opportunities, and religious characteristics.
- Effective strength of law enforcement, including cooperation of neighboring agencies, reservations and federal law enforcement agencies.
- Administrative and investigative emphasis and efficiency of the local law enforcement agency, including the degree of adherence to crime reporting standards.
- Policies of other components of the criminal justice system (i.e., prosecutorial, judicial, correctional, and probational).
- Attitudes of the public toward law enforcement and their crime reporting practices.

This report reflects crime in Utah as far as it is completely and accurately reported by local law enforcement agencies to the Utah Bureau of Criminal Identification.

CRIME CLOCK

On the average, one INDEX CRIME is reported every 5.4 minutes in the State of Utah.

One **homicide** every 7.8 days

One **rape** every 9.6 hours

One **robbery** every 8.0 hours

One aggravated assault every 2.7 hours

One **burglary** every 38.0 minutes

One **larceny** every 7.4 minutes

One motor vehicle theft every 1.3 hours

One **arson** every 1.13 days

The Crime Clock should be viewed with care. Being an aggregate representation of UCR data, it is designed to convey the annual reported crime experience by showing the relative frequency in occurrence of the Index Offenses. This mode of display should not be taken to imply a regularity in the commission of the Part I Offenses; rather, it represents the annual ratio of crime to fixed time intervals.

CRIME CYCLE

Average number of index crimes reported in a 24 hour period in Utah

Homicides Rapes 0.13 2.5 **Total Index Crimes** Agg. Assaults Robberies 265.16 3.0 8.8 **Burglaries** Larcenies 37.8 193.6 **Motor Vehicle Thefts Arsons** 18.3 0.9

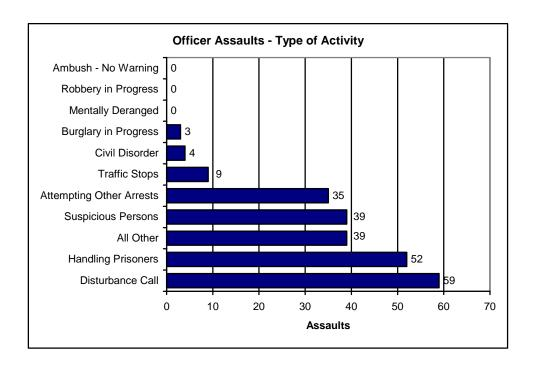
The Crime Cycle should be viewed with care. Being an aggregate representation of UCR data, it is designed to convey the annual reported crime experience by showing the relative frequency in occurrence of the Index Offenses. This mode of display should not be taken to imply a regularity in the commission of the Part I Offenses; rather, it represents the annual ratio of crime to fixed time intervals.

OFFICERS ASSAULTED

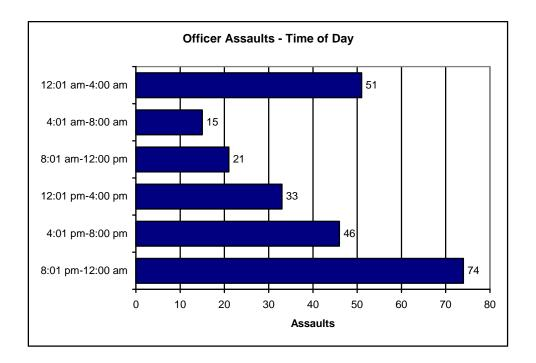
Type of Assignment	
Assignment	Assaults
Two Officer Vehicle	0
One Officer Vehicle – Alone	77
One Officer Vehicle - Assisted	115
Special Assignment – Alone	4
Special Assignment - Assisted	10
Other – Alone	12
Other – Assisted	22
Total	240

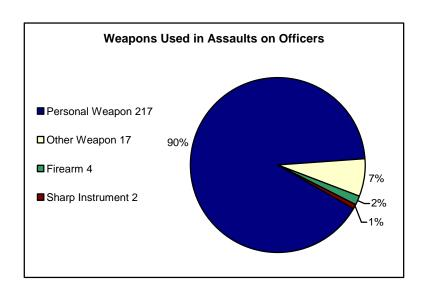
Percentage of Assaults with Injury											
Type	Number	Percent of Total									
With Injury	51	21.2%									
Without Injury	189	78.8%									
Total	240										

Assaults on Officers Cleared – 2002								
Offenses	240							
Cleared	207							
Clearance Rate	86.2%							
NOTE: An offense cleared in 2002 may								
have occurred in a p	revious year.							



OFFICERS ASSAULTED (con't)





"Personal Weapons" include hands, fists, feet, teeth, etc.

LAW ENFORCEMENT EMPLOYEES PER AGENCY

	2222	FULL-TIME	FULL-TIME LAW	FULL-TIME	FULL-TIME	TOTAL FULL-
Agency	2002 Population	PER 1,000	ENFORCEMENT OFFICERS	CORRECTIONAL OFFICERS	CIVILIAN EMPLOYEES	TIME EMPLOYEES
Beaver CO SO	5,430	7.37	11	2	27	40
Minersville PD	855	1.17	1	0	0	1
TOTAL BEAVER COUNTY	6.285	6.52	12	2	27	41
	-,					
Box Elder CO SO	13,319	5.41	28	34	10	72
Brigham City PD	17,846	1.63	24	0	5	29
Garland PD	1,992	2.01	4	0	0	4
Mantua PD	810	1.23	1	0	0	1
Perry PD	2,443	1.64	4	0	0	4
Tremonton PD	5,731	1.92	9	0	2	11
Willard PD	1,671	1.20	2	0	0	2
TOTAL BOX ELDER COUNTY	43,812	2.81	72	34	17	123
Cache CO SO	33,782	2.81	49	28	18	95
Logan PD	44,570	1.95	58	0	29	87
North Park PD	9,524	0.94	8	0	1	9
Smithfield PD	7,584	1.05	7	0	1	8
USU PD	0		12	0	6	18
TOTAL CACHE COUNTY	95,460	2.27	134	28	55	217
Carbon CO SO	6,744	5.78	17	0	22	39
CEU PD	0		2	0	0	2
East Carbon PD	1,355	2.95	4	0	0	4
Helper PD	1,969	3.05	5	0	1	6
Price PD	8,170	2.20	16	0	2	18
Wellington PD	1,620	2.47	4	0	0	4
TOTAL CARBON COUNTY	19,858	3.68	48	0	25	73
DAGGETT CO SO	916	28.38	6	5	15	26
Davis CO SO	20,304	11.67	94	90	53	237
Bountiful PD	43,249	1.02	33	0	11	44
Centerville PD	15,273	1.24	16	0	3	19
Clearfield PD	27,199	1.47	28	0	12	40
Clinton PD	13,178	0.91	11	0	1	12
Farmington PD	12,651	1.11	11	0	3	14
Kaysville PD	21,311	0.94	18	0	2	20
Layton PD	61,232	1.34	61	0	21	82
North Salt Lake PD	9,161	1.31	10	0	2	12
Sunset PD	5,449	1.65	8	0	1	9
Syracuse PD	9,841	1.32	11	0	2	13
West Bountiful PD	4,696	1.28	5	0	1	
Woods Cross PD	6,722	1.79	10	0	2	12
TOTAL DAVIS COUNTY	250,265	2.08	316	90	114	520
Duchesne CO SO	10,412	3.75	15	1	23	39
Roosevelt PD	4,444	2.48	10	0	1	11
TOTAL DUCHESNE COUNTY	14,856	3.37	25	1	24	50
EMERY CO SO	10,540	3.42	24	8	4	36
	4,599	5.65	7	18	1	26

LAW ENFORCEMENT EMPLOYEES PER AGENCY (con't)

Agency	2002 Population	FULL-TIME EMPLOYEES PER 1,000	FULL-TIME LAW ENFORCEMENT OFFICERS	FULL-TIME CORRECTIONAL OFFICERS	FULL-TIME CIVILIAN EMPLOYEES	TOTAL FULL- TIME EMPLOYEES
Grand CO SO	3,699	7.57	15	5		28
Moab PD	4,769	2.94	12	0		14
TOTAL GRAND COUNTY	8,468	4.96	27	5	10	42
Iron CO SO	11,110	5.31	23	25	11	59
Brian Head Marshal	124	40.32	5	0	0	5
Cedar City PD	21,577	1.58	29	0	5	34
Parowan PD	2,697	1.48	2	0	2	4
SUU PD	0		5	0	1	6
TOTAL IRON COUNTY	35,507	3.04	64	25	19	108
Juab CO SO	3,677	4.90	7	8	3	18
Nephi PD	4,966	2.22	9	0	2	11
TOTAL JUAB COUNTY	8,643	3.36	16	8	5	29
Kane CO SO	2,034	10.32	8	6	7	21
Big Water Marshal	412		No informati			
Kanab PD	3,512	2.28	6	0	2	8
TOTAL KANE COUNTY	5,958	4.87	14	6		29
MILLARD CO SO	12,335	3.89	24	6	18	48
MORGAN CO SO	7,416	1.62	11	0	1	12
PIUTE CO SO	1,409	2.13	3	0	0	3
RICH CO SO	2,050	4.39	3	0	6	9
Salt Lake CO SO	349,076	3.52	392	0	838	1,230
Alta Marshal	382	26.18	4	0	6	10
Dignitary Protection	0		20	0	6	26
Granite School District PD	0		16	0	6	22
Jordan School District PD	0		9	0	3	12
Midvale PD	27,907	1.72	44	0	4	48
Murray PD	35,129	2.25	62	0	17	79
Salt Lake City PD	187,645	2.94	397	0	154	551
SLCC PD	0		15	0	2	17
Sandy PD	91,290	1.64	106	0		150
South Jordan PD	30,393	1.25	34	0		38
South Salt Lake PD	22,754		60			_
U of U PD	0		31	0		
West Jordan PD	70,555	1.64	93	0		116
West Valley PD TOTAL SALT LAKE CO	112,432 927,563	1.93 2.88	180 1,463	0		217 2,676
San Juan CO SO	9,166	3.60	12	16	5	33
Blanding PD	3,119	2.24	6			7
Monticello PD	1,932	2.59	4	0		5
TOTAL SAN JUAN COUNTY	14,216		22	16		45
Sanpete CO SO	7,006	3.43	14	5	5	24
Ephraim PD	7,764	0.64	5	0	0	5
Fairview PD	1,200	1.67	2	0	0	2
Fountain Green PD	978	2.04	2	0	0	2
Gunnison PD	2,477	1.21	3	0	0	3
Moroni PD	1,325	0.75	1	0	0	1
Mt. Pleasant PD	2,800		5	0		5
TOTAL SANPETE COUNTY	23,550	1.78	32	5	5	42

LAW ENFORCEMENT EMPLOYEES PER AGENCY (con't)

		FULL-TIME	FULL-TIME LAW	FULL-TIME	FULL-TIME	TOTAL FULL-	
		EMPLOYEES	ENFORCEMENT	CORRECTIONAL	CIVILIAN	TIME	
Agency	Population	PER 1,000	OFFICERS	OFFICERS	EMPLOYEES		
Sevier CO SO	9,800	6.22	26	25			
Richfield PD	6,989	2.15	13	0		15	
Salina PD	2,443	2.05	4	0	•	5	
TOTAL SEVIER COUNTY	19,232	4.21	43	25	13	81	
Summit CO SO	22,864	3.19	38	0	35	73	
Kamas PD	1,381	1.45	2	0	0	2	
Park City PD	7,991	3.88	23	0	8	31	
TOTAL SUMMIT COUNTY	32,236	3.29	63	0	43	106	
Tooele CO SO	11,100	6.04	26	22	19	67	
Grantsville PD	6,823	1.47	8	0	2	10	
Stockton/Rush Valley PD	1,016	1.97	2	0	0	2	
Tooele PD	25,526	1.25	27	0	5	32	
Wendover PD	1,743	3.44	5	0	1	6	
TOTAL TOOELE COUNTY	46,208	2.53	68	22	27	117	
Uintah CO SO	16,698	2.75	17	20	9	46	
Naples PD	1,340	2.99	3	0	1	4	
Vernal PD	7,946	2.27	16	0	2	18	
TOTAL UINTAH COUNTY	25,984	2.62	36	20	12	68	
Utah CO SO	22,273	12.08	93	102	74	269	
Alpine/Highland PD	16,545	0.91	15	0		15	
American Fork PD	23,698	1.65	34	0		39	
BYU PD	0		27	0	12	39	
Lehi PD	20,552	1.27	24	0	2	26	
Mapleton PD	6,274	1.43	7	0		9	
Orem DPS	91,078	1.28	82	0		117	
Payson PD	13,735	1.09	14	0	1	15	
Pleasant Grove/Lindon PD	34,381	0.96	29	0	4	33	
Provo PD	113,590	1.36	100	0	55	155	
Salem/Woodland Hills PD	5,738	1.22	7	0	0	7	
Santaquin/Genola PD	6,264	0.96	6	0	0	6	
Spanish Fork PD	21,868	1.05	21	0	2	23	
Springville PD	22,060	1.45	24	0	8	32	
UVSC PD	0		6	0	2	8	
TOTAL UTAH COUNTY	398,056	1.99	489	102	202	793	
Wasatch CO SO	8,774	4.33	17	1	20	38	
Heber City PD	8,073	1.61	12	0		13	
TOTAL WASATCH COUNTY	16,847	3.03	29	1	21	51	
Washington CO SO	33,404	4.07	32	29	75	136	
Dixie College PD	0		4	0		4	
Hildale PD	2,110	2.37	5	0		5	
Hurricane PD	9,186	1.52	10	0		14	
Leeds PD*	609	0.00	0	0		0	
St. George PD	55,301	1.77	75	0		98	
TOTAL WASHINGTON CO	100,611	2.55	126	29		257	

^{*} All officers for this agency are part-time

LAW ENFORCEMENT EMPLOYEES PER AGENCY (con't)

Agency	2002 Population	FULL-TIME EMPLOYEES PER 1,000	FULL-TIME LAW ENFORCEMENT OFFICERS	FULL-TIME CORRECTIONAL OFFICERS	FULL-TIME CIVILIAN EMPLOYEES	TOTAL FULL- TIME EMPLOYEES
WAYNE CO SO	2,504	2.40	5	0	1	6
Weber CO SO	41,482	8.77	111	161	92	364
Harrisville PD	3,772	1.59	5	0	1	6
North Ogden PD	15,549	1.16	15	0	3	18
Ogden PD	79,915	1.90	127	0	25	152
Pleasant View PD	5,829	1.20	6	0	1	7
Riverdale PD	7,922	2.65	17	0	4	21
Roy PD	34,030	1.20	37	0	4	41
South Ogden PD	14,878	1.81	23	0	4	27
WSU PD	0		10	0	2	12
TOTAL WEBER COUNTY**	203,377	3.19	351	161	136	648
Highway Patrol	0		427	0	31	458
Parks & Recreation	0		77	0	1	78
Wildlife Resources	0		71	0	1	72
STATE AGENCY TOTAL	0		575	0	33	608
STATE TOTAL	2,338,761	2.95	4,108	617	2,165	6,890

^{**}The Washington Terrace PD is not shown on this chart because it disbanded on October 21, 2002, and this chart tabulates employees as of October 31, 2002. As of October 21, 2002 law enforcement for the city of Washington Terrace is provided by the Weber County Sheriff's Office.

FULL-TIME LAW ENFORCEMENT OFFICERS – All full-time sworn law enforcement officers who were on the department's payroll as of October 31, 2002, and who work a normal full-time workweek. Includes the chief, sheriff, commissioner, superintendent or other sworn department head. Does not count special officers, merchant police or others who are not paid from law enforcement funds.

FULL-TIME CORRECTIONAL OFFICERS – All correctional officers who were on the department's payroll as of October 31, 2002. These individuals work a full-time workweek and have *full police powers*. Includes police officers whose main function is in the jail. Correctional officers whose salaries are paid from the department's funds, but who have *no police or arrest power outside the jail*, are counted as civilians.

FULL-TIME CIVILIAN EMPLOYEES – All full-time civilian employees who were on the department's payroll as of October 31, 2002, and who work a normal full-time workweek. Includes clerks, secretaries, mechanics, etc., who do not have police powers. Does not count school crossing guards. *Correctional officers and special officers whose salaries are paid from the department's funds, but who have no police or arrest power outside the jail, are counted as civilians*. Police cadets are not counted unless they work full-time and have full police powers. **Does not** count employees not paid from police funds.

LOCAL AGENCY OVERVIEW

Agency	Population	Homicide	Rape	Robbery	Aggravated Assault	Burglary	Theft	Motor Vehicle Theft		Total Index Crimes	Crime Rate per 1,000
Beaver CO SO	5,430	0	0	2	7	13	58	3	0		15.29
Minersville PD	855	0		No Data R					0		
TOTAL BEAVER COUNTY	6,285	0	0	2	7	13	58	3	0	83	13.21
Box Elder CO SO	13,319	2	3	1	1	54	166	11	0	238	17.87
Brigham City PD	17,846	0	7	1	17	125	445	37	7	639	35.81
Garland PD	1,992	0		No Data R	eceived				0		
Mantua PD	810	0		No Data R	eceived				0		
Perry PD	2,443	0	0	0	3	13	39	5	0	60	24.56
Tremonton PD	5,731	0	2	1	3	33	150	10	0	199	34.72
Willard PD	1,671	0	0	0	3	17	26	4	0	50	29.92
TOTAL BOX ELDER COUNTY	43,812	2	12	3	27	242	826	67	7	1,186	27.07
Cache CO SO	33,782	0	8	1	17	52	286	19	2	385	11.40
Cache-Rich Drug Task Force**	0	0	0	0	0	0	0	0	0	0	
Logan PD	44,570	0	20	0	29	133	978	24	0	1,184	26.56
North Park PD	9,524	0	3	0	11	34	206	2	2	258	27.09
Smithfield PD	7,584	0	8	0	3	16	80	1	0	108	14.24
USU PD	0	0	1	0	0	12	139	0	0	152	
TOTAL CACHE COUNTY	95,460	0	40	1	60	247	1,689	46	4	2,087	21.86
Carbon CO SO	6,744	0	5	0	8	42	67	5	0	127	18.83
CEU PD	0	0	1	0	0	0	10	1	0	12	
East Carbon PD	1,355	0	0	0	8	14	28	0	0	50	36.90
Helper PD	1,969	0	0	0	8	18	18	4	0	48	24.38
Price PD	8,170	0	4	2	15	75	372	13	1	482	59.00
Wellington PD	1,620	0	2	0	5	5	50	3	0	65	40.12
TOTAL CARBON COUNTY	19,858	0	12	2	44	154	545	26	1	784	39.48
DAGGETT CO SO	916	0	0	0	2	5	32	0	0	39	42.58
Davis CO SO***	20,304	0		See IBR d	ata on Pa	ges 49-50			3	3	
Bountiful PD	43,249	0	4	5	22	138	850	49	5	1,073	24.81
Centerville PD	15,273	0	2	0	9	70	329	17	0	427	27.96
Clearfield PD	27,199	0	16	5	28	152	687	55	16	959	35.26
Clinton PD	13,178	0	0	0	5	42	177	8	1	233	17.68
Farmington PD	12,651	0	3	1	7	45	288	9	0	353	27.90
Kaysville PD	21,311	0	8	3	10	98	373	11	1	504	23.65
Layton PD	61,231	2	24	21	72	374	1,940	105	20	2,558	41.78
North Salt Lake PD	9,161	0	1	6	6	62	308	20	0	403	43.99
Sunset PD	5,449	0	7	0	4	23	78	9	0	121	22.21
Syracuse PD	9,841	0	0	0	6	28	156	14	5	209	21.24
West Bountiful PD	4,696	0	0	0	2	9	153	9	0	173	36.84
Woods Cross PD	6,722	0	3	4	3	30	213	27	0	280	41.65
TOTAL DAVIS COUNTY	250,265	2	68	45	174	1,071	5,552	333	51	7,296	29.15
Duchesne CO SO	10,412	1	0	0	11	43	82	12	0	149	14.31
Roosevelt PD	4,444	0	3	0	8	15	152	15	4	197	44.33
TOTAL DUCHESNE COUNTY	14,856	1	3	0	19	58	234	27	4	346	23.29

BCI receives arson data from the Utah State Fire Marshal's Office
The Cache-Rich Drug Task Force serves both Cache and Rich counties. Crimes reported by the Task Force may have occurred in either county.
The Davis County Sheriff's Office is in testing status for IBR submission. They submitted IBR data, but no "Summary Based" data, so no data can be shown for them in this format.

LOCAL AGENCY OVERVIEW (con't)

Agency	Population	Homicide	Rape	Robbery	Aggravated Assault	Burglary	Theft	Motor Vehicle Theft	Arson*	Total Index Crimes	Crime Rate per 1,000
EMERY CO SO	10,540	0	2	0	5	32	159	9	1	208	19.73
GARFIELD CO SO	4,599	0		No Data R	eceived				0		
Grand CO SO	3,699	0	3	1	6	29	98	17	0	154	41.63
Moab PD	4,769	0	1	0	12	54	287	12	0	366	76.75
TOTAL GRAND COUNTY	8,468	0	4	1	18	83	385	29	0	520	61.41
Iron CO SO	11,110	0	3	3	13	29	84	11	0	143	12.87
Brian Head Marshal	124	0	0	0	0	7	32	1	0	40	322.58
Cedar City PD	21,577	0	1	2	19	101	545	22	3	693	32.12
Parowan PD	2,697	0		No Data R					0		
SUU PD	0	0	1	0	0	0	40	1	0	42	
TOTAL IRON COUNTY	35,507	0	5	5	32	137	701	35	3	918	25.85
Juab CO SO	3,677	0	0	0	25	38	40	8	0	111	30.19
Nephi PD	4,966	0	1	0	4	43	86	8	0	142	28.59
TOTAL JUAB COUNTY	8,643	0	1	0	29	81	126	16	0	253	29.27
Kane CO SO	2,034	1		No Data R	eceived				0	1	0.49
Big Water Marshal ^{‡ §} (3 months)	412	0	0	0	1	1	0	0	0	2	4.85
Kanab PD	3,512	0	1	0	4	10	46	1	0	62	17.65
TOTAL KANE COUNTY	5,958	1	1	0	5	11	46	1	0	65	10.91
MILLARD CO SO	12,335	1	3	0	13	42	298	34	0	391	31.70
MORGAN CO SO***	7,416	0		See IBR d	ata on Pa	ages 49-50)		0		
PIUTE CO SO	1,409	0	0	0	2	4	9	4	0	19	13.48
RICH CO SO**	2,050	0	1	0	3	10	34	4	0	52	25.37
Salt Lake CO SO	349,076	7	108	82	243	1,386	7,661	739	39	10,265	29.41
Alta Marshal	382	0		No Data R	eceived				0		
Granite School District PD	0	0	1	1	99	19	118	1	0	239	
Jordan School District PD	0	0		No Data R	eceived				0		
Midvale PD	27,907	0	23	20	74	199	1,110	171	0	1,597	57.23
Murray PD	35,129	1	24	51	86	440	2,812	234	4	3,652	103.96
Salt Lake City PD	187,645	9	115		640		13,436		37	19,003	101.27
SLCC PD	0	0	0	0	0	16	182	2	0	200	00.05
Sandy PD	91,290	1	18	31	124	541	2,659	176	15	3,565	39.05
South Jordan PD	30,393	2	2	4	24	207	584	28	8	859	28.26
South Salt Lake PD U of U PD	22,754 0	0	42 2	40 0	78 7	339 25	1,127 585	327 23	0	1,954 642	85.88
West Jordan PD	70,555	1	25	32	130	436	2,611	253	0	3,488	49.44
West Valley PD	112,432	2	59	98	275	860	4,883	650	22	6,849	60.92
TOTAL SALT LAKE COUNTY	927,563	24	419	837	1,780	6,904	37,768	4,456	125	52,313	56.40
San Juan CO SO	9,166	0	0	1	13		28			59	6.44
Blanding PD	3,119	1	1	0	4	21	20	0	0	47	15.07
Monticello PD	1,932	0	2	0	3	1	23	2	0	31	16.05
TOTAL SAN JUAN COUNTY	14,216	1	3		20	35	71	5	1	137	9.64

^{*} BCI receives arson data from the Utah State Fire Marshal's Office

** The Cache-Rich Drug Task Force serves both Cache and Rich counties. Crimes reported by the Task Force may have occurred in either county.

*** The Morgan County Sheriff's Office is testing status for IBR submission. They submitted IBR data, but no "Summary Based" data, so no data can be shown for them in this

format.

This agency submitted less than 12 months of data. The total number of months submitted is indicated in parentheses.

The Big Water Marshal was formed in October of 2002. Prior to that law enforcement for the town of Big Water was provided by the Kane County Sheriff's Office

LOCAL AGENCY OVERVIEW (con't)

Agency	Population	Homicide	Rape	Robbery	Aggravated Assault	Burglary	Theft	Motor Vehicle Theft	Arson*	Total Index Crimes	Crime Rate per 1,000
Sanpete CO SO	7,006	0	3	1	9	58	93	3	0	167	23.84
Ephraim PD	7,764	0	1	0	2	33	103	2	0	141	18.16
Fairview PD	1,200	0		No Data R	eceived				0		
Fountain Green PD	978	0		No Data R	eceived				0		
Gunnison PD	2,477	0	1	0	9	15	37	0	0	62	25.03
Moroni PD	1,325	0		No Data R	eceived				0		
Mt. Pleasant PD	2,800	0	2	0	14	22	32	7	0	77	27.50
TOTAL SANPETE COUNTY	23,550	0	7	1	34	128	265	12	0	447	18.98
Sevier CO SO	9,800	2	6	2	6	40	145	12	4	217	22.14
Richfield PD	6,989	0	7	1	3	40	313	2	0	366	52.37
Salina PD	2,443	0	1		4	14	175	7	0	201	82.28
TOTAL SEVIER COUNTY	19,232	2	14	3	13	94	633	21	4	784	40.77
Summit CO SO	22,864	0	3	1	0	87	573	28	0	692	30.27
Kamas PD	1,381	0		No Data R	eceived				0		
Park City PD	7,991	0	6	4	3	77	512	14	0	616	77.09
TOTAL SUMMIT COUNTY	32,236	0	9	5	3	164	1,085	42	0	1,308	40.58
Tooele CO SO	11,100	0	3	0	4	52	138	4	10	211	19.01
Grantsville PD	6,823	0	3	1	8	30	104	8	0	154	22.57
Stockton/Rush Valley PD	1,016	0	0	0	0	2	3	0	0	5	4.92
Tooele PD	25,526	0	16	11	69	161	445	79	3	784	30.71
Wendover PD	1,743	0	0	0	6	9	17	0	0	32	18.36
TOTAL TOOELE COUNTY	46,208	0	22	12	87	254	707	91	13	1,186	25.67
Uintah CO SO	16,698	0	6	0	21	73	134	15	0	249	14.91
Naples PD	1,340	0	0	0	0	12	26	7	0	45	33.58
Vernal PD	7,946	0	1	5	18	33	398	10	1	466	58.65
TOTAL UINTAH COUNTY	25,984	0	7	5	39	118	558	32	1	760	29.25
Utah CO SO	22,273	0	8	3	21	91	192	20	3	338	15.18
Alpine/Highland PD	16,545	0	0	0	4	75	179	11	0	269	16.26
American Fork PD	23,698	0	4	0	19	162	786	53	2	1,026	43.29
BYU PD	0	0	0	1	3	8	374	2	0	388	
Lehi PD	20,552	0	2	3	14	186	319	36	0	560	27.25
Mapleton PD	6,274	0	1	0	2	30	86	9	0	128	20.40
Orem DPS	91,078	1	16	17	32	372	3,042	169	4	3,653	40.11
Payson PD	13,735	0	3	1	5	68	316	34	0	427	31.09
Pleasant Grove/Lindon PD [‡] (9 months)	34,381	0	1	2	5	96	564	45	4	717	20.85
Provo PD	113,590	0	37	23	105	498	2,794	154	30	3,641	32.05
Salem/Woodland Hills PD	5,738	0	1	0	1	46	124	2	0	174	30.32
Santaquin/Genola PD	6,264	0	1	0	6	22	93	5	0	127	20.27
Spanish Fork PD [‡] (11 months)	21,868	2	1	3	9	152	694	22	1	884	40.42
Springville PD	22,060	1	4	0	26	188	660	34	0	913	41.39
Utah CO Major Crimes Task Force	0	0	0	0	1	3	9	7	0	20	
UVSC PD	0	0	0	0	1	2	93	0	0	96	06.77
TOTAL UTAH COUNTY	398,056	4	79	53	254	1,999	10,325	603	44	13,361	33.57

BCI receives arson data from the Utah State Fire Marshal's Office
This agency submitted less than 12 months of data. The total number of months submitted is indicated in parentheses.

LOCAL AGENCY OVERVIEW (con't)

Agency	Population	Homicide	Rape	Robbery	Aggravated Assault	Burglary	Theft	Motor Vehicle Theft	Arson*	Total Index Crimes	Crime Rate per 1,000
Wasatch CO SO	8,774	1	0	0	8	42	97	6	0	154	17.55
Heber City PD	8,073	0	0	0	0	16	13	2	0	31	3.84
TOTAL WASATCH COUNTY	16,847	1	0	0	8	58	110	8	0	185	10.98
Washington CO SO	33.405	0	9	1	52	74	305	40	1	482	14.43
Dixie College PD	33,403	0	9	No Data R		74	303	40	0	402	14.43
Hildale PD	2.110	0	0	NO Data K	eceiveu 1	0	2	0	4	7	3.32
Hurricane PD	9,186	0	1	0	4	31	164	19	0	219	23.84
Leeds PD [‡] (10 months)	609	0	0	0	0	0	0	0	0	0	0.00
St. George PD	55,301	2	63	1	82	222	1.209	80	17	1,676	30.31
TOTAL WASHINGTON COUNTY	100,611	2	73	2	139	327	1,680	139	22	2,384	23.70
WAYNE CO SO	2,504	0	0	0	6	6	37	1	0	50	19.97
Weber CO SO	32,633	0	4	4	18	206	698	60	8	998	30.58
Harrisville PD [‡] (8 months)	3,772	0	0	1	1	15	100	1	0	118	31.28
North Ogden PD	15,549	0	2	0	5	43	247	4	0	301	19.36
Ogden PD	79,915	5	89	93	286	914	3,505	440	25	5,357	67.03
Pleasant View PD **	5,829	0	6	0	19	63	261	24	0	373	64.00
Riverdale PD	7,922	0	3	8	8	32	390	35	3	479	60.46
Roy PD	34,030	0	16	6	56	132	682	51	4	947	27.83
South Ogden PD	14,878	0	4	6	3	82	565	27	1	688	46.24
Washington Terrace PD ^{‡§} (9 months)	8,849	1	3	0	0	33	181	7	1	226	25.54
WSU PD	0	0	1	0	7	19	104	2	0	133	
TOTAL WEBER COUNTY	203,377	6	128	118	403	1,539	6,733	651	42	9,620	47.30
Highway Patrol	0	ĺ	Arrest	data only si	ubmitted.	See page	21 for arre	est data			
Parks & Recreation	0	0	0	•	2	10	25	8		45	
Wildlife Resources	0		Arrest	data only si	ubmitted.	See page	21 for arre	est data			
STATE AGENCY TOTAL	0	0	0	0	2	10	25	8	0	45	
STATE TOTAL	2,338,761	47	913	1,096	3,226	13,816	70,666	6,695	323	96,782	41.38

The information seen on pages 12-15 is the actual UCR data that was submitted to BCI by Utah law enforcement agencies. As can be seen, some agencies did not submit a full twelve months of data. Some agencies did not submit any data at all.

Estimated crime totals, where missing amounts are estimated, can be seen on pages 16-19. Keep in mind that the totals seen on pages 16-19 are only estimates, and may not equal the totals that would have been seen, had those agencies submitted twelve months of data.

BCI receives arson data from the Utah State Fire Marshal's Office
This agency submitted less than 12 months of data. The total number of months submitted is indicated in parentheses.
The Washington Terrace PD was dissolved in October of 2002. After that date law enforcement for the city of Washington Terrace was provided by the Weber County Sheriff's

A reporting problem has made the 2002 data for the Pleasant View PD unreliable. The totals seen here for the Pleasant View PD may not be accurate.

ESTIMATED CRIME RATES

	ion	e		,	ated	,				dex	ed ate 0
Agency	Population	Homicide	Rape	Robbery	Aggravated Assault	Burglary	Theft	Motor Vehicle Theft	Arson*	Total Index Crimes	Estimated Crime Rate per 1,000
Beaver CO SO	5,430	0	0	2	7	13	58	3	0	83	15.29
Minersville PD	855	0	0	0	3	15	63	2	0	83	97.08
TOTAL BEAVER COUNTY	6,285	0	0	2	10		121	5	_		26.41
Box Elder CO SO	13,319	2	3	1	1	54	166	11	0	238	17.87
Brigham City PD	17,846	0	7	1	17	125	445	37	7	639	35.81
Garland PD	1,992	0	1	0	5	123	28	3	0	49	24.60
Mantua PD	810	0	0	0	2	15	59	2	0	78	96.30
Perry PD	2,443	0	0	0	3	13	39	5	0	60	24.56
Tremonton PD	5,731	0	2	1	3	33	150	10	0		34.72
Willard PD	1,671	0	0	0	3	17	26	4	0		29.92
TOTAL BOX ELDER COUNTY	43,812	2	13	3	34	269	913		7		29.97
Cache CO SO	33,782	0	8	1	17	52	286	19	2	385	11.40
Cache-Rich Drug Task Force	0	0	0	0	0	0	0		0		
Logan PD	44,570	0	20	0	29	133	978	24	0	1,184	26.56
North Park PD	9,524	0	3	0	11	34	206	2	2	258	27.09
Smithfield PD	7,584	0	8	0	3	16	80	1	0	108	14.24
USU PD	0	0	1	0	0	12	139	0	0	152	
TOTAL CACHE COUNTY	95,460	0	40	1	60	247	1,689	46	4	2,087	21.86
Carbon CO SO	6,744	0	5	0	8	42	67	5	0	127	18.83
CEU PD	0	0	1	0	0	0	10	1	0	12	
East Carbon PD	1,355	0	0	0	8	14	28	0	0	50	36.90
Helper PD	1,969	0	0	0	8	18	18	4	0	48	24.38
Price PD	8,170	0	4	2	15	75	372	13	1	482	59.00
Wellington PD	1,620	0	2	0	5	5	50	3	0	65	40.12
TOTAL CARBON COUNTY	19,858	0	12	2	44	154	545	26	1	784	39.48
DAGGETT CO SO	916	0	0	0	2	5	32	0	0	39	42.58
Davis CO SO	20,304	0	6	4	18	127	465	43	3	666	32.80
Bountiful PD	43,249	0	4	5	22	138	850	49	5	1,073	24.81
Centerville PD	15,273	0	2	0	9	70	329	17	0	427	27.96
Clearfield PD	27,199	0	16	5	28	152	687	55	16	959	35.26
Clinton PD	13,178	0	0	0	5	42	177	8	1	233	17.68
Farmington PD	12,651	0	3	1	7	45	288	9	0	353	27.90
Kaysville PD	21,311	0	8	3	10	98	373	11	1	504	23.65
Layton PD	61,231	2	24	21	72	374	1,940	105	20	2,558	41.78
North Salt Lake PD	9,161	0	1	6	6		308	20	0		43.99
Sunset PD	5,449	0	7	0	4	23	78				22.21
Syracuse PD	9,841	0	0	0	6		156				21.24
West Bountiful PD	4,696	0	0	0	2		153				36.84
Woods Cross PD	6,722	0	3	4	3		213		0		41.65
TOTAL DAVIS COUNTY	250,265	2	74	49	192	1,198	6,017	376	51	7,959	31.80
Duchesne CO SO	10,412	1	0	0	11	43	82			149	14.31
	10,412 4,444 14,85 6	1 0 1	0 3 3	0	11 8 19	15	82 152 23 4	15	4		14.31 44.33 23.2 9

NOTE: The crime totals seen on this page are estimated. Totals for those agencies that did not submit a full 12 months of data were estimated using the formulas seen on Page 19. Totals for those agencies that did submit a full 12 months of data were not changed. Keep in mind that the estimated data is only an estimate, and may not represent that agency's actual crime totals.

ESTIMATED CRIME RATES (con't)

Agency	Population	Homicide	Rape	Robbery	Aggravated Assault	Burglary	Theft	Motor Vehicle Theft	Arson*	Total Index Crime	Estimated Crime Rate per 1,000
EMERY CO SO	10,540	0	2	0	5	32	159	9	1	208	19.73
GARFIELD CO SO	4,599	0	1	0	6	29	166	11	0	213	46.31
Grand CO SO	3,699	0	3	1	6	29	98	17	0	154	41.63
Moab PD	4,769	0	1	0	12	54	287	12	0	366	76.75
TOTAL GRAND COUNTY	8,468	0	4	1	18	83	385	29	0	520	61.41
Iron CO SO	11,110	0	3	3	13	29	84	11	0	143	12.87
Brian Head Marshal	124	0	0	0	0	7	32	1	0	40	322.58
Cedar City PD	21,577	0	1	2	19	101	545	22	3	693	32.12
Parowan PD	2,697	0	1	0	6	12	56	4	0	79	29.29
SUU PD	0	0	1	0	0	0	40	1	0	42	
TOTAL IRON COUNTY	35,507	0	6	5	38	149	757	39	3	997	28.08
Juab CO SO	3,677	0	0	0	25	38	40	8	0	111	30.19
Nephi PD	4,966	0	1	0	4	43	86	8	0	142	28.59
TOTAL JUAB COUNTY	8,643	0	1	0	29	81	126	16	0	253	29.27
Kane CO SO	2,034	1	1	0	5	9	43	3	0	62	30.48
Big Water Marshal (3 months)	412	0	0	0	4	4	0	0	0	8	19.42
Kanab PD	3,512	0	1	0	4	10	46	1	0	62	17.65
TOTAL KANE COUNTY	5,958	1	2	0	13	23	89	4	0	132	22.16
MILLARD CO SO	40.00	-									
MILEARD CO 30	12,335	1	3	0	13	42	298	34	0	391	31.70
MORGAN CO SO	12,335 7,416	1 0	3	0 1	13 7	42 37	298 176	34 10	0	391 234	31.70 31.55
MORGAN CO SO	7,416 1,409	0	3	1	7 2	37 4	176	10 4	0	234 19	31.55 13.48
MORGAN CO SO PIUTE CO SO RICH CO SO	7,416 1,409 2,050	0	3 0 1	1 0 0	7 2 3	37 4 10	176 9 34	10 4 4	0	234 19 52	31.55 13.48 25.37
MORGAN CO SO PIUTE CO SO RICH CO SO Salt Lake CO SO	7,416 1,409 2,050 349,076	0 0 0	3 0 1 108	0 0 82	7 2 3 243	37 4 10 1,386	176 9 34 7,661	10 4	0 0 0 39	234 19 52 10,265	31.55 13.48 25.37 29.41
MORGAN CO SO PIUTE CO SO RICH CO SO Salt Lake CO SO Alta Marshal	7,416 1,409 2,050 349,076 382	0 0 0 7 0	3 0 1 108 0	0 0 82 0	7 2 3 243 1	37 4 10 1,386 7	176 9 34 7,661 28	10 4 4	0 0 0 39	234 19 52 10,265 37	31.55 13.48 25.37
MORGAN CO SO PIUTE CO SO RICH CO SO Salt Lake CO SO Alta Marshal Granite School District PD	7,416 1,409 2,050 349,076 382 0	0 0 7 0	3 0 1 108 0	0 0 82 0	7 2 3 243 1 99	37 4 10 1,386 7 19	176 9 34 7,661 28 118	10 4 4 739 1	0 0 39 0	234 19 52 10,265 37 239	31.55 13.48 25.37 29.41
MORGAN CO SO PIUTE CO SO RICH CO SO Salt Lake CO SO Alta Marshal Granite School District PD Jordan School District PD	7,416 1,409 2,050 349,076 382 0	0 0 7 0 0	3 0 1 108 0 1	0 0 82 0 1	7 2 3 243 1 99 11	37 4 10 1,386 7 19 9	176 9 34 7,661 28 118 150	10 4 739 1 1 4	0 0 39 0	234 19 52 10,265 37 239 175	31.55 13.48 25.37 29.41 96.86
MORGAN CO SO PIUTE CO SO RICH CO SO Salt Lake CO SO Alta Marshal Granite School District PD Jordan School District PD Midvale PD	7,416 1,409 2,050 349,076 382 0 0 27,907	0 0 7 0 0 0	3 0 1 108 0 1 1 23	1 0 82 0 1 0 20	7 2 3 243 1 99 11 74	37 4 10 1,386 7 19 9	176 9 34 7,661 28 118 150 1,110	10 4 739 1 1 4 171	0 0 39 0 0	234 19 52 10,265 37 239 175 1,597	31.55 13.48 25.37 29.41 96.86
MORGAN CO SO PIUTE CO SO RICH CO SO Salt Lake CO SO Alta Marshal Granite School District PD Jordan School District PD Midvale PD Murray PD	7,416 1,409 2,050 349,076 382 0 0 27,907 35,129	0 0 7 0 0 0 0	3 0 1 108 0 1 1 23 24	1 0 82 0 1 0 20 51	7 2 3 243 1 99 11 74 86	37 4 10 1,386 7 19 9 199 440	176 9 34 7,661 28 118 150 1,110 2,812	10 4 739 1 1 4 171 234	0 0 39 0 0 0	234 19 52 10,265 37 239 175 1,597 3,652	31.55 13.48 25.37 29.41 96.86 57.23 103.96
MORGAN CO SO PIUTE CO SO RICH CO SO Salt Lake CO SO Alta Marshal Granite School District PD Jordan School District PD Midvale PD Murray PD Salt Lake City PD	7,416 1,409 2,050 349,076 382 0 0 27,907 35,129 187,645	0 0 7 0 0 0 0 0	3 0 1 108 0 1 1 23 24 115	1 0 82 0 1 0 20 51 478	7 2 3 243 1 99 11 74 86 640	37 4 10 1,386 7 19 9 199 440 2,436	176 9 34 7,661 28 118 150 1,110 2,812 13,436	10 4 739 1 1 4 171 234 1,852	0 0 39 0 0 0 0 0 4 37	234 19 52 10,265 37 239 175 1,597 3,652 19,003	31.55 13.48 25.37 29.41 96.86 57.23 103.96 101.27
MORGAN CO SO PIUTE CO SO RICH CO SO Salt Lake CO SO Alta Marshal Granite School District PD Jordan School District PD Midvale PD Murray PD Salt Lake City PD SLCC PD	7,416 1,409 2,050 349,076 382 0 0 27,907 35,129	0 0 7 0 0 0 0	3 0 1 108 0 1 1 23 24 115	1 0 82 0 1 0 20 51	7 2 3 243 1 99 11 74 86	37 4 10 1,386 7 19 9 199 440	176 9 34 7,661 28 118 150 1,110 2,812	10 4 739 1 1 4 171 234	0 0 39 0 0 0 0 0 4 37	234 19 52 10,265 37 239 175 1,597 3,652 19,003 200	31.55 13.48 25.37 29.41 96.86 57.23 103.96 101.27
MORGAN CO SO PIUTE CO SO RICH CO SO Salt Lake CO SO Alta Marshal Granite School District PD Jordan School District PD Midvale PD Murray PD Salt Lake City PD	7,416 1,409 2,050 349,076 382 0 0 27,907 35,129 187,645 0	0 0 7 0 0 0 0 0 0	3 0 1 108 0 1 1 23 24 115	1 0 0 82 0 1 0 20 51 478	7 2 3 243 1 99 11 74 86 640 0	37 4 10 1,386 7 19 9 199 440 2,436 16	176 9 34 7,661 28 118 150 1,110 2,812 13,436 182	10 4 739 1 1 4 171 234 1,852 2	0 0 39 0 0 0 0 0 4 37	234 19 52 10,265 37 239 175 1,597 3,652 19,003	31.55 13.48 25.37 29.41 96.86 57.23 103.96 101.27
MORGAN CO SO PIUTE CO SO RICH CO SO Salt Lake CO SO Alta Marshal Granite School District PD Jordan School District PD Midvale PD Murray PD Salt Lake City PD SLCC PD Sandy PD	7,416 1,409 2,050 349,076 382 0 0 27,907 35,129 187,645 0 91,290	0 0 7 0 0 0 0 0 1 9	3 0 1 108 0 1 1 23 24 115 0 18	1 0 82 0 1 0 20 51 478 0	7 2 3 243 1 99 11 74 86 640 0	37 4 10 1,386 7 19 9 199 440 2,436 16 541	176 9 34 7,661 28 118 150 1,110 2,812 13,436 182 2,659	10 4 739 1 1 4 171 234 1,852 2 176	0 0 39 0 0 0 0 0 4 37 0	234 19 52 10,265 37 239 175 1,597 3,652 19,003 200 3,565	31.55 13.48 25.37 29.41 96.86 57.23 103.96 101.27
MORGAN CO SO PIUTE CO SO RICH CO SO Salt Lake CO SO Alta Marshal Granite School District PD Jordan School District PD Midvale PD Murray PD Salt Lake City PD SLCC PD Sandy PD South Jordan PD	7,416 1,409 2,050 349,076 382 0 0 27,907 35,129 187,645 0 91,290 30,393	0 0 7 0 0 0 0 0 0 1 1 9 0	3 0 1 108 0 1 1 23 24 115 0 18	1 0 82 0 1 0 20 51 478 0 31	7 2 3 243 1 99 11 74 86 640 0 124 24	37 4 10 1,386 7 19 9 199 440 2,436 16 541 207	176 9 34 7,661 28 118 150 1,110 2,812 13,436 182 2,659 584	10 4 739 1 1 4 171 234 1,852 2 176 28	0 0 39 0 0 0 0 0 4 4 37 0 15 8	234 19 52 10,265 37 239 175 1,597 3,652 19,003 200 3,565 859	31.55 13.48 25.37 29.41 96.86 57.23 103.96 101.27 39.05 28.26
MORGAN CO SO PIUTE CO SO RICH CO SO Salt Lake CO SO Alta Marshal Granite School District PD Jordan School District PD Midvale PD Murray PD Salt Lake City PD SLCC PD Sandy PD South Jordan PD South Salt Lake PD	7,416 1,409 2,050 349,076 382 0 0 27,907 35,129 187,645 0 91,290 30,393 22,754	0 0 7 0 0 0 0 0 0 1 9 9	3 0 1 108 0 1 1 23 24 115 0 18 2 2	1 0 82 0 1 0 20 51 478 0 31 4	7 2 3 243 1 99 11 74 86 640 0 124 24 78	37 4 10 1,386 7 19 9 199 440 2,436 16 541 207 339	176 9 34 7,661 28 118 150 1,110 2,812 13,436 182 2,659 584 1,127	10 4 739 1 1 4 171 234 1,852 2 176 28 327	0 0 39 0 0 0 0 0 4 4 37 0 15 8	234 19 52 10,265 37 239 175 1,597 3,652 19,003 200 3,565 859 1,954	31.55 13.48 25.37 29.41 96.86 57.23 103.96 101.27 39.05 28.26
MORGAN CO SO PIUTE CO SO RICH CO SO Salt Lake CO SO Alta Marshal Granite School District PD Jordan School District PD Midvale PD Murray PD Salt Lake City PD SLCC PD Sandy PD South Jordan PD South Salt Lake PD U of U PD	7,416 1,409 2,050 349,076 382 0 0 27,907 35,129 187,645 0 91,290 30,393 22,754 0	0 0 7 0 0 0 0 0 1 9 9 0	3 0 1 108 0 1 1 23 24 115 0 18 2 4 2	1 0 82 0 1 0 20 51 478 0 31 40	7 2 3 243 1 99 11 74 86 640 0 124 24 78	37 4 10 1,386 7 19 9 199 440 2,436 16 541 207 339 25	176 9 34 7,661 28 118 150 1,110 2,812 13,436 182 2,659 584 1,127 585	10 4 739 1 1 4 171 234 1,852 2 176 28 327 23	0 0 39 0 0 0 0 4 37 0 15 8	234 19 52 10,265 37 239 175 1,597 3,652 19,003 200 3,565 859 1,954 642	31.55 13.48 25.37 29.41 96.86 57.23 103.96 101.27 39.05 28.26 85.88
MORGAN CO SO PIUTE CO SO RICH CO SO Salt Lake CO SO Alta Marshal Granite School District PD Jordan School District PD Midvale PD Murray PD Salt Lake City PD SLCC PD Sandy PD South Jordan PD South Salt Lake PD U of U PD West Jordan PD	7,416 1,409 2,050 349,076 382 0 0 27,907 35,129 187,645 0 91,290 30,393 22,754 0 70,555	0 0 7 0 0 0 0 0 0 1 1 9 0 0 1 1 2 1 1 0 1 1 1 1 1 1 1 1 1 1 1 1	3 0 1 108 0 1 1 23 24 115 0 18 2 42 2 25	1 0 82 0 1 0 20 51 478 0 31 4 40 0	7 2 3 243 1 99 111 74 86 640 0 124 24 78 7	37 4 10 1,386 7 19 9 199 440 2,436 16 541 207 339 25 436	176 9 34 7,661 28 118 150 1,110 2,812 13,436 182 2,659 584 1,127 585 2,611	10 4 739 1 1 4 171 234 1,852 2 176 28 327 23 253	0 0 39 0 0 0 0 0 4 37 0 15 8 0	234 19 52 10,265 37 239 175 1,597 3,652 19,003 200 3,565 859 1,954 642 3,488	31.55 13.48 25.37 29.41 96.86 57.23 103.96 101.27 39.05 28.26 85.88 49.44
MORGAN CO SO PIUTE CO SO RICH CO SO Salt Lake CO SO Alta Marshal Granite School District PD Jordan School District PD Midvale PD Murray PD Salt Lake City PD SLCC PD Sandy PD South Jordan PD South Salt Lake PD U of U PD West Jordan PD West Valley PD	7,416 1,409 2,050 349,076 382 0 0 27,907 35,129 187,645 0 91,290 30,393 22,754 0 70,555 112,432	0 0 7 0 0 0 0 0 1 9 0 1 2 1 0	3 0 1 108 0 1 1 23 24 115 0 18 2 42 2 25 59	1 0 82 0 1 0 20 51 478 0 31 4 40 0 32 98	7 2 3 243 1 99 11 74 86 640 0 124 24 78 7 130 275 1,792	37 4 10 1,386 7 19 9 199 440 2,436 16 541 207 339 25 436 860	176 9 34 7,661 28 118 150 1,110 2,812 13,436 182 2,659 584 1,127 585 2,611 4,883 37,946	10 4 739 1 1 4 171 234 1,852 2 176 28 327 23 253 650	0 0 39 0 0 0 0 4 37 0 15 8 0 0	234 19 52 10,265 37 239 175 1,597 3,652 19,003 200 3,565 859 1,954 642 3,488 6,849	31.55 13.48 25.37 29.41 96.86 57.23 103.96 101.27 39.05 28.26 85.88 49.44 60.92
MORGAN CO SO PIUTE CO SO RICH CO SO Salt Lake CO SO Alta Marshal Granite School District PD Jordan School District PD Midvale PD Murray PD Salt Lake City PD Salt Lake City PD Sandy PD South Jordan PD South Salt Lake PD U of U PD West Jordan PD West Valley PD TOTAL SALT LAKE COUNTY	7,416 1,409 2,050 349,076 382 0 0 27,907 35,129 187,645 0 91,290 30,393 22,754 0 70,555 112,432 927,563	0 0 7 0 0 0 0 0 1 9 0 1 2 1 0 1 2 2 4	3 0 1 108 0 1 1 23 24 115 0 18 2 42 2 25 59	1 0 82 0 1 0 20 51 478 0 31 4 40 0 32 98	3 243 1 99 11 74 86 640 0 124 24 78 7 130 275	37 4 10 1,386 7 19 9 199 440 2,436 16 541 207 339 25 436 860 6,920	176 9 34 7,661 28 118 150 1,110 2,812 13,436 182 2,659 584 1,127 585 2,611 4,883	10 4 739 1 1 4 171 234 1,852 2 176 28 327 23 253 650 4,461	0 0 39 0 0 0 0 4 37 0 15 8 0 0 0	234 19 52 10,265 37 239 175 1,597 3,652 19,003 200 3,565 859 1,954 642 3,488 6,849 52,525	31.55 13.48 25.37 29.41 96.86 57.23 103.96 101.27 39.05 28.26 85.88 49.44 60.92 56.63
MORGAN CO SO PIUTE CO SO RICH CO SO Salt Lake CO SO Alta Marshal Granite School District PD Jordan School District PD Midvale PD Murray PD Salt Lake City PD Salt Lake City PD Sandy PD South Jordan PD South Salt Lake PD U of U PD West Jordan PD West Valley PD TOTAL SALT LAKE COUNTY San Juan CO SO	7,416 1,409 2,050 349,076 382 0 0 27,907 35,129 187,645 0 91,290 30,393 22,754 0 70,555 112,432 927,563	0 0 7 0 0 0 0 0 1 9 0 1 2 1 0 1 2 2 1	3 0 1 108 0 1 1 23 24 115 0 18 2 42 25 59 420	1 0 82 0 1 0 20 51 478 0 31 4 40 0 32 98	7 2 3 243 1 99 111 74 86 640 0 124 24 78 7 130 275 1,792	37 4 10 1,386 7 19 9 199 440 2,436 16 541 207 339 25 436 860 6,920	176 9 34 7,661 28 118 150 1,110 2,812 13,436 182 2,659 584 1,127 585 2,611 4,883 37,946	10 4 739 1 1 4 171 234 1,852 2 176 28 327 23 253 650 4,461	0 0 39 0 0 0 0 4 37 0 15 8 0 0 0 22 125	234 19 52 10,265 37 239 175 1,597 3,652 19,003 200 3,565 859 1,954 642 3,488 6,849 52,525	31.55 13.48 25.37 29.41 96.86 57.23 103.96 101.27 39.05 28.26 85.88 49.44 60.92 56.63

NOTE: The crime totals seen on this page are estimated. Totals for those agencies that did not submit a full 12 months of data were estimated using the formulas seen on Page 19. Totals for those agencies that did submit a full 12 months of data were not changed. Keep in mind that the estimated data is only an estimate, and may not represent that agency's actual crime totals.

ESTIMATED CRIME RATES (con't)

Agency	Population	Homicide	Rape	Robbery	Aggravated Assault	Burglary	Theft	Motor Vehicle Theft	Arson*	Total Index Crime	Estimated Crime Rate per 1,000
Sanpete CO SO	7,006	0	3	1	9	58	93	3	0	167	23.84
Ephraim PD	7,764	0	1	0	2	33	103	2	0	141	18.16
Fairview PD	1,200	0	0	0	3	7	17	2	0	29	24.17
Fountain Green PD	978	0	0	0	3	18	72	2	0	95	97.14
Gunnison PD	2,477	0	1	0	9	15	37	0	0	62	25.03
Moroni PD	1,325	0	0	0	3	8	19	2	0	32	24.15
Mt. Pleasant PD	2,800	0	2	0	14	22	32	7	0	77	27.50
TOTAL SANPETE COUNTY	23,550	0	7	1	43	161	373	18	0	603	25.61
Sevier CO SO	9,800	2	6	2	6	40	145	12	4	217	22.14
Richfield PD	6,989	0	7	1	3	40	313	2	0	366	52.37
Salina PD	2,443	0	1	0	4	14	175	7	0	201	82.28
TOTAL SEVIER COUNTY	19,232	2	14	3	13	94	633	21	4	784	40.77
Summit CO SO	22,864	0	3	1	0	87	573	28	0	692	30.27
Kamas PD	1,381	0	0	0	3	8	19	2	0	32	23.17
Park City PD	7,991	0	6	4	3	77	512	14	0	616	77.09
TOTAL SUMMIT COUNTY	32,236	0	9	5	6	172	1,104	44	0	1,340	41.57
Tooele CO SO	11,100	0	3	0	4	52	138	4	10	211	19.01
Grantsville PD	6,823	0	3	1	8	30	104	8	0	154	22.57
Stockton/Rush Valley PD	1,016	0	0	0	0	2	3	0	0	5	4.92
Tooele PD	25,526	0	16	11	69	161	445	79	3	784	30.71
Wendover PD	1,743	0	0	0	6	9	17	0	0	32	18.36
TOTAL TOOELE COUNTY	46,208	0	22	12	87	254	707	91	13	1,186	25.67
Uintah CO SO	16,698	0	6	0	21	73	134	15	0	249	14.91
Naples PD	1,340	0	0	0	0	12	26	7	0	45	33.58
Vernal PD	7,946	0	1	5	18	33	398	10	1	466	58.65
TOTAL UINTAH COUNTY	25,984	0	7	5	39	118	558	32	1	760	29.25
Utah CO SO	22,273	0	8	3	21	91	192	20	3	338	15.18
Alpine/Highland PD	16,545	0	0	0	4	75	179	11	0	269	16.26
American Fork PD	23,698	0	4	0	19	162	786	53	2	1,026	43.29
BYU PD	0	0	0	1	3	8	374	2	0	388	
Lehi PD	20,552	0	2	3	14	186	319	36	0		27.25
Mapleton PD	6,274	0	1	0	2	30	86	9	0	128	20.40
Orem DPS	91,078	1	16	17	32	372	3,042	169	4	3,653	40.11
Payson PD	13,735	0	3	1	5	68	316	34	0	427	31.09
Pleasant Grove/Lindon PD (9 months)	34,381	0	1	3	7	128	752	60	4	955	27.77
Provo PD	113,590	0	37	23	105	498	2,794	154	30	,	32.05
Salem/Woodland Hills PD	5,738	0	1	0	1	46	124	2	0		30.32
Santaquin/Genola PD	6,264	0	1	0	6	22	93	5			20.27
Spanish Fork PD (11 months)	21,868	2	1	3	10	166	757	24	1	964	44.09
Springville PD	22,060	1	4	0	26	188	660	34	0		41.39
Utah CO Major Crimes Task Force*	0	0	0	0	1	3	9	7	0		
UVSC PD	0	0	0	0	1	2	93	0	0	96	

NOTE: The crime totals seen on this page are estimated. Totals for those agencies that did not submit a full 12 months of data were estimated using the formulas seen on Page 19. Totals for those agencies that did submit a full 12 months of data were not changed. Keep in mind that the estimated data is only an estimate, and may not represent that agency's actual crime totals.

ESTIMATED CRIME RATES (con't)

Agency	Population	Homicide	Rape	Robbery	Aggravated Assault	Burglary	Theft	Motor Vehicle Theft	Arson*	Total Index Crime	Estimated Crime Rate per 1,000
Wasatch CO SO	8,774	1	0	0	8	42	97	6	0	154	17.55
Heber City PD	8,073	0	0	0	0	16	13	2	0	31	3.84
TOTAL WASATCH COUNTY	16,847	1	0	0	8	58	110	8	0	185	10.98
Washington CO SO	33,405	0	9	1	52	74	305	40	1	482	14.43
Dixie College PD	0	0	1	0	11	9	150	4	0	175	
Hildale PD	2,110	0	0	0	1	0	2	0	4	7	3.32
Hurricane PD	9,186	0	1	0	4	31	164	19	0	219	23.84
Leeds PD (10 months)	609	0	0	0	0	0	0	0	0	0	0.00
St. George PD	55,301	2	63	1	82	222	1,209	80	17	1,676	30.31
TOTAL WASHINGTON COUNTY	100,611	2	74	2	150	336	1,830	143	22	2,559	25.43
WAYNE CO SO	2,504	0	0	0	6	6	37	1	0	50	19.97
Weber CO SO	32,633	0	4	4	18	206	698	60	8	998	30.58
Harrisville PD (8 months)	3,772	0	0	2	2	23	150	2	0	177	46.92
North Ogden PD	15,549	0	2	0	5	43	247	4	0	301	19.36
Ogden PD	79,915	5	89	93	286	914	3,505	440	25	5,357	67.03
Pleasant View PD	5,829	0	6	0	19	63	261	24	0	373	64.00
Riverdale PD	7,922	0	3	8	8	32	390	35	3	479	60.46
Roy PD	34,030	0	16	6	56	132	682	51	4	947	27.83
South Ogden PD	14,878	0	4	6	3	82	565	27	1	688	46.24
Washington Terrace PD (9 months)	8,849	1	4	0	0	44	241	9	1	301	33.98
WSU PD	0	0	1	0	7	19	104	2	0	133	
TOTAL WEBER COUNTY	203,377	6	129	119	404	1,558	6,843	654	42	9,754	47.96
Highway Patrol	0										
Parks & Recreation	0	0	0	0	2	10	25	8		45	
Wildlife Resources	0			0							
STATE AGENCY TOTAL	0	0	0	0	0	0	0	0	0	0	
STATE TOTAL	2,338,761	47	929	1,102	3,319	14,205	72,538	6,810	323	99,274	42.45

NOTE: The crime totals seen on this page are estimated. Totals for those agencies that did not submit a full 12 months of data were estimated using the formulas seen below. Totals for those agencies that did submit a full 12 months of data were not changed. Keep in mind that the estimated data is only an estimate, and may not represent that agency's actual crime totals.

If an agency submitted 3 or more months of data, but fewer than 12, the estimation is based on the reports that the agency did submit. The total number of crimes for each category (rape, robbery, etc.) is estimated by multiplying the reported number of crimes in that category by 12/N, where N is the number of months for which reports exist. This formula was not used for arson totals, as the arson data is received from the Utah State Fire Marshal. It was not used for homicides, as BCI gathers homicide data from all agencies, regardless of whether or not they submit UCR data.

For agencies that submitted no data at all to BCI, estimated crime rates were based on agencies which are considered to be those in the same population group as the non-submitting agency, and which submitted a full 12 months of data. Thus, if all the fully-submitting agencies in the same population group averaged N number of rapes per 1,000 population, it was estimated that the non-submitting agency in the same population group also had N number of rapes per 1,000 population. The same process was repeated for robbery, aggravated assault, etc. This formula was not used for arson totals, as the arson data is received from the Utah State Fire Marshal. It was not used for homicides, as BCI gathers homicide data from all agencies, regardless of whether or not they submit UCR data.

ARREST DATA BY AGENCY

2002 Arrest Da	ta by Age	ency	
Agency	Adult	Juvenile	Total
Beaver County Sheriff	259	70	329
Minersville PD		Data Submi	tted
TOTAL BEAVER COUNTY	259	70	329
		. •	020
Box Elder County Sheriff	199	23	222
Brigham City PD	233	237	470
Garland PD	No I	Data Submi	tted
Mantua PD	No [Data Submi	tted
Perry PD	71	8	79
Tremonton PD	119	87	206
Willard PD	66	5	71
TOTAL BOX ELDER COUNTY	688	360	1,048
			,
Cache County Sheriff	725	397	1,122
Cache-Rich Drug Task Force*	4	0	4
Logan PD	1,626	912	2,538
North Park PD	183	72	255
Smithfield PD	32	3	35
Utah State University PD	107	14	121
TOTAL CACHE COUNTY	2,677	1,398	4,075
	,	,	,
Carbon County Sheriff	256	16	272
College Of Eastern Utah PD	0	0	0
East Carbon PD	91	35	126
Helper PD	163	14	177
Price PD	497	201	698
Wellington PD	118	12	130
TOTAL CARBON COUNTY	1,125	278	1,403
Daggett County Sheriff	121	7	128
Davis County Sheriff**			
Bountiful PD	434	367	801
Centerville PD	501	104	605
Clearfield PD	717	405	1,122
Clinton PD	226	105	331
Farmington PD	280	195	475
Kaysville PD	308	266	574
Layton PD	1,639	767	2,406
North Salt Lake PD	265	48	313
Sunset PD	369	156	525
Syracuse PD	320	137	457
West Bountiful PD	302	133	435
Woods Cross PD	553	151	704
TOTAL DAVIS COUNTY	5,914	2,834	8,748
Duchagna Count: Chariff	207	0.4	404
Duchesne County Sheriff	387	94	481
Roosevelt PD	784	296	1,080
TOTAL DUCHESNE COUNTY	1,171	390	1,561

2002 Arrest Da	ta by Age	ency	
Agency	Adult		Total
Emery County Sheriff	313	51	364
Garfield County Sheriff	No D	ata Subm	itted
Carriera County Cherm			
Grand County Sheriff	216	26	242
Moab PD	476		606
TOTAL GRAND COUNTY	692		848
Iron County Sheriff	391	48	439
Brian Head Marshal	25		27
Cedar City PD	1,086		
Parowan PD		Data Subm	
Southern Utah University PD	11		19
TOTAL IRON COUNTY	1,513	_	
TOTAL INCIV COCKTT	1,010	000	1,000
Juab County Sheriff	No F	Data Subm	itted
Nephi PD	246		342
TOTAL JUAB COUNTY	246		342
TOTAL GOAD GOOKIT	240	30	UTL
Kane County Sheriff	No F	Data Subm	itted
Big Water Marshal ‡ (3 months)	1 1		1
Kanab PD	233	ŭ	322
TOTAL KANE COUNTY	234		323
TOTAL NAME GOOM!	204	03	323
Millard County Sheriff	362	152	514
minara county cherm	002	102	0.4
Morgan County Sheriff**			
morgan county onerm			
Piute County Sheriff	48	10	58
Trate County Cherm	40		- 00
Rich County Sheriff*	49	18	67
Trion Soundy Sherm	70	10	01
Salt Lake County Sheriff	8,304	1,154	9,458
Alta Marshal		Data Subm	
Granite School District PD	99		
Jordan School District PD		Data Subm	
Midvale PD	1,130		1,672
Murray PD	2,150	472	2,622
Salt Lake City PD	15,379	_	17,223
Salt Lake Comm College PD			
Sandy PD	18 2,167	0 1,641	18 3,808
•			
South Jordan PD	606		950
South Salt Lake PD	1,259	156	1,415
University Of Utah PD	125	8	133
West Jordan PD	2,214	1,106	3,320
West Valley PD	4,489	1,923	6,412
TOTAL SALT LAKE COUNTY Statewide Arrest data continued on no	37,940	10,586	48,526

Statewide Arrest data continued on next page

Adult: an individual 18 years of age or older. Juvenile: an individual 17 years of age or younger.

- The Cache-Rich Drug Task Force covers both Cache and Rich counties. Arrests shown here could have occurred in either county. The Davis County Sheriff's Office and the Morgan County Sheriff's Office are in testing for IBR status. Since they did not submit "Summary Based" data along with their test IBR data, no Summary Based data can be shown for them.

 This agency submitted less than 12 months of data. The total number of months submitted is indicated in parentheses.

ARREST DATA BY AGENCY (con't)

2002 Arrest Da	ata by Age	ncy	
Agency	Adult	Juvenile	Total
San Juan County Sheriff	117	23	140
Blanding PD	173	87	260
Monticello PD	69	37	106
TOTAL SAN JUAN COUNTY	359	147	506
101742 0741 00741 0001111	000		000
Sanpete County Sheriff	91	70	161
Ephraim PD	144	44	188
Fairview PD	No E	Data Submit	ted
Fountain Green PD	No E	Data Submit	ted
Gunnison PD	171	104	275
Moroni PD	No E	Data Submit	ted
Mt. Pleasant PD	71	13	84
TOTAL SANPETE COUNTY	477	231	708
Sevier County Sheriff	287	150	437
Richfield PD	325	182	507
Salina PD	110	69	179
TOTAL SEVIER COUNTY	722	401	1,123
Summit County Sheriff	431	31	462
Kamas PD	No E	Data Submit	ted
Park City PD	348		434
TOTAL SUMMIT COUNTY	779	117	896
Tooele County Sheriff	268	35	303
Grantsville PD	156	87	243
Stockton/Rush Valley PD	4	0	4
Tooele PD	1,101	384	1,485
Wendover PD	115	7	122
TOTAL TOOELE COUNTY	1,644	513	2,157
Uintah County Sheriff	1,102	361	1,463
Naples PD	191	29	220
Vernal PD	841	293	1,134
TOTAL UINTAH COUNTY	2,134	683	2,817
101712 01117111 0001111	2,101	000	2,011
Utah County Sheriff	1,448	265	1,713
Alpine/Highland PD	117	93	210
American Fork PD	857	346	1,203
BYU PD	162	27	189
Lehi PD	417	184	601
Mapleton PD	243	40	283
Orem DPS	2,328	1,037	3,365
Utah County data con't next column	_,,,	.,	-,0

2002 Arrest Data	a by Age	ncy	
Agency	Adult	Juvenile	Total
Payson PD	496	158	654
Pleasant Grove/Lindon PD‡ (9 mos)	397	287	684
Provo PD	3,364	970	4,334
Salem/Woodland Hills PD	151	53	204
Santaquin/Genola PD	126	94	220
Spanish Fork PD‡ (11 months)	717	268	985
Springville PD	678	276	954
UT CO Major Crimes Task Force	561	16	577
Utah Valley State College PD	88	30	118
TOTAL UTAH COUNTY	12,150	4,144	16,294
Wasatch County Sheriff	185	7	192
Heber City PD	191	0	191
TOTAL WASATCH COUNTY	376	7	383
Washington County Sheriff	985	NDS*	985
Dixie College PD	No E	ata Submi	tted
Hildale PD	8	23	31
Hurricane PD	134	18	152
Leeds PD‡ (10 months)	1	3	4
St. George PD	3,587	1,497	5,084
TOTAL WASH. COUNTY	4,715	1,541	6,256
Wayne County Sheriff	46	16	62
Weber County Sheriff	1,127	193	1,320
Harrisville PD‡ (8 months)	157	33	190
North Ogden PD	316	100	416
Ogden PD	6,643	1,830	8,473
Pleasant View PD	678	258	936
Riverdale PD	446	157	603
Roy PD	643	204	847
South Ogden PD	572	180	752
Washington Terrace PD‡ (9 mos)	265	63	328
Weber State University PD	103	16	119
TOTAL WEBER COUNTY	10,950	3,034	13,984
Highway Patrol	9,431	25	9,456
Parks and Recreation	195	34	229
Wildlife Resources	504	38	542
TOTAL STATE AGENCIES	10,130	97	10,227
STATE TOTAL	97,834	27,812	125,646

Utah County data con't next column

Adult: an individual 18 years of age or older. Juvenile: an individual 17 years of age or younger.

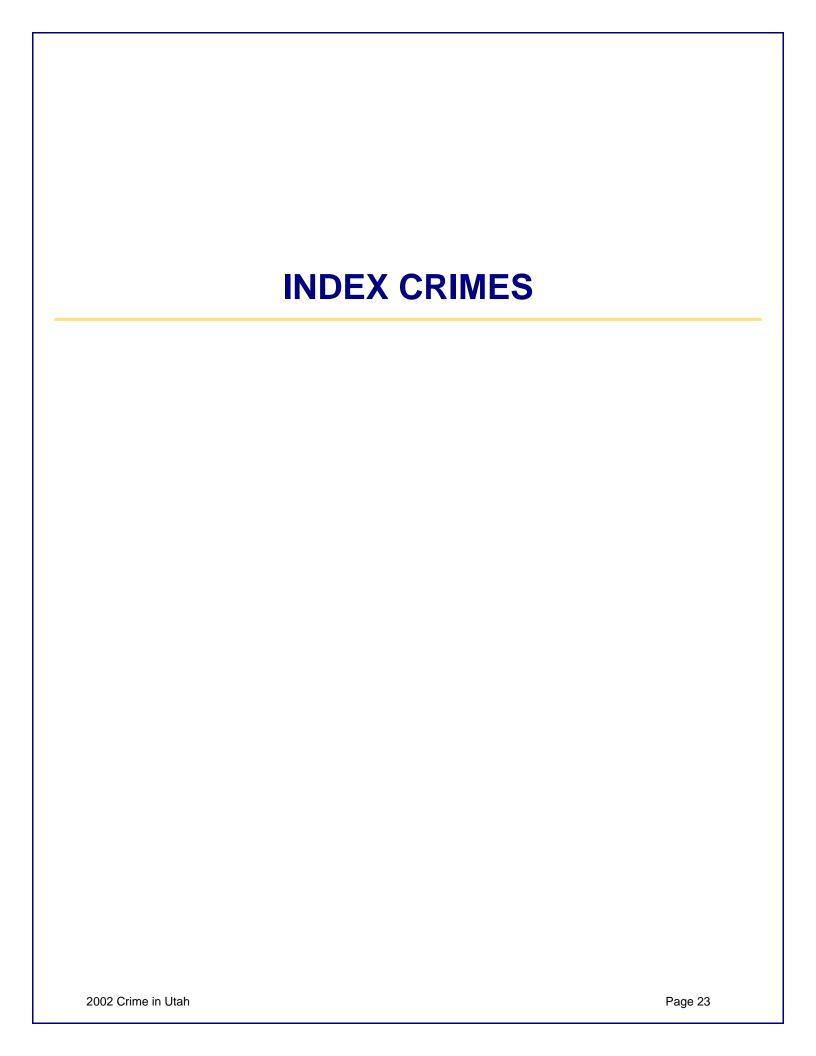
^{*}No Data Submitted - Washington County Sheriff did not submit Juvenile Arrest data

[‡] This agency submitted less than 12 months of data. The total number of months submitted is indicated in parentheses.

ARREST DATA BY OFFENSE

2002 Arrest Da	ta by Offens	е	
Offense	Adult	Juvenile	Total
Murder & Nonnegligent Manslaughter	38	8	46
Manslaughter by Negligence	4	2	6
Forcible Rape	130	74	204
Robbery	222	62	284
Aggravated Assault	855	401	1,256
Burglary	1,017	531	1,548
Larceny/Theft	9,322	6,200	15,522
Motor Vehicle Theft	610	350	960
Simple Assault	7,830	2,093	9,923
Arson	50	105	155
Part 1 Crime Arrests	20,078	9,826	29,904
Forgery and Counterfeiting	1,146	83	1,229
Fraud	815	73	888
Embezzlement	9	7	16
Stolen Property Offenses	666	203	869
Vandalism	1,774	1,503	3,277
Weapons Offenses	958	304	1,262
Prostitution	249	0	249
Sex Offenses (not rape, prostitution)	263	190	453
Drug Sale or Manufacturing Arrests	<u>'</u>		
Sale/Opium	234	2	236
Sale/Marijuana	398	80	478
Sale/Synthetic Narcotics	83	14	97
Sale/Other	293	34	327
Drug Possession Arrests			
Possess/Opium	811	42	853
Possess/Marijuana	4,681	1,089	5,770
Possess/Synthetic Narcotics	387	37	424
Possess/Other	3,093	342	3,435
Gambling - Bookmaking (Horse and Sport)	0	0	0
Gambling - Numbers and Lottery	0	0	0
Gambling - All Other Gambling	10	0	10
Offense Against Family and Children	1,294	38	1,332
D.U.I.	9,617	198	9,815
Liquor Laws	10,986	2,787	13,773
Drunkenness	4,897	133	5,030
Disorderly Conduct	3,729	2,167	5,896
Vagrancy	16	172	188
All Other Offenses	31,347	6,092	37,439
Curfew and Loitering	51,047	1,555	1,555
Run-Aways		841	841
Part 2 Crime Arrests	77,756	17,986	95,742
		•	
STATE TOTAL	97,834	27,812	125,646

Adult: an individual 18 years of age or older **Juvenile**: an individual 17 years of age or younger



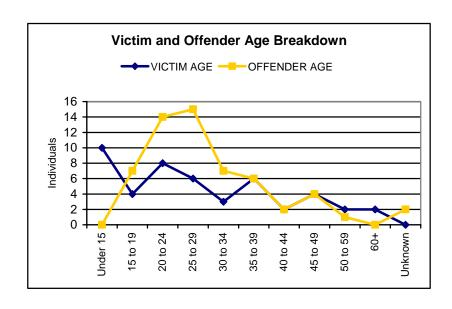
HOMICIDE

HOMICIDE: The willful (non-negligent) killing of one human being by another.

Weapons Used in Homicides							
Weapon	Times Used	% of Total Homicides					
Handgun	19	40.4%					
Personal	8	17.0%					
Other	8	17.0%					
Knife/Cutting Instrument	5	10.6%					
Rifle/Shotgun	4	8.5%					
Strangulation	2	4.3%					
Gun (unspecified)	1	2.1%					
Total	47	100.0%					

■ Handgun 19	17.0%
Personal 8	10.6%
Other 8	17.0%
■ Knife/Cutting Instrument 5	8.5
■ Rifle/Shotgun 4	4.3
■Strangled 2	2.1%
□Gun 1	40.4%
	40.470

Homicides by A	gency
Agency	Homicides
Blanding PD	1
Box Elder County SO	2
Duchesne County SO	1
Kane County SO	1
Layton PD	2
Millard County SO	1
Murray PD	1
Ogden PD	5
Orem DPS	1
Salt Lake City PD	9
Salt Lake County SO	7
Sandy PD	1
Sevier County SO	2
South Jordan PD	2 2
South Salt Lake PD	
Spanish Fork PD	2
Springville PD	
St George PD	2
Wasatch County SO	1
Washington Terrace PD	1
West Jordan PD	1
West Valley PD	2
TOTAL	47



HOMICIDE (con't)

VICTIM			
Sex and Race of Victim	Number	% of Total Victims	
Male			
White	28	59.57%	
Black	0	0.00%	
American Indian or Alaskan Native	1	2.13%	
Asian or Pacific Islander	1	2.13%	
Unknown	1	2.13%	
Total Male	31	65.96%	
Famala			
Female	40	07.000/	
White	13	27.66%	
Black	1	2.13%	
American Indian or Alaskan Native	0	0.00%	
Asian or Pacific Islander	1	2.13%	
Unknown	0	0.00%	
Total Female	15	31.91%	
Unknown Sex/Race	1	2.13%	
Total White	41	87.23%	
Total Black	1	2.13%	
Total American Indian or Alaskan Native	1	2.13%	
Total Asian or Pacific Islander	2	4.26%	
Total Unknown	2	4.26%	
TOTAL	47		
IOIAL	47		

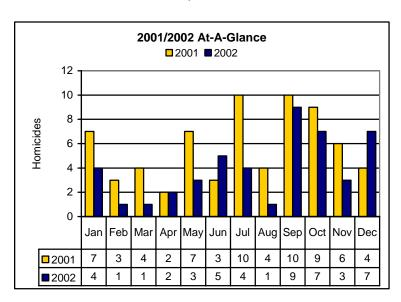
OFFENDER			
Sex and Race of Offender	Number	% of Total Offenders	
Male			
White	36	62.07%	
Black	4	6.90%	
American Indian or Alaskan Native	2	3.45%	
Asian or Pacific Islander	2	3.45%	
Unknown Race	1	1.72%	
Total Male	45	77.59%	
Female			
White	8	13.79%	
Black	0	0.00%	
American Indian or Alaskan Native	1	1.72%	
Asian or Pacific Islander	1	1.72%	
Unknown Race	1	1.72%	
Total Female	11	18.97%	
Unknown Sex/Race	2	3.45%	
Total White	44	75.86%	
Total Black	4	6.90%	
Total American Indian or Alaskan Native	3	5.17%	
Total Asian or Pacific Islander	3	5.17%	
Total Unknown Race	4	6.90%	
TOTAL	58		

HOMICIDE (con't)

NOTE: the following chart outlines the relationship *of the victim to the offender.* i.e., "Wife," indicates that the victim was the wife of the offender.

RELATIONSHIP			
Victim	Number	% of Total Relationships	
Family			
Daughter	4	6.90%	
Husband	2	3.45%	
Son	2	3.45%	
Ex-Wife	2	3.45%	
Brother In Law	2	3.45%	
Common Law Wife	1	1.72%	
Child	1	1.72%	
Wife	1	1.72%	
Cousin	1	1.72%	
Niece	1	1.72%	
Total Family	17	29.31%	
Other Beletienshine			
Other Relationships	00	07.000/	
Acquaintance	22	37.93%	
Stranger	4	6.90%	
Girlfriend	2	3.45%	
Ex-Girlfriend	1	1.72%	
Friend	1	1.72%	
Total Other Relationships	30	51.72%	
Unknown Relationship	11	18.97%	
TOTAL	58	100.00%	

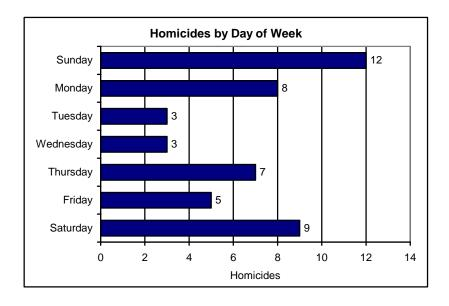
As some homicides involved more than one offender, there are more victim/offender relationships than victims.



HOMICIDE (con't)

		Percent of
11	011	Total
Hour	Offenses	Homicides
0:00	1	2.13%
1:00	4	8.51%
2:00	3	6.38%
3:00	0	0.00%
4:00	4	8.51%
5:00	1	2.13%
6:00	3	6.38%
7:00	4	8.51%
8:00	1	2.13%
9:00	2	4.26%
10:00	1	2.13%
11:00	0	0.00%
12:00	2	4.26%
13:00	2	4.26%
14:00	4	8.51%
15:00	3	6.38%
16:00	1	2.13%
17:00	0	0.00%
18:00	1	2.13%
19:00	2	4.26%
20:00	1	2.13%
21:00	0	0.00%
22:00	1	2.13%
23:00	2	4.26%
Unknown	4	8.51%
Total	47	

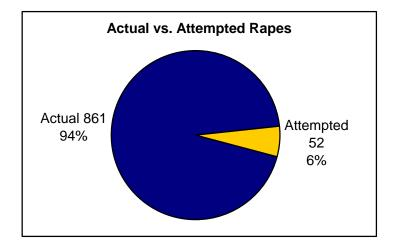
The hour shown, lists the beginning of the hour in which the homicide occurred. i.e., 0:00 indicates all homicides between midnight and 12:59 am. 1:00 indicates all homicides between 1:00 am and 1:59 am., etc.



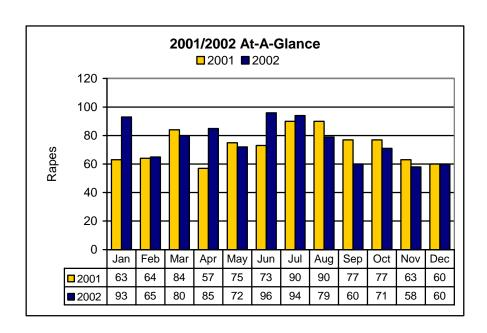
Circumstances	Homicides	% of Total
Domestic Violence	12	25.53%
Argument	7	14.89%
Child Abuse	7	14.89%
Other	5	10.64%
Unknown	5	10.64%
Drug Related	3	6.38%
Gang Related	3	6.38%
Robbery	3	6.38%
Murder-Suicide	1	2.13%
Peace Officer Feloniously Killed	1	2.13%
TOTAL	47	100.00%

RAPE

RAPE: The carnal knowledge of a person forcibly and/or against that person's will; or not forcibly or against the person's will where the victim is incapable of giving consent because of his/her temporary or permanent mental or physical incapacity (or because of his/her youth).

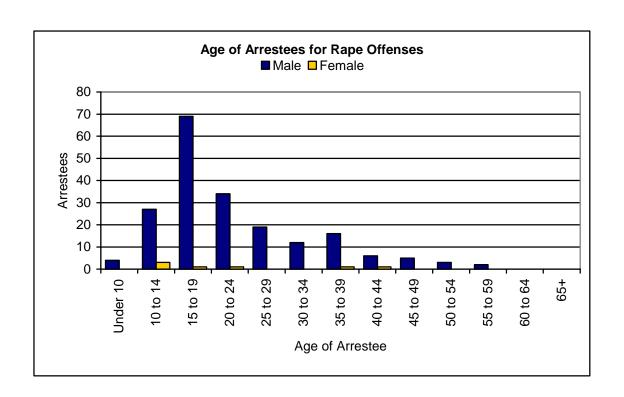


Rape Offenses Cleared 2002		
Offenses	913	
Cleared	282	
Clearance Rate	30.9%	
NOTE: An offense cleared in		
2002 may have occurred in a		
previous vear.		



RAPE – ARRESTEE ANALYSIS

Age and Sex of Arrestees			
Age of Arrestee	Male	Female	Total
Under 10	4	0	4
10 to 14	27	3	30
15 to 19	69	1	70
20 to 24	34	1	35
25 to 29	19	0	19
30 to 34	12	0	12
35 to 39	16	1	17
40 to 44	6	1	7
45 to 49	5	0	5
50 to 54	3	0	3
55 to 59	2	0	2
60 to 64	0	0	0
65+	0	0	0
Total	197	7	204

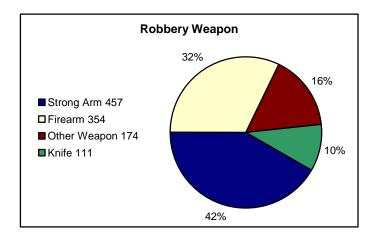


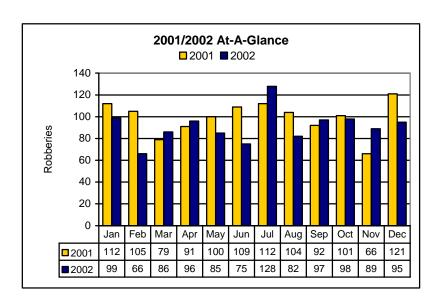
ROBBERY

ROBBERY: The taking, or attempting to take, anything of value under confrontational circumstances from the control, custody, or care of another person by force or threat of force or violence and/or by putting the victim in fear of immediate harm.

Robbery Offenses Cleared – 2002		
Offenses	1,096	
Cleared	237	
Clearance Rate	21.6%	
NOTE: An offense cleared in 2002 may have occurred in a previous year.		

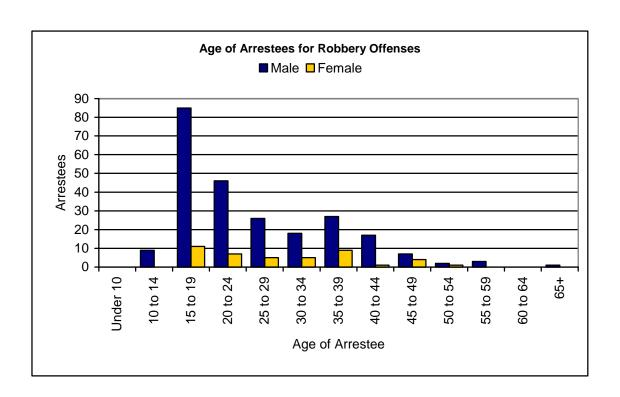
Location of Robbery	Total Offenses	Value Stolen
Service Station	28	\$2,932
Bank	66	\$200,365
Residence	106	\$69,263
Convenience Store	175	\$85,264
Commercial House	197	\$111,597
Miscellaneous	221	\$100,363
Highways, Streets, Alleys	303	\$60,972
TOTAL	1,096	\$630,756





ROBBERY – ARRESTEE ANALYSIS

Age and Sex of Arrestees			
Age of Arrestee	Male	Female	Total
Under 10	0	0	0
10 to 14	9	0	9
15 to 19	85	11	96
20 to 24	46	7	53
25 to 29	26	5	31
30 to 34	18	5	23
35 to 39	27	9	36
40 to 44	17	1	18
45 to 49	7	4	11
50 to 54	2	1	3
55 to 59	3	0	3
60 to 64	0	0	0
65+	1	0	1
Total	241	43	284



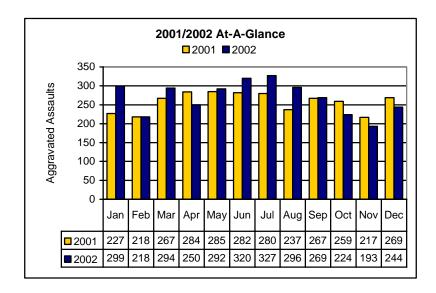
AGGRAVATED ASSAULT

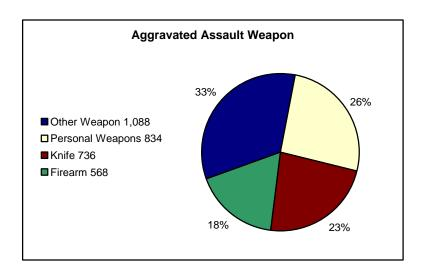
AGGRAVATED ASSAULT: An unlawful attack by one person upon another wherein the offender uses a weapon or displays it in a threatening manner, or the victim suffers obvious severe or aggravated bodily injury involving apparent broken bones, loss of teeth, possible internal injury, severe laceration, or loss of consciousness.

Aggravated vs. Simple Assaults		
Aggravated Assaults	3,226	
Simple Assaults	23,797	
Total Assaults	27,023	

Note: Simple Assaults are not considered an "Index Crime"

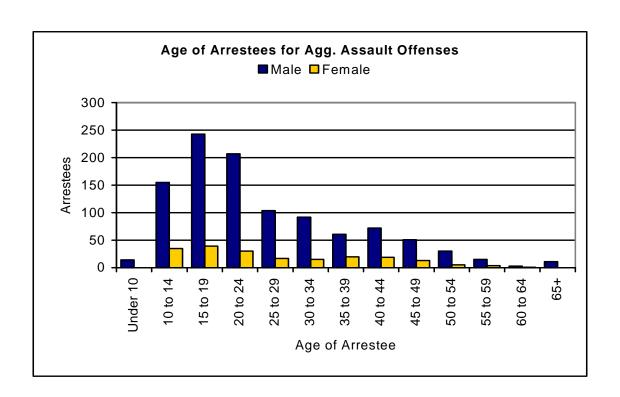
Aggravated Assault Offenses Cleared - 2002		
Offenses	3,226	
Cleared	1,447	
Clearance Rate 44.89		
NOTE: An offense cleared in 2002 may have occurred in a previous year.		





AGGRAVATED ASSAULT – ARRESTEE ANALYSIS

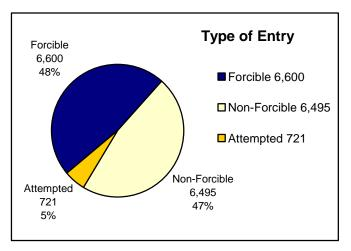
Age and Sex of Arrestees			
Age of Arrestee	Male	Female	Total
Under 10	14	0	14
10 to 14	155	35	190
15 to 19	243	39	282
20 to 24	207	30	237
25 to 29	104	17	121
30 to 34	92	15	107
35 to 39	61	20	81
40 to 44	72	19	91
45 to 49	51	13	64
50 to 54	30	5	35
55 to 59	15	4	19
60 to 64	3	1	4
65+	11	0	11
Total	1,058	198	1,256

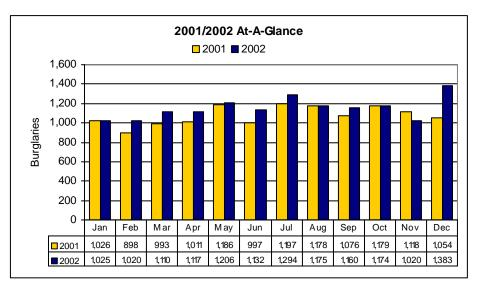


BURGLARY

BURGLARY: The unlawful entry into a building or other structure with the intent to commit a felony or a theft.

Burglary Offenses Cleared – 2002					
Offenses	13,816				
Cleared 1,517					
Clearance Rate 11.0%					
NOTE: An offense cleared in 2002 may have occurred in a previous year.					

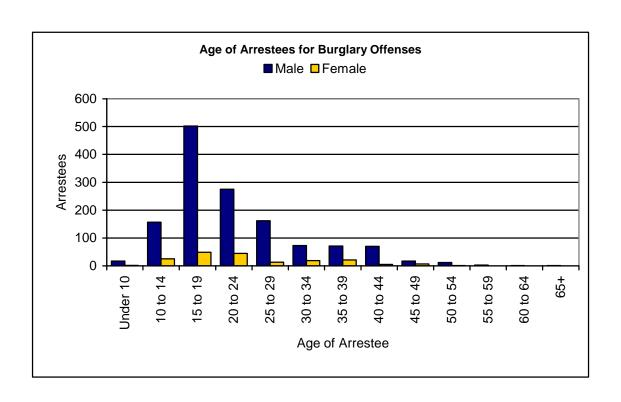




Premises and Time of Day	Offenses	Value Stolen
Residence		
Residence - Day	4,209	5,675,845
Residence - Night	3,027	3,179,496
Residence - Unknown	873	1,382,614
Residence Total	8,109	\$10,237,955
Non-Residence		
Non-Residence - Day	2,374	4,543,593
Non-Residence - Night	2,492	2,860,230
Non-Residence - Unknown	841	925,057
Non-Residence Total	5,707	\$8,328,880
GRAND TOTAL	13,816	\$18,566,835

BURGLARY – ARRESTEE ANALYSIS

Age and Sex of Arrestees					
Age of Arrestee	Male	Female	Total		
Under 10	17	2	19		
10 to 14	157	25	182		
15 to 19	502	49	551		
20 to 24	275	45	320		
25 to 29	162	13	175		
30 to 34	73	19	92		
35 to 39	71	21	92		
40 to 44	70	5	75		
45 to 49	17	7	24		
50 to 54	12	1	13		
55 to 59	3	0	3		
60 to 64	1	0	1		
65+	1	0	1		
Total	1,361	187	1,548		

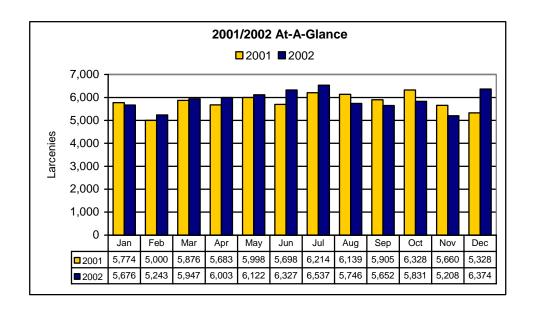


LARCENY/THEFT

LARCENY/THEFT: The unlawful taking, carrying, leading, or riding away of property from the possession, or constructive possession, of another person.

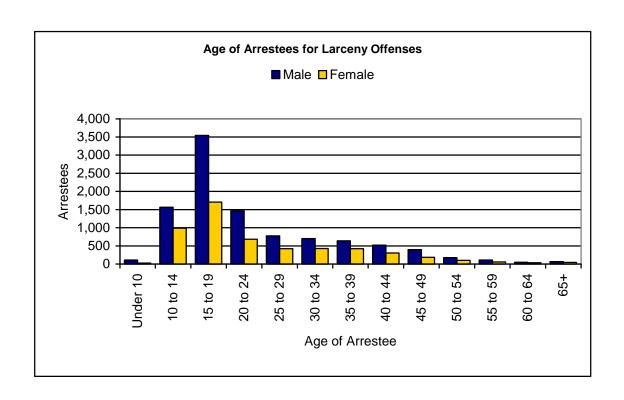
Larceny/Theft Offenses Cleared - 2002				
Offenses	70,666			
Cleared 14,053				
Clearance Rate 19.9%				
NOTE: An offense cleared in 2002 may have occurred in a previous year				

Larceny Type	Offenses	Values
Pocket Picking	124	\$15,779
Coin Machines	491	\$133,098
Purse Snatching	653	\$213,454
Bicycles	2,782	\$976,640
Vehicle Parts & Accessories	4,124	\$807,912
From Buildings	6,427	\$5,405,133
Shoplifting	12,594	\$2,182,598
All Other	21,597	\$13,713,774
From Motor Vehicles	21,874	\$11,679,767
TOTAL	70,666	\$35,128,155



LARCENY/THEFT – ARRESTEE ANALYSIS

Age and Sex of Arrestees					
Age of Arrestee	Male	Female	Total		
Under 10	110	28	138		
10 to 14	1,565	987	2,552		
15 to 19	3,542	1,706	5,248		
20 to 24	1,469	684	2,153		
25 to 29	776	423	1,199		
30 to 34	702	429	1,131		
35 to 39	640	421	1,061		
40 to 44	518	306	824		
45 to 49	395	184	579		
50 to 54	176	102	278		
55 to 59	108	59	167		
60 to 64	49	37	86		
65+	64	42	106		
Total	10,114	5,408	15,522		



MOTOR VEHICLE THEFT

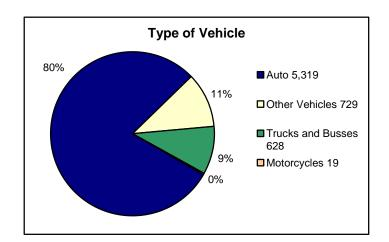
MOTOR VEHICLE THEFT: The theft of a Motor Vehicle.

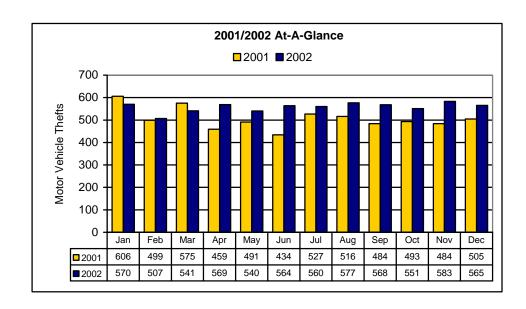
A Motor Vehicle is defined as: "A self-propelled vehicle that runs on land surface and not on rails."

Motor Vehicle Theft Offenses Cleared – 2002			
Offenses	6,695		
Cleared 96			
Clearance Rate 14.5%			
NOTE: An offense cleared in 2002 may have occurred in a previous year			

Value of Motor Vehicles Stolen and Recovered – 2002					
Stolen	\$34,037,611				
Recovered \$17,109,70					
Percent Recovered 50.3%					
NOTE: An vehicle recovered in 2002 may					

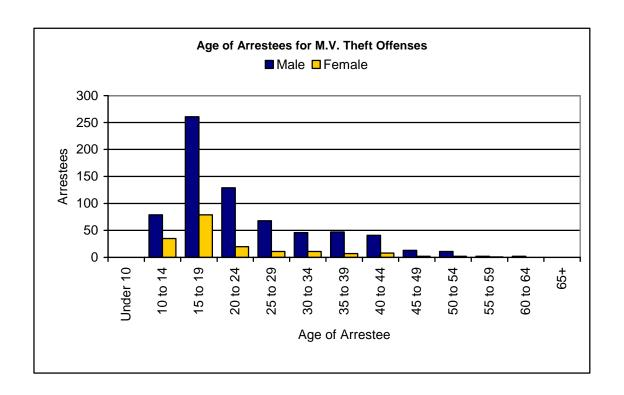
have been stolen in a previous year





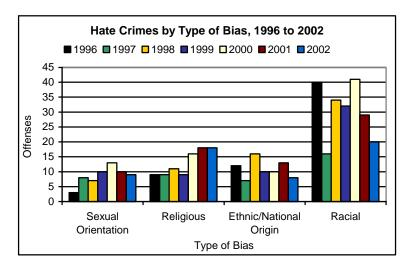
MOTOR VEHICLE THEFT – ARRESTEE ANALYSIS

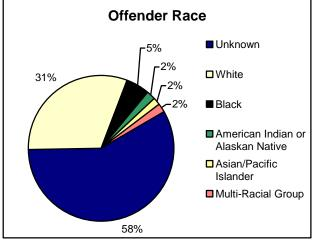
Age and Sex of Arrestees						
Age of Arrestee	Male	Female	Total			
Under 10	0	0	0			
10 to 14	79	35	114			
15 to 19	261	79	340			
20 to 24	129	20	149			
25 to 29	68	11	79			
30 to 34	46	11	57			
35 to 39	47	7	54			
40 to 44	41	8	49			
45 to 49	13	2	15			
50 to 54	11	2	13			
55 to 59	2	1	3 2			
60 to 64	2	0	2			
65+	0	0	0			
Total	699	176	875			



HATE CRIMES

HATE CRIME: A criminal offense committed against a person or property which is motivated, in whole or in part, by the offender's bias against a race, religion, ethnic/national origin group, or sexual orientation group.



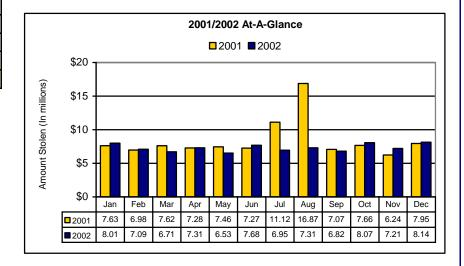


Hate Crimes by Agency and Offense										
Agency	Aggravated Assault	Burglary	Counterfeiting/ Forgery	Destruction/ Damage/ Vandalism of Property	Intimidation	Simple Assault	Stolen Property Offenses	Theft	Weapon Law Offenses	Total
BYU PD	0	0	0	1	0	0	0	0	0	1
Layton PD	0	0	0	1	0	1	0	0	0	2
Logan PD	0	0	0	0	0	0	0	1	0	1
Provo PD	0	0	0	1	0	2	1	0	1	5
Salt Lake City PD	1	0	0	4	7	5	0	0	0	17
Sandy PD	0	0	0	0	7	0	0	0	0	7
South Jordan PD	0	1	0	0	0	0	0	1	0	2
South Ogden PD	0	0	0	1	0	0	0	0	0	1
Spanish Fork PD	0	0	0	2	0	0	0	0	0	2
Springville PD	0	0	0	0	1	1	0	0	0	2
Tooele PD	0	0	0	0	0	1	0	0	0	1
Uintah County Sheriff	0	0	0	1	0	0	0	0	0	1
University Of Utah PD	0	0	0	1	0	0	0	1	0	2
Washington County Sheriff	0	0	0	0	0	1	0	0	0	1
Weber County Sheriff	0	0	0	0	0	1	0	0	0	1
West Jordan PD	0	0	1	0	0	0	0	0	0	1
West Valley PD	0	0	0	3	3	2	0	0	0	8
Grand Total	1	1	1	15	18	14	1	3	1	55

PROPERTY STOLEN AND RECOVERED

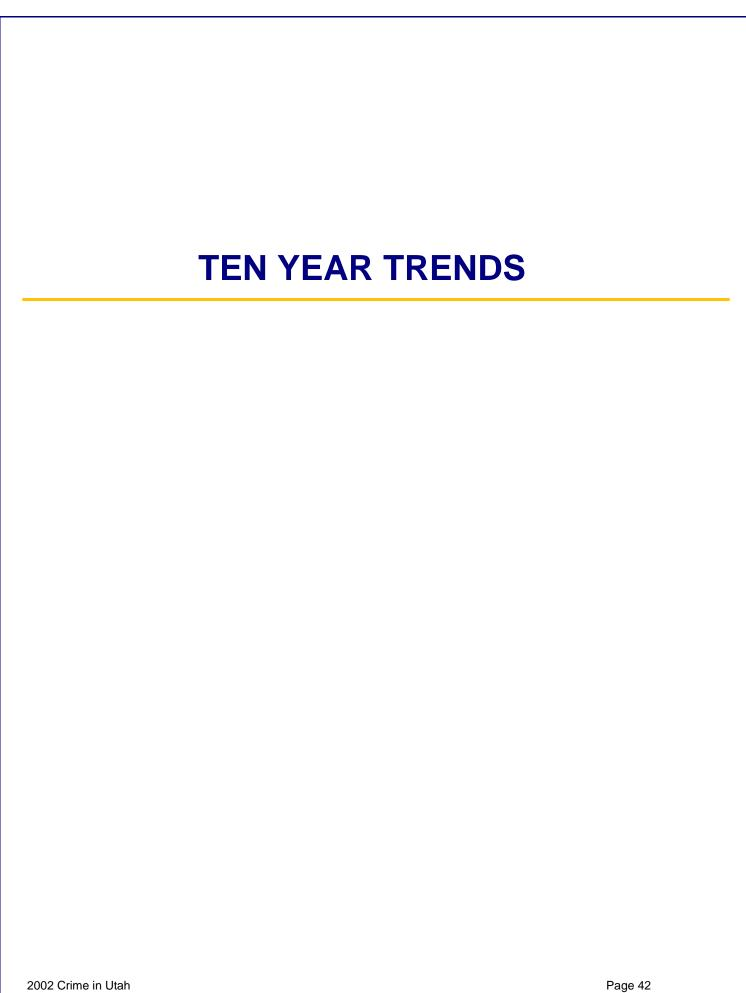
Dollar Amount Stolen by Month						
Month	2001 20					
January	\$7,625,249	\$8,006,407				
February	\$6,975,571	\$7,087,850				
March	\$7,617,852	\$6,712,861				
April	\$7,280,230	\$7,308,749				
May	\$7,464,248	\$6,534,446				
June	\$7,274,264	\$7,683,547				
July	\$11,118,157	\$6,946,638				
August	\$16,869,166	\$7,307,338				
September	\$7,068,384	\$6,817,788				
October	\$7,660,453	\$8,074,601				
November	\$6,242,918	\$7,210,122				
December	\$7,946,374	\$8,144,205				
TOTAL	\$101,142,866	\$87,834,552				

Recovery Rate for Stolen Property			
Stolen	\$87,834,552		
Recovered	\$24,520,653		
Recovery Rate	27.9%		

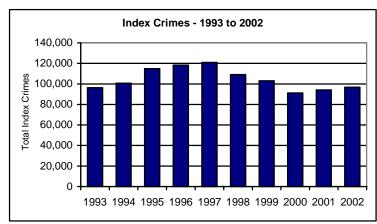


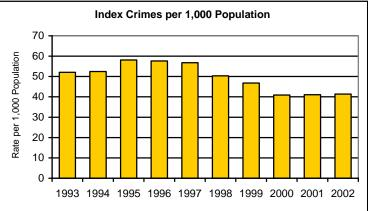
Type and Value (of Property St	tolen – 2002	
Property Category	Stolen	Recovered	Recovery Rate
Livestock	\$227,576	\$96,558	42.4%
Consumable Goods	\$451,448	\$66,008	14.6%
Firearms	\$581,664	\$69,007	11.9%
Household Goods	\$1,229,735	\$129,145	10.5%
Clothing and Furs	\$2,346,412	\$171,772	7.3%
Office Equipment	\$4,483,056	\$222,835	5.0%
Jewelry and Precious Metals	\$5,229,358	\$275,099	5.3%
Currency, Notes, Etc.	\$6,593,547	\$771,399	11.7%
Televisions, Radios, Stereos,	\$7,638,504	\$307,560	4.0%
Miscellaneous	\$25,015,641	\$5,301,563	21.2%
Locally Stolen Motor Vehicles	\$34,037,611	\$17,109,707	50.3%
TOTAL	\$87,834,552	\$24,520,653	27.9%

^{*}The above totals do not include the 2002 property totals for the Juab County Sheriff's Office. A technical problem prevented their totals from being reported.

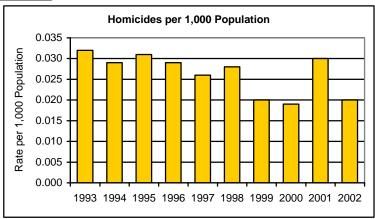


TEN YEAR TRENDS - INDEX CRIMES AND HOMICIDE

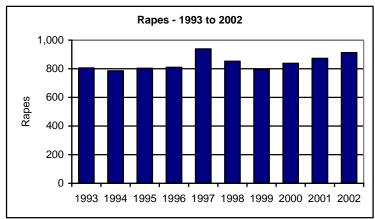


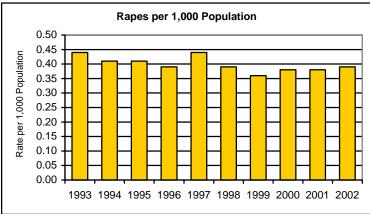


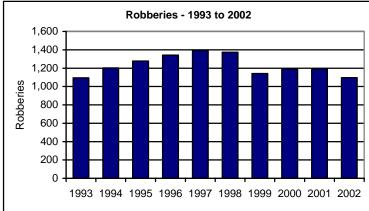


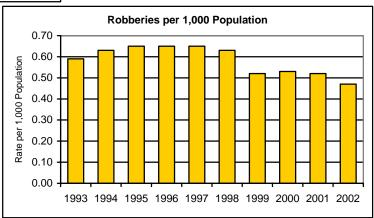


TEN YEAR TREND - RAPE AND ROBBERY

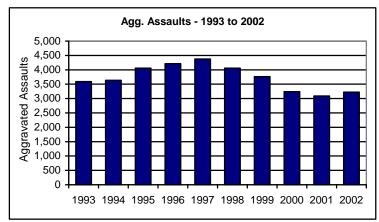


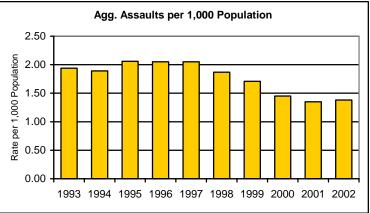


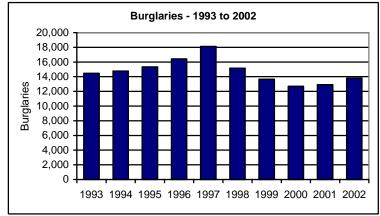


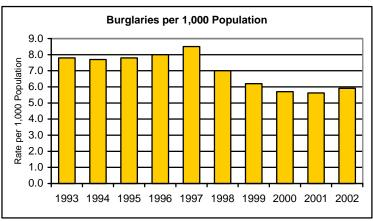


TEN YEAR TREND - AGGRAVATED ASSAULT AND BURGLARY

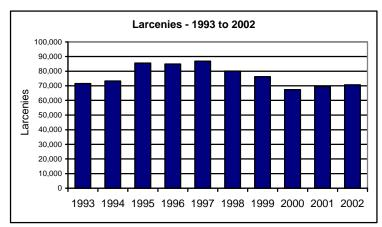


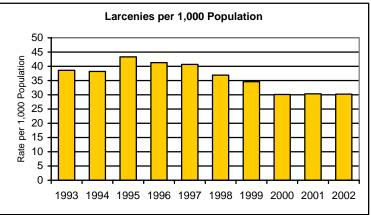


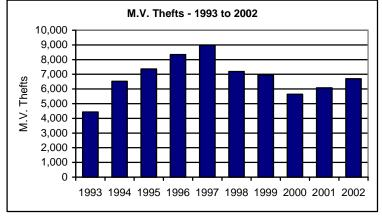


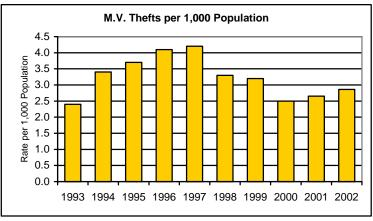


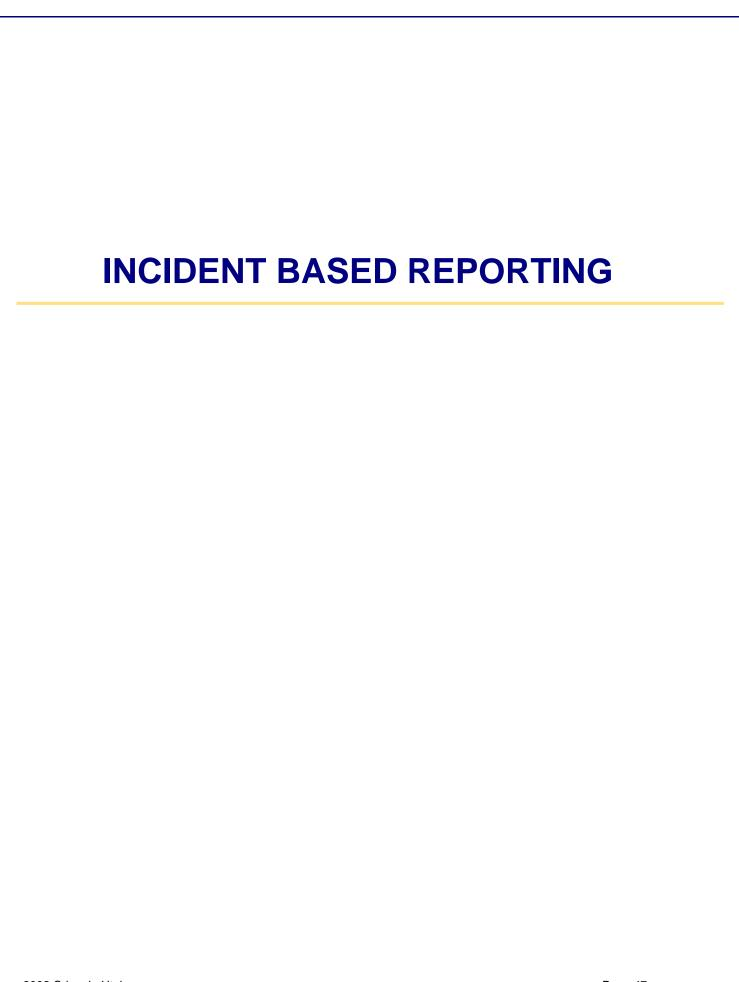
TEN YEAR TREND - LARCENY AND MOTOR VEHICLE THEFT











INCIDENT BASED REPORTING

Growing numbers of Utah law enforcement agencies are participating in the Incident Based Reporting program (IBR), taking advantage of computer technology and the more detailed data base captured by an incident based system. As more agencies submit IBR data, it will become a powerful law enforcement tool, providing more detailed, meaningful, and timely information about criminal activities than has been available in the past. In 2002, 72.7% of the Utah population was accounted for by IBR submitting agencies.

Because IBR collects details about the offenses, victims, offenders, property, and arrests involved in each crime incident, it is possible to analyze various aspects of the crime which is occurring in our society, and provide law enforcement administrators, elected officials, and other planners and policy makers with the precise information they need.

The BCI staff recognizes the work and energy that goes into converting to a new reporting system, and we extend our gratitude to the following agencies who have realized the potential of IBR and have committed their resources to its success:

Agency	Months Submitted
Alpine/Highland PD	12
BYU PD	12
Cache-Rich Drug Task Force	12
Carbon County Sheriff	12
Centerville PD	12
Clearfield PD	12
Clinton PD	12
Davis County Sheriff*	12
Duchesne County Sheriff	12
East Carbon PD	12
Farmington PD	12
Grantsville PD	12
Harrisville PD	8
Heber City PD	12
Helper PD	12
Kaysville PD	12
Layton PD	12
Logan PD	12
Midvale PD	12
Morgan County Sheriff*	12
Murray PD	12
Naples PD	12
North Salt Lake PD	12
Ogden PD*	2
Payson PD	12
Pleasant Grove/Lindon PD	9
Price PD	12
Provo PD	12
Riverdale PD	12

Agency	Months Submitted
Roosevelt PD	12
Roy PD	12
Salt Lake City PD	12
Salt Lake Community College PD	12
Salt Lake County Sheriff	12
Sandy PD	12
South Jordan PD	12
South Ogden PD	12
South Salt Lake PD	12
Southern Utah University PD	12
Spanish Fork PD	11
St. George PD	12
Sunset PD	12
Syracuse PD	12
Tooele County Sheriff	12
Tooele PD	12
Tremonton PD	12
Uintah County Sheriff	12
University Of Utah PD	12
Utah County Major Crimes Strike Force	12
Vernal PD	12
Wasatch County Sheriff	12
Washington County Sheriff	12
Washington Terrace PD**	9
Weber County Sheriff	12
Wellington PD	12
West Jordan PD	12
West Valley PD	12
Woods Cross PD	12

^{*}These agencies are in the process of becoming IBR certified, which requires an error rate of 4% or less over a consecutive four month period.

^{**}The Washington Terrace PD was dissolved in October 2002. After this date law enforcement for the city of Washington Terrace was handled by the Weber County Sheriff's Office.

IBR OFFENSES BY AGENCY

Agency Alpine/Highland PD BYU PD Cache-Rich Drug Task Force Carbon County Sheriff Centerville PD All Clearfield PD Clinton PD All Davis County Sheriff Duchesne County Sheriff East Carbon PD Arrington	## Homicide Homicide	0 0 3 7 0 1 2 3 0 2 1 0 0 0 0 1 64 3 6 1 1 2 2	8 3 0 15 7 47 15 19 5 6 25 13 3 2 4 19 88 50 38 6 77 2 2 2 8 6 6 1 9 1 1 1 1 1 1 1 1 1 1 1 1 1	0 0 0 2 2 0 0 0 0 0 0 0 0 0 0 0 0 0 0 0	57 10 6 47 146 214 49 247 119 27 102 46 54 0 82 60 274 229 445 31 211 37 67 221	Gambling	0 0 0 0 0 1 0 2 2 2 0 0 1 1 0 0 0 1 1 0 0 0 0	Pros-	Meabout Meabou
Alpine/Highland PD	0 0 0 0 0 0 0 0 0 0 0 0 0 0 0 0 0 0 0	0 0 0 3 7 0 1 2 3 0 0 2 1 0 0 0 1 64 3 6 1 2 2 2	8 3 0 15 7 47 15 19 5 6 25 13 3 2 4 19 88 50 38 6 77 2 2 2 8 6 6 1 9 1 1 1 1 1 1 1 1 1 1 1 1 1	1 0 0 0 0 0 0 0 0 0 0 0 0 0 0 0 0 0 0 0	57 10 6 47 146 214 49 247 119 27 102 46 54 0 82 60 274 229 445 31 211	0 0 0 0 0 0 0 0 0 0 0 0 0 0	0 0 0 0 1 1 0 2 2 2 2 2 0 0 1 1 0 0 0 1 1 0 0 0 1 1 0 0 0 0	0 0 0 0 0 0 0 0 0 0 0 0 0 0 0 0 0 0 0	3 2 0 3 15 27 10 22 16 3 14 7 3 0 3 3 47 58 49
BYU PD 21 Cache-Rich Drug Task Force 0 Carbon County Sheriff 81 Centerville PD 84 Clearfield PD 288 Clinton PD 41 Davis County Sheriff 65 Duchesne County Sheriff 83 East Carbon PD 47 Farmington PD 73 Grantsville PD 61 Harrisville PD 10 Heber City PD 1 Helper PD 25 Kaysville PD 82 Layton PD 701 Logan PD 210 Morgan County Sheriff 17 Murray PD 688 Naples PD 9 North Salt Lake PD 74 Ogden PD 321 Payson PD 51 Pleasant Grove/Lindon PD 107 Price PD 137 Provo PD 856 Riverdale PD 76 Roosevelt PD 136 Roy PD 242	0 0 0 0 0 0 0 0 0 0 0 0 0 0 0 0 0 0 0	0 0 3 7 0 1 2 3 0 2 1 0 0 0 0 1 64 3 6 1 1 2 2 2	3 0 15 7 47 15 19 5 6 25 13 3 2 4 19 88 50 38 6 77 2 2 2 8	0 0 0 2 2 0 0 0 0 0 0 0 0 0 0 0 0 0 0 0	10 6 47 146 214 49 247 119 27 102 46 54 0 82 60 274 229 445 31 211		0 0 0 0 1 1 0 2 2 2 2 2 0 0 1 1 0 0 0 1 1 0 0 0 0	0 0 0 0 0 0 0 0 0 0 0 0 0 0 0 0 0 0 0	2 0 3 15 27 10 22 16 3 14 7 3 0 3 3 47 58 49 3 23
Cache-Rich Drug Task Force 0 Carbon County Sheriff 81 Centerville PD 84 Clearfield PD 288 Clinton PD 41 Davis County Sheriff 65 Duchesne County Sheriff 83 East Carbon PD 47 Farmington PD 73 Grantsville PD 61 Harrisville PD 10 Heber City PD 1 Helper PD 25 Kaysville PD 82 Layton PD 701 Logan PD 210 Midvale PD 602 Morgan County Sheriff 17 Murray PD 688 Naples PD 9 North Salt Lake PD 74 Ogden PD 321 Payson PD 51 Pleasant Grove/Lindon PD 107 Price PD 137 Provo PD 856 Riverdale PD 76 Rosevelt PD 136 Roy PD 242 <td>0 0 0 0 0 0 0 0 0 0 0 0 0 0 0 0 0 0 0</td> <td>0 3 7 0 1 2 3 0 0 2 1 0 0 0 0 1 64 3 6 1 2 2 2 1 1 3 3 6 1 1 1 2 1 1 1 1 2 1 1 1 1 1 1 1 1 1 1</td> <td>0 15 7 47 15 19 5 6 25 13 3 2 4 19 88 50 38 6 77 2 2 12 28 6</td> <td>0 2 2 0 0 0 0 0 0 0 0 0 0 0 0 0 0 0 0 0</td> <td>6 47 146 214 49 247 119 27 102 46 54 0 82 60 274 229 445 31 211 37 67</td> <td>0 0 0 0 0 0 0 0 0 0</td> <td>0 0 0 1 1 0 2 2 2 2 0 0 1 1 0 0 0 1 1 0 0 0 0</td> <td>0 0 0 0 0 0 0 0 0 0 0 0 0 0 0 0 0 0 0</td> <td>0 3 15 27 10 22 16 3 14 7 3 0 3 3 47 58 49 3 23</td>	0 0 0 0 0 0 0 0 0 0 0 0 0 0 0 0 0 0 0	0 3 7 0 1 2 3 0 0 2 1 0 0 0 0 1 64 3 6 1 2 2 2 1 1 3 3 6 1 1 1 2 1 1 1 1 2 1 1 1 1 1 1 1 1 1 1	0 15 7 47 15 19 5 6 25 13 3 2 4 19 88 50 38 6 77 2 2 12 28 6	0 2 2 0 0 0 0 0 0 0 0 0 0 0 0 0 0 0 0 0	6 47 146 214 49 247 119 27 102 46 54 0 82 60 274 229 445 31 211 37 67	0 0 0 0 0 0 0 0 0 0	0 0 0 1 1 0 2 2 2 2 0 0 1 1 0 0 0 1 1 0 0 0 0	0 0 0 0 0 0 0 0 0 0 0 0 0 0 0 0 0 0 0	0 3 15 27 10 22 16 3 14 7 3 0 3 3 47 58 49 3 23
Carbon County Sheriff 81 Centerville PD 84 Clearfield PD 288 Clinton PD 41 Davis County Sheriff 65 Duchesne County Sheriff 83 East Carbon PD 47 Farmington PD 73 Grantsville PD 61 Harrisville PD 10 Heber City PD 1 Helper PD 25 Kaysville PD 82 Layton PD 701 Logan PD 210 Midvale PD 602 Morgan County Sheriff 17 Murray PD 688 Naples PD 9 North Salt Lake PD 74 Ogden PD 321 Payson PD 51 Pleasant Grove/Lindon PD 107 Price PD 137 Provo PD 856 Riverdale PD 76 Roosevelt PD 136 Roy PD 242 Salt Lake City PD 4,530	0 0 0 0 0 0 0 0 0 0 0 0 0 0 0 0 0 0 0	3 7 0 1 2 3 0 2 1 0 0 0 0 1 64 3 6 1 2 2 2 1 1 3 3 6	15 7 47 15 19 5 6 25 13 3 2 4 19 88 50 38 6 77 2 2 12 28	2 2 0 0 0 0 0 1 0 0 0 0 0 1 1 1 1 1 0	47 146 214 49 247 119 27 102 46 54 0 82 60 274 229 445 31 211 37 67	0 0 0 0 0 0 0 0 0 0	0 1 0 2 2 2 2 0 0 1 1 0 0 1 1 0 0 1 1 0 0	0 0 0 0 0 0 0 0 0 0 0 0 0 0 0 0 0 0 0	3 15 27 10 22 16 3 14 7 3 0 3 3 47 58 49 3 23
Centerville PD 84 Clearfield PD 288 Clinton PD 41 Davis County Sheriff 65 Duchesne County Sheriff 83 East Carbon PD 47 Farmington PD 73 Grantsville PD 61 Harrisville PD 10 Heber City PD 1 Helper PD 25 Kaysville PD 82 Layton PD 701 Logan PD 210 Midvale PD 602 Morgan County Sheriff 17 Murray PD 688 Naples PD 9 North Salt Lake PD 74 Ogden PD 321 Payson PD 51 Pleasant Grove/Lindon PD 107 Price PD 137 Provo PD 856 Riverdale PD 76 Roosevelt PD 136 Roy PD 242 Salt Lake City PD 4,530 Salt Lake County Sheriff 2,527 <	1 0 0 0 0 1 1 0 0 0 0 0 0 0 1 1 0 0 0 0	7 0 1 2 3 0 2 1 0 0 0 0 1 64 3 6 1 2 2 2 1 1 3 4 1	7 47 47 15 19 5 6 25 13 3 2 4 19 88 50 38 6 77 2 12 28 6	2 0 0 0 0 0 0 1 0 0 0 0 0 1 1 1 1 1 0	146 214 49 247 119 27 102 46 54 0 82 60 274 229 445 31 211 37 67	0 0 0 0 0 0 0 0	1 0 2 2 2 0 0 1 0 0 0 1 1 0 0 1 0 0 1 0 0 0 0	0 0 0 0 0 0 0 0 0 0 0 0 0 0 0 0 0 0 0	15 27 10 22 16 3 14 7 3 0 3 3 47 58 49 3 23
Clearfield PD 288 Clinton PD 41 Davis County Sheriff 65 Duchesne County Sheriff 83 East Carbon PD 47 Farmington PD 73 Grantsville PD 61 Harrisville PD 10 Heber City PD 1 Helper PD 25 Kaysville PD 82 Layton PD 701 Logan PD 210 Midvale PD 602 Morgan County Sheriff 17 Murray PD 688 Naples PD 9 North Salt Lake PD 74 Ogden PD 321 Payson PD 51 Pleasant Grove/Lindon PD 107 Price PD 137 Provo PD 856 Riverdale PD 76 Roosevelt PD 136 Roy PD 242 Salt Lake City PD 4,530 Salt Lake Community College PD 9 Salt Lake County Sheriff 2	0 0 0 0 1 0 0 0 0 0 0 0 0 0 0 0 0 0 0 0	0 1 2 3 0 2 1 0 0 0 0 1 64 3 6 1 2 2 2 1 1	47 15 19 5 6 25 13 3 2 4 19 88 50 38 6 77 2 2 12 28	0 0 0 0 0 0 0 0 0 0 0 1 1 1 1 1 0 0 0 0	214 49 247 119 27 102 46 54 0 82 60 274 229 445 31 211 37 67 221	0 0 0 0 0 0 0 0 0	2 2 2 0 0 1 0 0 1 1 0 0 1 1 0 0 1 1 0 0 0 1 0	0 0 0 0 0 0 0 0 0 0 0 0 0 0 0 0 0 0 0	27 10 22 16 3 3 14 7 3 0 0 3 3 3 3 47 58 49 3 23
Clinton PD 41 Davis County Sheriff 65 Duchesne County Sheriff 83 East Carbon PD 47 Farmington PD 73 Grantsville PD 61 Harrisville PD 10 Heber City PD 1 Helper PD 25 Kaysville PD 82 Layton PD 701 Logan PD 210 Midvale PD 602 Morgan County Sheriff 17 Murray PD 688 Naples PD 9 North Salt Lake PD 74 Ogden PD 321 Payson PD 51 Pleasant Grove/Lindon PD 107 Price PD 137 Provo PD 856 Riverdale PD 76 Roosevelt PD 136 Roosevelt PD 136 Salt Lake City PD 4,530 Salt Lake County Sheriff 2,527 Sandy PD 957 South Jordan PD 221	0 0 0 0 0 1 1 0 0 0 0 0 0 1 1 0 0 0 0 0	1 2 3 0 2 1 0 0 0 0 1 64 3 6 1 2 2 2 1 3	15 19 5 6 25 13 3 2 4 19 88 50 38 6 77 2 12 28 6	0 0 0 0 0 1 0 0 0 0 0 1 1 1 1 0 0 0 0 0	49 247 119 27 102 46 54 0 82 60 274 229 445 31 211 37 67	0 0 0 0 0 0 0 0	2 2 2 0 0 1 0 0 1 1 0 0 1 1 0 0 1 1 0 0 0 1 0	0 0 0 0 0 0 0 0 0 0 0 0 0 0 0 0 0 0 0	10 22 16 3 14 7 3 0 0 3 3 3 47 58 49 3 23
Davis County Sheriff 65 Duchesne County Sheriff 83 East Carbon PD 47 Farmington PD 73 Grantsville PD 61 Harrisville PD 10 Heber City PD 1 Helper PD 25 Kaysville PD 82 Layton PD 701 Logan PD 602 Morgan County Sheriff 17 Murray PD 688 Naples PD 9 North Salt Lake PD 74 Ogden PD 321 Payson PD 51 Pleasant Grove/Lindon PD 107 Price PD 137 Provo PD 856 Riverdale PD 76 Roosevelt PD 136 Roy PD 242 Salt Lake City PD 4,530 Salt Lake Community College PD 9 Salt Lake County Sheriff 2,527 Sandy PD 957 South Jordan PD 221 South Ogden PD	0 1 0 0 0 0 0 0 0 0 0 1 1 0 0 0 0 0 0 0	2 3 0 2 1 0 0 0 1 64 3 6 1 2 2 2 1 3	19 5 6 25 13 3 2 4 19 88 50 38 6 77 2 12 28 6	0 0 0 0 0 0 0 0 0 1 1 1 1 0 0 0 0 0 0 0	247 119 27 102 46 54 0 82 60 274 229 445 31 211 37 67	0 0 0 0 0 0 0 0	2 2 0 2 0 1 0 0 1 1 1 0 0 1 1 0 0 1 1 0 0 0 1 0	0 0 0 0 0 0 0 0 0 0 0 0 0	22 16 3 14 7 3 0 3 3 47 58 49 3 23
Duchesne County Sheriff 83 East Carbon PD 47 Farmington PD 73 Grantsville PD 61 Harrisville PD 10 Heber City PD 1 Helper PD 25 Kaysville PD 82 Layton PD 701 Logan PD 602 Morgan County Sheriff 17 Murray PD 688 Naples PD 9 North Salt Lake PD 74 Ogden PD 321 Payson PD 51 Pleasant Grove/Lindon PD 107 Price PD 137 Provo PD 856 Riverdale PD 76 Roosevelt PD 136 Roy PD 242 Salt Lake City PD 4,530 Salt Lake County Sheriff 2,527 Sandy PD 957 South Jordan PD 221 South Ogden PD 123 South Salt Lake PD 453 Southern Utah University PD	1 0 0 0 0 0 0 0 0 0 1 1 0 0 0 1 1 0	3 0 2 1 0 0 0 1 64 3 6 1 2 2 2 1 3	5 6 25 13 3 2 4 19 88 50 38 6 77 2 12 28 6	2 0 0 0 0 0 0 0 1 1 1 1 0 0 0 0 0 0 0 0	119 27 102 46 54 0 82 60 274 229 445 31 211 37 67	0 0 0 0 0 0 0 0	2 0 2 0 1 0 0 1 1 0 0 1 1 0 0 1 1 0 0 0 1 0	0 0 0 0 0 0 0 0 0 0 0 0 0 0 0 0 0 0	166 33 144 7 3 0 0 3 3 3 47 58 49 3 23
East Carbon PD 47 Farmington PD 73 Grantsville PD 61 Harrisville PD 10 Heber City PD 1 Helper PD 25 Kaysville PD 82 Layton PD 701 Logan PD 602 Morgan County Sheriff 17 Murray PD 688 Naples PD 9 North Salt Lake PD 74 Ogden PD 321 Payson PD 51 Pleasant Grove/Lindon PD 107 Price PD 137 Roosevelt PD 356 Riverdale PD 76 Roosevelt PD 136 Roy PD 242 Salt Lake City PD 4,530 Salt Lake Community College PD 9 Salt Lake County Sheriff 2,527 Sandy PD 957 South Jordan PD 221 South Ogden PD 123 South Salt Lake PD 453 South Fork PD	0 0 0 1 0 0 0 0 0 1 1 0 0 0 1 1 0 0 0 0	0 2 1 0 0 0 1 64 3 6 1 2 2 2 1 3	6 25 13 3 2 4 19 88 50 38 6 77 2 12 28 6	0 0 0 0 0 0 0 1 1 1 1 0 0 0	27 102 46 54 0 82 60 274 229 445 31 211 37 67	0 0 0 0 0 0 0 0	0 2 0 1 0 0 1 1 1 0 0 1 1 0 0	0 0 0 0 0 0 0 0 0 0 0 0 0 0 2 0 0	3 144 7 3 0 0 3 3 47 58 49 3 23
Farmington PD 73 Grantsville PD 61 Harrisville PD 10 Heber City PD 1 Helper PD 25 Kaysville PD 82 Layton PD 701 Logan PD 210 Midvale PD 602 Morgan County Sheriff 17 Murray PD 688 Naples PD 9 North Salt Lake PD 74 Ogden PD 321 Payson PD 51 Pleasant Grove/Lindon PD 107 Price PD 137 Provo PD 856 Riverdale PD 76 Roosevelt PD 136 Roy PD 242 Salt Lake City PD 4,530 Salt Lake Community College PD 9 Sandy PD 957 South Jordan PD 221 South Ogden PD 123 South Salt Lake PD 453 South Salt Lake PD 453 South Fork PD 101 </td <td>0 1 0 0 0 0 0 1 1 0 0 1 1 0 0 0 0 0 0 0</td> <td>2 1 0 0 0 1 64 3 6 1 2 2 2 1 3</td> <td>25 13 3 2 4 19 88 50 38 6 77 2 12 28 6</td> <td>0 1 0 0 0 0 1 1 1 1 0 0 0</td> <td>102 46 54 0 82 60 274 229 445 31 211 37 67</td> <td>0 0 0 0 0 0 0 0</td> <td>2 0 1 0 0 1 1 1 0 0 1 1 0 0</td> <td>0 0 0 0 0 0 0 0 0 0 0 0 0 2 0 0</td> <td>144 77 33 00 33 347 58 49 33 23</td>	0 1 0 0 0 0 0 1 1 0 0 1 1 0 0 0 0 0 0 0	2 1 0 0 0 1 64 3 6 1 2 2 2 1 3	25 13 3 2 4 19 88 50 38 6 77 2 12 28 6	0 1 0 0 0 0 1 1 1 1 0 0 0	102 46 54 0 82 60 274 229 445 31 211 37 67	0 0 0 0 0 0 0 0	2 0 1 0 0 1 1 1 0 0 1 1 0 0	0 0 0 0 0 0 0 0 0 0 0 0 0 2 0 0	144 77 33 00 33 347 58 49 33 23
Grantsville PD 61 Harrisville PD 10 Heber City PD 1 Helper PD 25 Kaysville PD 82 Layton PD 701 Logan PD 602 Morgan County Sheriff 17 Murray PD 688 Naples PD 9 North Salt Lake PD 74 Ogden PD 321 Payson PD 51 Pleasant Grove/Lindon PD 107 Price PD 137 Provo PD 856 Riverdale PD 76 Roosevelt PD 136 Roy PD 242 Salt Lake City PD 4,53 Salt Lake Community College PD 9 Salt Lake County Sheriff 2,527 Sandy PD 957 South Ogden PD 123 South Salt Lake PD 453 Southern Utah University PD 1 Spanish Fork PD 101 St. George PD 365 Sunset PD	1 0 0 0 0 0 1 1 0 0 1 1 0 0 0 0 0 0 0 0	1 0 0 0 1 64 3 6 1 2 2 2 1 3	13 3 2 4 19 88 50 38 6 77 2 12 28 6	1 0 0 0 0 1 1 1 1 0 0 0	46 54 0 82 60 274 229 445 31 211 37 67	0 0 0 0 0 0 0	0 1 0 0 1 1 1 0 0 1 1 0 0	0 0 0 0 0 0 0 0 0 0 0 2	77 3 0 3 3 47 58 49 3 23
Harrisville PD 10 Heber City PD 1 Helper PD 25 Kaysville PD 82 Layton PD 701 Logan PD 210 Midvale PD 602 Morgan County Sheriff 17 Murray PD 688 Naples PD 9 North Salt Lake PD 74 Ogden PD 321 Payson PD 51 Pleasant Grove/Lindon PD 107 Price PD 137 Provo PD 856 Riverdale PD 76 Roosevelt PD 136 Roy PD 242 Salt Lake City PD 4,530 Salt Lake Community College PD 9 Salt Lake County Sheriff 2,527 Sandy PD 957 South Jordan PD 221 South Ogden PD 123 South Salt Lake PD 453 Southern Utah University PD 1 Spanish Fork PD 101 St. George PD	0 0 0 0 0 1 1 0 1 1 0 0 0 0 0 0 0 0 0 0	0 0 0 1 64 3 6 1 2 2 2 1 3	3 2 4 19 88 50 38 6 77 2 12 28 6	0 0 0 1 1 1 1 0 0 0	54 0 82 60 274 229 445 31 211 37 67	0 0 0 0 0 0 0	1 0 0 1 1 0 1 0 1 0 0	0 0 0 0 0 0 0 0 6 0 2 2	3 0 3 3 47 58 49 3 23
Heber City PD 1 Helper PD 25 Kaysville PD 82 Layton PD 701 Logan PD 210 Midvale PD 602 Morgan County Sheriff 17 Murray PD 688 Naples PD 9 North Salt Lake PD 74 Ogden PD 321 Payson PD 51 Pleasant Grove/Lindon PD 107 Price PD 137 Provo PD 856 Riverdale PD 76 Roosevelt PD 136 Roy PD 242 Salt Lake City PD 4,530 Salt Lake Community College PD 9 Salt Lake County Sheriff 2,527 Sandy PD 957 South Jordan PD 221 South Ogden PD 123 South Salt Lake PD 453 Southern Utah University PD 1 Spanish Fork PD 101 St. George PD 365 Sunset PD <td>0 0 0 0 1 0 1 0 1 0 0 0 0 0 0 0 0 0 0 0</td> <td>0 0 1 64 3 6 1 2 2 2 1 3 4</td> <td>2 4 19 88 50 38 6 77 2 12 28 6</td> <td>0 0 0 1 1 1 0 0 0 0</td> <td>0 82 60 274 229 445 31 211 37 67</td> <td>0 0 0 0 0 0 0</td> <td>0 1 1 0 1 0 1 0 0</td> <td>0 0 0 0 0 0 6 0 2</td> <td>0 3 3 47 58 49 3 23</td>	0 0 0 0 1 0 1 0 1 0 0 0 0 0 0 0 0 0 0 0	0 0 1 64 3 6 1 2 2 2 1 3 4	2 4 19 88 50 38 6 77 2 12 28 6	0 0 0 1 1 1 0 0 0 0	0 82 60 274 229 445 31 211 37 67	0 0 0 0 0 0 0	0 1 1 0 1 0 1 0 0	0 0 0 0 0 0 6 0 2	0 3 3 47 58 49 3 23
Helper PD 25 Kaysville PD 82 Layton PD 701 Logan PD 210 Midvale PD 602 Morgan County Sheriff 17 Murray PD 688 Naples PD 9 North Salt Lake PD 74 Ogden PD 321 Payson PD 51 Pleasant Grove/Lindon PD 107 Price PD 137 Provo PD 856 Riverdale PD 76 Roosevelt PD 136 Roy PD 242 Salt Lake City PD 4,530 Salt Lake Community College PD 9 Salt Lake County Sheriff 2,527 Sandy PD 957 South Jordan PD 221 South Ogden PD 123 South Salt Lake PD 453 Southern Utah University PD 1 Spanish Fork PD 101 St. George PD 365 Sunset PD 69	0 0 0 1 0 1 0 0 1 1 0 0 0 0 0 0 0 0 0 0	0 1 64 3 6 1 2 2 2 1 3 4	4 19 88 50 38 6 77 2 12 28 6	0 0 1 1 1 0 0 0 1 1	82 60 274 229 445 31 211 37 67 221	0 0 0 0 0 0	0 1 1 0 1 0 1 0 0	0 0 0 0 6 0 2 0	3 3 47 58 49 3 23
Kaysville PD 82 Layton PD 701 Logan PD 210 Midvale PD 602 Morgan County Sheriff 17 Murray PD 688 Naples PD 9 North Salt Lake PD 74 Ogden PD 321 Payson PD 51 Pleasant Grove/Lindon PD 107 Price PD 137 Provo PD 856 Riverdale PD 76 Roosevelt PD 136 Roy PD 242 Salt Lake City PD 4,530 Salt Lake Community College PD 9 Salt Lake County Sheriff 2,527 Sandy PD 957 South Jordan PD 221 South Ogden PD 123 South Salt Lake PD 453 Southern Utah University PD 1 Spanish Fork PD 101 St. George PD 365 Sunset PD 69	0 1 0 1 0 1 1 0 0 0 0 0 0 0	1 64 3 6 1 2 2 2 1 3 4	19 88 50 38 6 77 2 12 28 6	0 1 1 1 0 0 0 1 0	60 274 229 445 31 211 37 67 221	0 0 0 0 0 0	1 0 1 0 1 0 1	0 0 0 6 0 2 0	3 47 58 49 3 23
Layton PD 701 Logan PD 210 Midvale PD 602 Morgan County Sheriff 17 Murray PD 688 Naples PD 9 North Salt Lake PD 74 Ogden PD 321 Payson PD 51 Pleasant Grove/Lindon PD 107 Price PD 137 Provo PD 856 Riverdale PD 76 Roosevelt PD 136 Roy PD 242 Salt Lake City PD 4,530 Salt Lake Community College PD 9 Salt Lake County Sheriff 2,527 Sandy PD 957 South Jordan PD 221 South Ogden PD 123 South Salt Lake PD 453 Southern Utah University PD 1 Spanish Fork PD 101 St. George PD 365 Sunset PD 69	1 0 1 0 1 0 0 0 0 0 0	3 6 1 2 2 1 3 4	88 50 38 6 77 2 12 28 6	1 1 1 0 0 1 0 0	274 229 445 31 211 37 67 221	0 0 0 0 0	1 0 1 0 0	0 0 6 0 2 0	47 58 49 3 23
Logan PD 210 Midvale PD 602 Morgan County Sheriff 17 Murray PD 688 Naples PD 9 North Salt Lake PD 74 Ogden PD 321 Payson PD 51 Pleasant Grove/Lindon PD 107 Price PD 137 Provo PD 856 Riverdale PD 76 Roosevelt PD 136 Roy PD 242 Salt Lake City PD 4,530 Salt Lake Community College PD 9 Salt Lake County Sheriff 2,527 Sandy PD 957 South Jordan PD 221 South Ogden PD 123 South Salt Lake PD 453 Southern Utah University PD 1 Spanish Fork PD 101 St. George PD 365 Sunset PD 69	0 0 1 0 1 0 0 0 0	3 6 1 2 2 1 3 4	50 38 6 77 2 12 28 6	1 0 0 1 1 0	229 445 31 211 37 67 221	0 0 0 0	1 0 1 0 0	0 6 0 2 0	58 49 3 23 2
Logan PD 210 Midvale PD 602 Morgan County Sheriff 17 Murray PD 688 Naples PD 9 North Salt Lake PD 74 Ogden PD 321 Payson PD 51 Pleasant Grove/Lindon PD 107 Price PD 137 Provo PD 856 Riverdale PD 76 Roosevelt PD 136 Roy PD 242 Salt Lake City PD 4,530 Salt Lake Community College PD 9 Salt Lake County Sheriff 2,527 Sandy PD 957 South Jordan PD 221 South Ogden PD 123 South Salt Lake PD 453 Southern Utah University PD 1 Spanish Fork PD 101 St. George PD 365 Sunset PD 69	1 0 1 0 0 0 0 0	6 1 2 2 1 3 4	50 38 6 77 2 12 28 6	1 0 0 1 1 0	229 445 31 211 37 67 221	0 0 0 0	1 0 1 0 0	6 0 2 0 0	58 49 3 23 2
Midvale PD 602 Morgan County Sheriff 17 Murray PD 688 Naples PD 9 North Salt Lake PD 74 Ogden PD 321 Payson PD 51 Pleasant Grove/Lindon PD 107 Price PD 137 Provo PD 856 Riverdale PD 76 Roosevelt PD 136 Roy PD 242 Salt Lake City PD 4,530 Salt Lake Community College PD 9 Salt Lake County Sheriff 2,527 Sandy PD 957 South Jordan PD 221 South Ogden PD 123 South Salt Lake PD 453 Southern Utah University PD 1 Spanish Fork PD 101 St. George PD 365 Sunset PD 69	1 0 1 0 0 0 0 0	6 1 2 2 1 3 4	38 6 77 2 12 28 6	1 0 0 1 0 0	445 31 211 37 67 221	0 0 0 0	1 0 1 0 0	6 0 2 0 0	49 3 23 2
Morgan County Sheriff 17 Murray PD 688 Naples PD 9 North Salt Lake PD 74 Ogden PD 321 Payson PD 51 Pleasant Grove/Lindon PD 107 Price PD 137 Provo PD 856 Riverdale PD 76 Roosevelt PD 136 Roy PD 242 Salt Lake City PD 4,530 Salt Lake Community College PD 9 Salt Lake County Sheriff 2,527 Sandy PD 957 South Jordan PD 221 South Ogden PD 123 South Salt Lake PD 453 Southern Utah University PD 1 Spanish Fork PD 101 St. George PD 365 Sunset PD 69	1 0 0 0 0 0	1 2 2 1 3 4	6 77 2 12 28 6 19	0 0 1 0 0	31 211 37 67 221	0 0 0	1 0	0 2 0	3 23 2
Murray PD 688 Naples PD 9 North Salt Lake PD 74 Ogden PD 321 Payson PD 51 Pleasant Grove/Lindon PD 107 Price PD 137 Provo PD 856 Riverdale PD 76 Roosevelt PD 136 Roy PD 242 Salt Lake City PD 4,530 Salt Lake Community College PD 9 Salt Lake County Sheriff 2,527 Sandy PD 957 South Jordan PD 221 South Ogden PD 123 South Salt Lake PD 453 Southern Utah University PD 1 Spanish Fork PD 101 St. George PD 365 Sunset PD 69	1 0 0 0 0 0	2 2 1 3 4	77 2 12 28 6 19	0 1 0 0	211 37 67 221	0	1 0	0	23 2
Naples PD 9 North Salt Lake PD 74 Ogden PD 321 Payson PD 51 Pleasant Grove/Lindon PD 107 Price PD 137 Provo PD 856 Riverdale PD 76 Roosevelt PD 136 Roy PD 242 Salt Lake City PD 4,530 Salt Lake Community College PD 9 Salt Lake County Sheriff 2,527 Sandy PD 957 South Jordan PD 221 South Ogden PD 123 South Salt Lake PD 453 Southern Utah University PD 1 Spanish Fork PD 101 St. George PD 365 Sunset PD 69	0 0 0 0	2 1 3 4	2 12 28 6 19	1 0 0	37 67 221	0	0	0	2
North Salt Lake PD 74 Ogden PD 321 Payson PD 51 Pleasant Grove/Lindon PD 107 Price PD 137 Provo PD 856 Riverdale PD 76 Roosevelt PD 136 Roy PD 242 Salt Lake City PD 4,530 Salt Lake Community College PD 9 Salt Lake County Sheriff 2,527 Sandy PD 957 South Jordan PD 221 South Ogden PD 123 South Salt Lake PD 453 Southern Utah University PD 1 Spanish Fork PD 101 St. George PD 365 Sunset PD 69	0 0 0 0	1 3 4 1	12 28 6 19	0 0 0	67 221	0	0	0	
Ogden PD 321 Payson PD 51 Pleasant Grove/Lindon PD 107 Price PD 137 Provo PD 856 Riverdale PD 76 Roosevelt PD 136 Roy PD 242 Salt Lake City PD 4,530 Salt Lake Community College PD 9 Salt Lake County Sheriff 2,527 Sandy PD 957 South Jordan PD 221 South Ogden PD 123 South Salt Lake PD 453 Southern Utah University PD 1 Spanish Fork PD 101 St. George PD 365 Sunset PD 69	0 0 0	3 4 1	28 6 19	0	221				8
Payson PD 51 Pleasant Grove/Lindon PD 107 Price PD 137 Provo PD 856 Riverdale PD 76 Roosevelt PD 136 Roy PD 242 Salt Lake City PD 4,530 Salt Lake Community College PD 9 Salt Lake County Sheriff 2,527 Sandy PD 957 South Jordan PD 221 South Ogden PD 123 South Salt Lake PD 453 Southern Utah University PD 1 Spanish Fork PD 101 St. George PD 365 Sunset PD 69	0 0	4	6 19	0		U	0	1	39
Pleasant Grove/Lindon PD 107 Price PD 137 Provo PD 856 Riverdale PD 76 Roosevelt PD 136 Roy PD 242 Salt Lake City PD 4,530 Salt Lake Community College PD 9 Salt Lake County Sheriff 2,527 Sandy PD 957 South Jordan PD 221 South Ogden PD 123 South Salt Lake PD 453 Southern Utah University PD 1 Spanish Fork PD 101 St. George PD 365 Sunset PD 69	0	1	19		12.7	0	0	0	9
Price PD 137 Provo PD 856 Riverdale PD 76 Roosevelt PD 136 Roy PD 242 Salt Lake City PD 4,530 Salt Lake Community College PD 9 Salt Lake County Sheriff 2,527 Sandy PD 957 South Jordan PD 221 South Ogden PD 123 South Salt Lake PD 453 Southern Utah University PD 1 Spanish Fork PD 101 St. George PD 365 Sunset PD 69	0			1	97	0	2	0	<u>9</u> 15
Provo PD 856 Riverdale PD 76 Roosevelt PD 136 Roy PD 242 Salt Lake City PD 4,530 Salt Lake Community College PD 9 Salt Lake County Sheriff 2,527 Sandy PD 957 South Jordan PD 221 South Ogden PD 123 South Salt Lake PD 453 Southern Utah University PD 1 Spanish Fork PD 101 St. George PD 365 Sunset PD 69		12		1	182	0	0	2	12
Riverdale PD 76 Roosevelt PD 136 Roy PD 242 Salt Lake City PD 4,530 Salt Lake Community College PD 9 Salt Lake County Sheriff 2,527 Sandy PD 957 South Jordan PD 221 South Ogden PD 123 South Salt Lake PD 453 Southern Utah University PD 1 Spanish Fork PD 101 St. George PD 365 Sunset PD 69			15	10				4	
Roosevelt PD 136 Roy PD 242 Salt Lake City PD 4,530 Salt Lake Community College PD 9 Salt Lake County Sheriff 2,527 Sandy PD 957 South Jordan PD 221 South Ogden PD 123 South Salt Lake PD 453 Southern Utah University PD 1 Spanish Fork PD 101 St. George PD 365 Sunset PD 69	0		119	13	787	0	5		122
Roy PD 242 Salt Lake City PD 4,530 Salt Lake Community College PD 9 Salt Lake County Sheriff 2,527 Sandy PD 957 South Jordan PD 221 South Ogden PD 123 South Salt Lake PD 453 Southern Utah University PD 1 Spanish Fork PD 101 St. George PD 365 Sunset PD 69	0	_	17	0	67	0	1	0	6
Salt Lake City PD 4,530 Salt Lake Community College PD 9 Salt Lake County Sheriff 2,527 Sandy PD 957 South Jordan PD 221 South Ogden PD 123 South Salt Lake PD 453 Southern Utah University PD 1 Spanish Fork PD 101 St. George PD 365 Sunset PD 69	1	4	12	0	111	0	1	0	8
Salt Lake Community College PD 9 Salt Lake County Sheriff 2,527 Sandy PD 957 South Jordan PD 221 South Ogden PD 123 South Salt Lake PD 453 Southern Utah University PD 1 Spanish Fork PD 101 St. George PD 365 Sunset PD 69	0		43		77	0	1	0	17
Salt Lake County Sheriff 2,527 Sandy PD 957 South Jordan PD 221 South Ogden PD 123 South Salt Lake PD 453 Southern Utah University PD 1 Spanish Fork PD 101 St. George PD 365 Sunset PD 69	10	59	316		2,342	2	11	298	247
Sandy PD 957 South Jordan PD 221 South Ogden PD 123 South Salt Lake PD 453 Southern Utah University PD 1 Spanish Fork PD 101 St. George PD 365 Sunset PD 69	0		0	0	14	0	0	0	6
South Jordan PD 221 South Ogden PD 123 South Salt Lake PD 453 Southern Utah University PD 1 Spanish Fork PD 101 St. George PD 365 Sunset PD 69	5	45	367	7	1,205	1	11	5	170
South Ogden PD 123 South Salt Lake PD 453 Southern Utah University PD 1 Spanish Fork PD 101 St. George PD 365 Sunset PD 69	1	12	101	0	550	0	5	1	63
South Salt Lake PD 453 Southern Utah University PD 1 Spanish Fork PD 101 St. George PD 365 Sunset PD 69	2	1	16		186	0	0	0	29
Southern Utah University PD 1 Spanish Fork PD 101 St. George PD 365 Sunset PD 69	0	4	22		94	0	1	1	13
Spanish Fork PD 101 St. George PD 365 Sunset PD 69	1	6	58		284	0	1	1	38
St. George PD 365 Sunset PD 69	0	0	2	0	1	0	0	0	1
Sunset PD 69	1	0	8	4	78	0	0	0	10
	2	8	73	21	664	0	0	0	60
1_	0	1	10	0	93	0	0	0	13
Syracuse PD 73	0	0	11	1	52	0	0	0	8
Tooele County Sheriff 34	0	0	12	0	17	0	0	0	0
Tooele PD 399	0	23	63	6	149	0	0	0	22
Tremonton PD 66	0	_	6		19	0	2	0	1
Uintah County Sheriff 103	0	13	23		303	0	2	0	30
University Of Utah PD 52	0	_	9		40	0	2	0	2
Utah County Major Crimes Strike Force 3	0		1	0	755	0	1	4	36
Vernal PD 144	0		16		144	0	1	0	37
Wasatch County Sheriff 48	1	0	15		44	0	0	0	1
Washington County Sheriff 149			52		273	0	0	0	37
Washington Terrace PD 119	Λ .		9		273 57	0	0	0	5
Weber County Sheriff 256	0	_	33		253	1	5	3	34
· · · · · · · · · · · · · · · · · · ·	0	0				0	0	0	
Wellington PD 25	0				18 579				2
West Valley PD 898	0 0 1			5	578	0	10	0	84
West Valley PD 2,546	0 0 1 1	8	145	4.0	4 400		8	1	278
Woods Cross PD 78 TOTAL - IBR AGENCIES 19,563	0 0 1	8 18	145 185 13	13	1,489 131	0	0	2	_

For more IBR offenses for the agencies listed above, please see the following page.

IBR OFFENSES BY AGENCY

	l	ry	ary	ter- g	uc- of erty	-szzie-	tion	_	'sun'	ر :le	ery	n erty	ı'L ES
	Arson	Bribery	Burglary	Counter- feiting	Destruc- tion of Property	Embezzle- ment	Extortion	Fraud	Larceny/ Theft	Motor Vehicle Theft	Robbery	Stolen Property	TOTAL IBR CRIMES
Agency Alpine/Highland PD	0	0	76	7	116	0	0	5	210	11	0	4	523
BYU PD	3	0	8	0	30	0	1	5	375	6		4	469
Cache-Rich Drug Task Force	0	0	0	0	0	0	0	0	0/0	0		_	400
Carbon County Sheriff	3	0	42	3	79	0	0		80				373
Centerville PD	2	0		54	181	0	0		365	23	0		1,024
Clearfield PD	9	1	154	51	485	3	0		768	59	5		2,179
Clinton PD	2	0	42	11	160	0	1	14	195	12	0		557
Davis County Sheriff	5	0	42	11	81	1	1	14	123	24	2		661
Duchesne County Sheriff	0	0	47	2	100	0	0		102	14	0		498
East Carbon PD	0	0	14	1	23	0	0	2	29	0	0	1	153
Farmington PD	2	0	45	32	135	0	0	74	371	13	1	9	900
Grantsville PD	0	0	33	8	69	0	0	7	106	8	1	5	367
Harrisville PD	0	0	15	9	30	0	0	15	118	2	1	3	264
Heber City PD	0	0	16	2	28	0	0	1	13	2	0	0	65
Helper PD	1	0	19	2	26	0	0		20	5	_		190
Kaysville PD	7	0	100	40	279	0	0	23	385	16	3		1,021
Layton PD	16	0	381	284	1,221	0	0		2,135	135	21	2	5,505
Logan PD	0	0	136	49	366	3	0	86	1,063	27	0	19	2,300
Midvale PD	2	0	207	97	640	5	0	101	1,150	189	21	30	3,591
Morgan County Sheriff	0	0	26	4	56	0	0	1	78	8	0	3	234
Murray PD	6	0	448	263	1,480	2	0	138	2,878	304	51	8	6,583
Naples PD	0	0	12	1	26	0	0	1	33	8	0	0	134
North Salt Lake PD	0	0	63	6	62	0	0	2	317	28	6	7	653
Ogden PD	1	0	107	76	447	1	0	21	517	65	11	4	1,863
Payson PD	0	0	70	38	152	0	0	30	406	37	1	10	937
Pleasant Grove/Lindon PD	9	0	96	38	302	0	0	45	581	55	2	15	1,385
Price PD	8	0	79	24	165	0	0	4	433	15	2	14	1,105
Provo PD	17	0	510	242	756	0	0	118	3,667	195	23	140	7,624
Riverdale PD	2	0	32	61	139	1	0	37	395	36	8	9	889
Roosevelt PD	2	0	17	12	107	0	1	2	172	21	0	3	610
Roy PD	7	0	137	60	455	0	0		693	54	6	3	1,858
Salt Lake City PD	87	0	2,467	1,190	4,398	24	10	749	13,755	1,984	478	366	33,327
Salt Lake Community College PD	0	0	16	1	29	0	0		182	2	0	0	263
Salt Lake County Sheriff	37	1	2,123	1,025	4,814	9	12	1,013	11,023	1,134	99	132	25,765
Sandy PD	15	0	547	245	934	11	0		2,680	239	31	86	6,680
South Jordan PD	2	0	208	28	512	0	0	_	698	38	4	10	1,999
South Ogden PD	4	0	82	84	220	0	0		587	27	6		1,295
South Salt Lake PD	3	0	343	133	583	2	1	97	1,148	342	40		3,569
Southern Utah University PD	0		0	2	15	0							69
Spanish Fork PD	2			151	297	0			945		3		1,865
St. George PD	3	0	228	72	666	9			1,431	97	2		3,813
Sunset PD	3	0	24	23	101	0	0		83				440
Syracuse PD	8	0		16	100	0			158		_		488
Tooele County Sheriff	6	0	52	1	86	0	0		155				369
Tooele PD	3	0	167	51	478	0	0		459		11		1,966
Tremonton PD	0	0	35	10	83	0	0		153		1	0	391
Uintah County Sheriff	8	0	73	7	144	0	1		214	18			964
University Of Utah PD	1	0		8	157	0	1		589		0		931
Utah County Major Crimes Strike Force	0	0	3	6	37	0			12	9	5		894 1,096
Vernal PD	1	0	40	35	215 55	0	0		415				328
Washington County Sheriff	0	0	42 77	0 11		1	0		111 340	6 30		3	
Washington County Sheriff Washington Terrace PD	4	0	33	11 3	202 124	0	0		182	39 10			1,202 556
Weber County Sheriff	5	_		28	573	3	0		739		4		2,264
Wellington PD	0	0	210 6	28 0	14	0	0						
·	11	0		314	1,571	0	1	252	2,705		32		7,370
West Valley PD		0				7							
West Valley PD	35	0	888 31	558	1,804 69	8	5 0		5,123		98	199 15	14,405
Woods Cross PD	343	2		23 5 513					217				658 457 626
TOTAL - IBR AGENCIES			,	5,513	26,477	90	35	4,190	61,978	6,612	985	1,324	157,62

For more IBR offenses for the agencies listed above, please see the preceding page

IBR DOMESTIC VIOLENCE ANALYSIS

Relative Frequency of Wea	
Weapon	Percentage
Poison	0.07%
Motor Vehicle	0.32%
Blunt Object	1.12%
Firearm	1.96%
Unknown	2.57%
Knife/Cutting Instrument	2.70%
Other	10.89%
Personal Weapons	80.37%
TOTAL	100%

Personal Weapons: Hands, feet, teeth, etc.

For a list of agencies that submit IBR data, see Page 48.

NOTE: Since only 58 of the reporting agencies submit IBR data, IBR statistics reflect only crimes reported by those jurisdictions. They do not reflect statewide data.

		D	OME	STIC \	/IOLEI	NCE	VICT	гім А	ND V	VEAP	ON L	JSE AI	NALYS	IS				
Victim																		
Weapon Used	esnodS	Common Law Spouse	Parent	Sibling	Child	Grandparent	Grandchild	In-law	Step-Parent	Step-Child	Step-Sibling	Other Family	Boy/Girl Friend	Child of Boy/ Girl Friend	esnodS-x3	Homosexual Relationship	TOTAL	% of Total
Explosives	0	0	0	0	0	0	0	0	0	0	0		1	0			1	0.01%
Asphyxiation	0	0	0	0	0	0	0	0	0	0	0		2	0	_	_	2	0.02%
Poison	1	0	0	4	0	0	0	0	0	0	0	0	0	0	0	0	5	0.05%
Firearms	4	0	0	0	0	0	0	0	0	1	0	1	4	0	1	0	11	0.11%
Shotgun	5	0	0	2	2	0	0	1	0	0	0	0	2	0	0	0	12	0.12%
Other Firearm	2	0	1	2	2	0	0	0	0	0	0	4	5	0	0	0	16	0.15%
Motor Vehicle (used as a weapon)	5	0	3	1	8	0	0	5	0	0	0	0	10	0	0	0	32	0.31%
Rifle	13	1	6	5	7	0	1	1	3	1	0	6	4	0	2	0	50	0.48%
Handgun	24	1	4	7	10	4	0	5	1	0	0	8	28	0	4	0	96	0.92%
Blunt Object	20	4	11	12	8	0	4	3	3	5	1	7	25	2	3	0	108	1.04%
Unknown	71	4	13	11	41	0	3	9	2	2	3	17	49	0	18	2	245	2.35%
Knife/Cutting Instrument	46	8	30	44	29	1	1	2	5	1	2	17	57	3	6	1	253	2.43%
None	95	22	24	101	146	1	19	11	2	31	7	61	109	14	40	0	683	6.55%
Other	254	8	84	125	133	3	12	24	8	25	3	63	225	7	22	7	1,003	9.61%
Personal Weapons	1,991	223	498	697	1,199	34	55	137	56	135	31	445	2,099	93	173	49	7,915	75.87%
TOTAL	2,531	271	674	1,011	1,585	43	95	198	80	201	47	629	2,620	119	269	59	10,432	100.00%

IBR DOMESTIC VIOLENCE ANALYSIS

NOTE: Since only 58 of the reporting agencies submit IBR data, IBR statistics reflect only crimes reported by those jurisdictions. They do not reflect statewide data. For a list of agencies that submit IBR data, see Page 48.

		Domes	tic Vio	lence V	ictim In	juries			
					lnj	ury			
Victim	Apparent Broken Bones	Apparent Minor Injury	Loss of Teeth	No Injury	Other Major Injury	Possible Internal Injury	Severe Laceration	Unconscious- ness	TOTAL
Spouse	12	1,384	1	2,099	7	3	11	1	3,518
Common-Law Spouse	0	171	0	178	2	0	3	0	354
Parent	2	330	1	582	5	2	3	0	925
Sibling	6	596	0	1,052	11	4	8	4	1,681
Child	5	731	0	2,939	8	7	2	1	3,693
Grandparent	1	15	0	39	0	0	0	0	55
Grandchild	1	28	0	159	0	8	0	0	196
In-law	3	137	0	172	0	1	0	0	313
Step-Parent	0	41	0	66	0	0	0	0	107
Step-Child	0	77	0	271	2	2	1	0	353
Step-Sibling	0	22	0	56	2	0	1	0	81
Other Family	2	253	0	766	17	3	4	1	1,046
Boy/Girl Friend	14	1,397	2	1,825	18	6	13	3	3,278
Child of Boy/Girl Friend	0	56	0	155	1	1	0	0	213
Ex-Spouse	0	106	0	253	0	0	0	0	359
Homosexual Relationship	0	51	0	37	0	0	0	0	88
TOTAL	46	5,395	4	10,649	73	37	46	10	16,260

	Offense	s Committ	ed Against	Family M	lembers			
				Offense)			
Victim	Murder & Non- Negligent Manslaughter	Negligent Man- slaughter	Kidnaping/ Abduction		Agg. Assault	Simple Assault	Intimi- dation	TOTAL
Spouse	4	0	62	30	142	2,256	134	2,628
Common-Law Spouse	1	0	2	2	14	247	11	277
Parent	0	0	6	3	69	581	60	719
Sibling	1	0	4	155	70	749	80	1,059
Child	1	0	57	237	151	1,123	65	1,634
Grandparent	0	0	2	1	2	32	2	39
Grandchild	0	0	7	33	8	44	0	92
In-Law	3	0	3	9	13	164	38	230
Stepparent	0	0	0	0	12	66	12	90
Stepchild	0	0	5	66	13	111	11	206
Stepsibling	0	0	1	24	2	19	1	47
Other Family Member	1	1	11	193	48	361	86	701
Boyfriend/Girlfriend	1	0	85	96	149	2,241	292	2,864
Child of Boy/Girlfriend	0	0	5	25	7	80	5	122
Homosexual Relationship	0	0	0	1	2	54	5	62
Ex-Spouse	0	0	53	5	21	188	120	387
TOTAL	12	1	303	880	723	8,316	922	11,157

GROUP B ARREST DATA BY AGENCY

	– ks	w/ incy	ıy uct		cen-	y ses, nt			way		her	
Agency	Bad Checks	Curfew/ Vagrancy	Dis- orderly Conduct	ī a	Drunken- ness	Family Offenses, Non- Violent	Liquor Laws	Peeping Tom	Runaway	Tres- passing	All Other	Total
Alpine/Highland PD	4	4	0	14	0	0	37	0	0	18	22	99
BYU PD	0	0		3	1	0	12	0	0		73	118
Cache-Rich Drug Task Force	0	0		0	0	0	1	0	0		1	2
Carbon County Sheriff	0	0		20	22	0	7	0	2		69	127
Centerville PD	8	10	-	73	16	5	42	0	0		132	296
Clearfield PD	3	9	94	93	25	12	67	0	0	19	169	491
Clinton PD	0	15	12	25	3	41	44	0	2	7	34	183
Davis County Sheriff	1	13	13	99	5	10	101	3	4	4	188	441
Duchesne County Sheriff	0	0	20	19	20	2	25	0	1	3	137	227
East Carbon PD	0	0	7	19	2	0	13	0	0	1	8	50
Farmington PD	2	33	4	33	11	3	47	1	2	7	39	182
Grantsville PD	0	1	8	36	3	1	25	0	0	3	37	114
Harrisville PD	0	0	1	43	5	1	14	0	0	2	10	76
Heber City PD	0	0	2	67	17	2	17	0	0	6	80	191
Helper PD	0	1	9	12	8	0	4	0	0	1	49	84
Kaysville PD	0	6	45	12	11	2	48	3	0	40	106	273
Layton PD	19	40	103	117	49	20	107	0	3	0	390	848
Logan PD	10	228	96	160	35	38	409	0	7	80	593	1,656
Midvale PD	0	1	59	117	71	9	57	0	85	7	204	610
Morgan County Sheriff	0	0	1	22	0	0	27	0	0	3	41	94
Murray PD	4	0	50	283	69	21	0	0	4	54	809	1,294
Naples PD	0	0	5	9	6	0	53	0	10	0	116	199
North Salt Lake PD	7	5	13	25	6	4	29	0	1	2	144	236
Ogden PD	2	0	29	65	0	15	21	0	0	21	343	496
Payson PD	4	1	46	39	23	1	78	0	0	6	206	404
Pleasant Grove/Lindon PD	0	10	57	29	5	4	48	0	35	31	0	219
Price PD	7	3	36	32	47	10	24	0	4	8	80	251
Provo PD	14	83	189	235	223	25	214	0	1	140	931	2,055
Riverdale PD	2	0	20	67	0	32	28	0	0	8	61	218
Roosevelt PD	12	45	71	50	36	4	96	0	0	6	449	769
Roy PD	4	9	52	103	2	31	58	0	0	15	177	451
Salt Lake City PD	9	0	582	970	1,385	154	2,626	0	0	1,644	4,325	11,695
Salt Lake County Sheriff	5	0	235	297	0	178	985	0	0	155	6,641	8,496
Sandy PD	8	48	90	162	73	60	150	0	211	70	333	1,205
South Jordan PD	1	28	5	101	12	3	236	0	1	15	176	578
South Ogden PD	1	10	11	74	20	9	23	0	0	3	90	241
South Salt Lake PD	2	2	54	138	116	13	46	0	0	26	266	663
Southern Utah University PD	0	0	4	0	2	0	0	0	0		1	10
Spanish Fork PD	8	14	55	39	36	8	82	0	2	32	164	440
St. George PD	0	310	195	239	145	19	840	0	1	167	1,505	3,421
Sunset PD	2	3	29	37	6	7	48	0	0	7	206	345
Syracuse PD	2	0	18	46	6	0	47	0	1	29	132	281
Tooele County Sheriff	0	0	30	86	0	8	114	0	0	0	33	271
Tooele PD	30	3	54	68	62	5	88	0	2		321	655
Tremonton PD	29	0		11	4	0	4	0	5		4	71
Uintah County Sheriff	1	0	47	196	58	10	256	0	55	11	500	1,134
University Of Utah PD	0	0	3	19	8	1	15	0	3		9	63
Utah Co Major Crimes Strike Force	0	1	1	3	3	0	14	0	0		85	109
Vernal PD	34	0	83	68	52	17	114	0	0	53	285	706
Wasatch County Sheriff	0	0		92	1	0	9	0	0		8	112
Washington County Sheriff	0	0		103	12	4	28	0	0		552	711
Washington Terrace PD	0	6		28	8	0	23	0	0		116	195
Weber County Sheriff	1	0	23	169	0	15	76	0	1		544	877
Wellington PD	0	0	14	10	2	0	10	0	0		49	86
West Jordan PD	1	3	133	211	51	4	291	0	0	56	752	1,502
West Valley PD	5	43		227	330	18	370	0	313	149	552	2,310
Woods Cross PD	2	17		49	7	6	90	0	9		183	421
TOTAL	244	1,005	3,125	5,364	3,120	832	8,338	7	765	3,022	23,530	49,352

For a definition of Group B Arrests, see Page 63

GROUP B ARREST DATA BREAKDOWN

Gro	up B Arr	estees b	y Sex		
Offense	Male	% Male	Female	% Female	Grand Total
Bad Checks	136	55.7%	108	44.3%	244
Curfew/ Vagrancy Violations	630	62.7%	375	37.3%	1,005
Disorderly Conduct	2,508	80.3%	617	19.7%	3,125
DUI	4,281	79.8%	1,083	20.2%	5,364
Drunkenness	2,682	86.0%	438	14.0%	3,120
Family Offenses, Nonviolent	594	71.4%	238	28.6%	832
Liquor Law Violations	6,140	73.6%	2,198	26.4%	8,338
Peeping Tom	6	85.7%	1	14.3%	7
Runaway	288	37.6%	477	62.4%	765
Trespassing	2,572	85.1%	450	14.9%	3,022
All Other Offenses	17,990	76.5%	5,540	23.5%	23,530
TOTAL	37,827	76.6%	11,525	23.4%	49,352

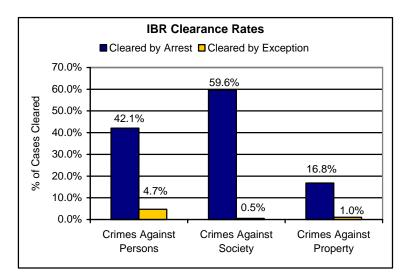
			G	roup	B Arreste	es by Rac	e				
Offense	White	% White	Black	% Black	Indian or Alaskan	% American Indian or Alaskan Native	Asian or	% Asian or Pacific Islander		% Unknown	Total
Bad Checks	189	77.5%	5	2.0%	1	0.4%	7	2.9%	42	17.2%	244
Curfew/ Vagrancy Violations	923	91.8%	13	1.3%	23	2.3%	12	1.2%	34	3.4%	1,005
Disorderly Conduct	2,692	86.1%	115	3.7%	112	3.6%	68	2.2%	138	4.4%	3,125
DUI	4,687	87.4%	89	1.7%	214	4.0%	86	1.6%	288	5.4%	5,364
Drunkenness	2,167	69.5%	85	2.7%	733	23.5%	74	2.4%	61	2.0%	3,120
Family Offenses, Nonviolent	728	87.5%	38	4.6%	13	1.6%	17	2.0%	36	4.3%	832
Liquor Law Violations	7,028	84.3%	243	2.9%	557	6.7%	177	2.1%	333	4.0%	8,338
Peeping Tom	7	100.0%	0	0.0%	0	0.0%	0	0.0%	0	0.0%	7
Runaway	655	85.6%	22	2.9%	20	2.6%	36	4.7%	32	4.2%	765
Trespassing	2,423	80.2%	146	4.8%	283	9.4%	76	2.5%	94	3.1%	3,022
All Other Offenses	20,270	86.1%	1,017	4.3%	927	3.9%	445	1.9%	871	3.7%	23,530
TOTAL	41,769	84.6%	1,773	3.6%	2,883	5.8%	998	2.0%	1,929	3.9%	49,352

NOTE: Since only 58 of the reporting agencies submit IBR data, IBR statistics reflect only crimes reported by those jurisdictions. They do not reflect statewide data.

For a list of agencies that submit IBR data, see Page 48.

For a definition of Group B Arrests, see Page 63

IBR CLEARANCE RATES



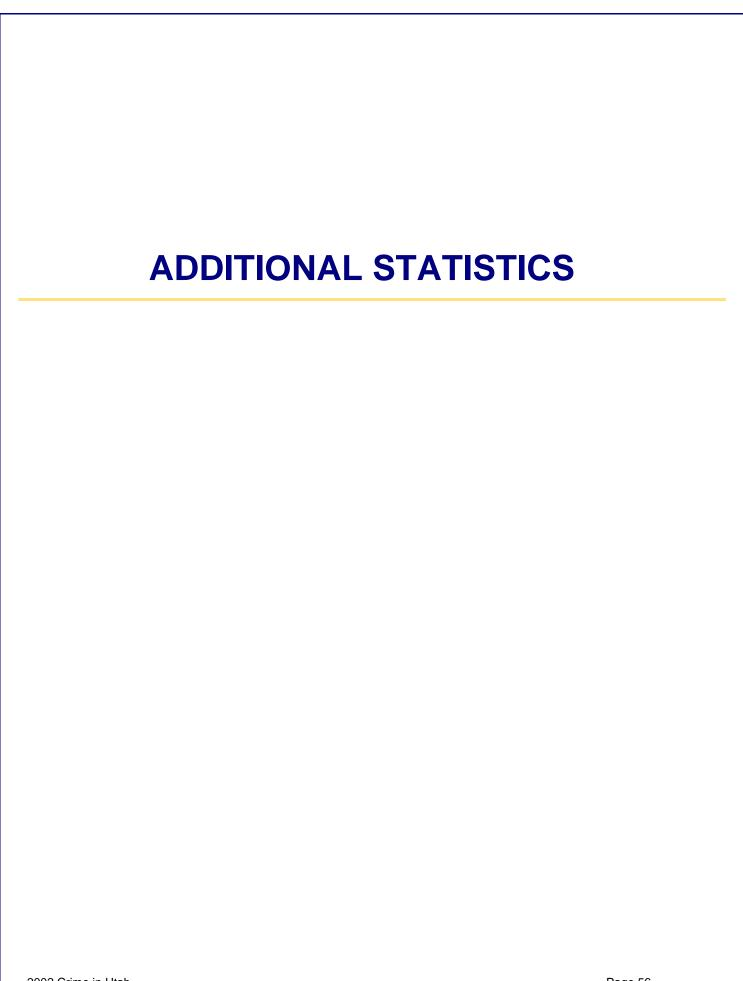
NOTE: Since only 58 of the reporting agencies submit IBR data, IBR statistics reflect only crimes reported by those jurisdictions. They do not reflect statewide data.

For a list of agencies that submit IBR data, see Page 48.

(For a definition of Clearance, see Page 61.)

		Number of Incidents Cleared by			Percent Cleared by	Total	Percent
Offense	Incidents	Arrest	by Arrest	Exception	Exception	Cleared	Cleared
CRIMES AGAINST PERSONS	40.500	0.044	45.40/	0.10	4.00/	0.007	40.007
Assault Offenses	19,563					9,627	49.2%
Homicide Offenses	34	33	97.1%		0.0%	33	97.1%
Kidnapping/Abduction	411	145	35.3%			180	43.8%
Sex Offenses, Forcible	2,294	394	17.2%	196		590	25.7%
Sex Offenses, Nonforcible	113		35.4%			45	39.8%
TOTAL	22,415	9,426	42.1%	1,049	4.7%	10,475	46.7%
CRIMES AGAINST SOCIETY							
Drug/Narcotic Offenses	14,058	8,601	61.2%	57	0.4%	8,658	61.6%
Gambling Offenses	6	10	166.7%	0	0.0%	10	166.7%
Pornography/Obscene Material	84	17	20.2%	1	1.2%	18	21.4%
Prostitution Offenses	331	265	80.1%	2	0.6%	267	80.7%
Weapon Law Violations	1,782	791	44.4%	28	1.6%	819	46.0%
TOTAL	16,261	9,684	59.6%	88	0.5%	9,772	60.1%
CRIMES AGAINST PROPERTY							
Arson	343	120	35.0%	1	0.3%	121	35.3%
Bribery	2	2	100.0%	0	0.0%	2	100.0%
Burglary/Breaking & Entering	11,396	999	8.8%	81	0.7%	1,080	9.5%
Counterfeiting/Forgery	5,513	1,048	19.0%	71	1.3%	1,119	20.3%
Destruction/Damage/Vandalism of Property	26,477	2,651	10.0%	242	0.9%	2,893	10.9%
Embezzlement	90	9	10.0%	4	4.4%	13	14.4%
Extortion/Blackmail	35	1	2.9%	0	0.0%	1	2.9%
Fraud Offenses	4,190	526	12.6%	47	1.1%	573	13.7%
Larceny/Theft Offenses	61,978	13,106	21.1%	584	0.9%	13,690	22.1%
Motor Vehicle Theft	6,612	570	8.6%	104	1.6%	674	10.2%
Robbery	985	246	25.0%	8	0.8%	254	25.8%
Stolen Property Offenses	1,324	651	49.2%			662	50.0%
TOTAL	118,945	19,929	16.8%	1,153		21,082	17.7%
GRAND TOTAL	157,621	39,039	24.8%	2,290	1.5%	41,329	26.2%

NOTE: An offense cleared in 2002 may have occurred in a previous year.



GANG ACTIVITY

NOTE: Not all agencies reported their gang statistics to BCI. Agencies not listed in the chart below failed to report their data to BCI. This report reflects gang activity in Utah as far as it is completely and accurately reported by local law enforcement agencies to the Utah Bureau of Criminal Identification.

Agency A						
Beaver County Sheriff			ault eft			
Beaver County Sheriff		b pe	SSS			
Beaver County Sheriff		ery pin lit	e A ny/	se Se By ing	, ا پر اچ	
Beaver County Sheriff		pe dha dha sau	npl rce	ens fens ive-	affi	Other
Big Wafer Marshal	Agency	Ra Ric Ro As	Sir Stc	\$ £ 5	שׁ בַּ	를 풀 은
Box Elder County Sheriff	Beaver County Sheriff	0 0 0 0		0 0	0 0	
EYU PD	Big Water Marshal					-
CEU PD 0 <td>•</td> <td></td> <td></td> <td></td> <td></td> <td></td>	•					
Daggett County Sheriff						
Davis County SO**						
Emery County Sheriff						
Ephraim PD	Davis County SO**			17 0	0 98	54 367 626
Faminignon PD	Emery County Sheriff					
Garfield County Sheriff	•					
Heber City PD	Farmington PD			0 0		
Juab County SO	Garfield County Sheriff					
Kamas PD	Heber City PD			5 0		
Kanab PD	,	0 0 0 0	0 0 0 0	0 0	0 0	0 0 0
Kaysville PD	Kamas PD	0 0 0 0	0 0 0 0	0 0	0 0	0 0 0
Layton PD	Kanab PD	0 0 0 0	0 0 0 0	0 0	0 0	0 0 0
Logan PD***	Kaysville PD	0 0 0 0	0 2 0 0	0 0	2 0	0 1 5
Mapleton PD 0 <th< td=""><td> ,</td><td>0 0 0 4</td><td>1 4 3 1</td><td>2 0</td><td>45 0</td><td></td></th<>	,	0 0 0 4	1 4 3 1	2 0	45 0	
Midvale PD [‡] 0 0 2 0 7 1 111 0 0 3 0 44 4 0 31 Moab PD 0	Logan PD***	12 0 2 3	24 24 14 8	4 0	22 19	15 23 170
Moab PD 0 </td <td>Mapleton PD</td> <td>0 0 0 0</td> <td>0 0 0 0</td> <td>0 0</td> <td>0 0</td> <td>0 0 0</td>	Mapleton PD	0 0 0 0	0 0 0 0	0 0	0 0	0 0 0
Morgan County Sheriff 0	Midvale PD [‡]	0 2 0 7	1 11 0 0	3 0	44 4	0 31 103
Murray PD [‡] 0 1 1 0 0 3 3 0 0 0 17 0 0 7 North Ogden PD 0 </td <td>Moab PD</td> <td>0 0 0 0</td> <td>0 0 0 0</td> <td>0 0</td> <td>0 0</td> <td>0 0 0</td>	Moab PD	0 0 0 0	0 0 0 0	0 0	0 0	0 0 0
North Ogden PD		0 0 0 0	0 0 0 0	0 0	0 0	0 0 0
Ogden-Weber Metro Gang Unit 2 1 3 3 27 7 20 3 0 13 6 46 34 2 144 Parowan PD 0 <td>Murray PD[‡]</td> <td>1 1 0 0</td> <td>3 3 0 0</td> <td>0 0</td> <td>17 0</td> <td>0 7 32</td>	Murray PD [‡]	1 1 0 0	3 3 0 0	0 0	17 0	0 7 32
Parowan PD 0	North Ogden PD	0 0 0 0	0 0 0 0	0 0	2 0	1 1 4
Payson PD 0	Ogden-Weber Metro Gang Unit	1 3 3 27	7 20 3 0	13 6	46 34	2 144 311
Perry PD 0<	Parowan PD	0 0 0 0	0 0 0 0	0 0	0 0	0 0 0
Pleasant View PD 0	Payson PD	0 0 0 0	0 0 0 0	0 3	6 0	0 0 9
Salem/ Woodland Hills PD 0 <td>Perry PD</td> <td>0 0 0 0</td> <td>0 0 0 0</td> <td>0 0</td> <td>0 0</td> <td>0 0 0</td>	Perry PD	0 0 0 0	0 0 0 0	0 0	0 0	0 0 0
Sandy PD [‡] 0 2 5 1 16 2 4 5 5 13 1 11 24 1 130 Salt Lake City PD [‡] 3 1 10 1 64 7 60 4 12 24 53 3,870 22 16 141 SLCC PD 0	Pleasant View PD	0 0 0 0	0 0 0 0	0 0	0 0	0 0 0
Salt Lake City PD [‡] 3 1 10 1 64 7 60 4 12 24 53 3,870 22 16 141 SLCC PD 0		0 0 0 0	0 0 0 0	0 0	0 0	0 0 0
SLCC PD 0 </td <td>Sandy PD[‡]</td> <td>2 5 1 16</td> <td>2 4 5 5</td> <td>13 1</td> <td>11 24</td> <td>1 130 220</td>	Sandy PD [‡]	2 5 1 16	2 4 5 5	13 1	11 24	1 130 220
Salt Lake County Sheriff† 0 1 4 0 20 11 27 3 8 8 2 14 11 4 150 South Jordan PD† 0 0 0 0 0 0 0 0 5 1 0 2 South Ogden PD 0	Salt Lake City PD [‡]	1 10 1 64	7 60 4 12	24 53	3,870 22	16 141 4,288
South Jordan PD [‡] 0 0	SLCC PD	0 0 0 0	0 0 0 0	0 0	0 0	0 0 0
South Ogden PD 0	Salt Lake County Sheriff [‡]	1 4 0 20	1 27 3 8	8 2	14 11	4 150 263
South Salt Lake PD 0 0 5 0 0 1 2 1 1 3 4 6 4 0 10 Spanish Fork PD 0	South Jordan PD [‡]	0 0 0 0	0 0 0 0	3 0	5 1	0 2 11
Spanish Fork PD 0	South Ogden PD	0 0 0 0	0 0 0 0	0 0	0 0	0 0 0
Springville PD 0	South Salt Lake PD	0 5 0 0	1 2 1 1	3 4	6 4	0 10 37
	Spanish Fork PD	0 0 0 0	0 0 0 0	0 0	0 0	0 0 0
	Springville PD	0 0 0 0	0 0 0 0	0 0	0 0	0 1 1
Sunset PD 0 0 0 0 0 0 0 0 0 0 0 0 0 0 0 0 0 0	Sunset PD	0 0 0 0	0 0 0 0	0 0	0 0	0 0 0
SUU PD 0 0 0 0 0 0 0 0 0 0 0 0 0 0 0	SUU PD	0 0 0 0	0 0 0 0	0 0	0 0	0 0 0
Tremonton PD 0 0 0 0 0 0 0 0 0 0 0 0 0 1	Tremonton PD	0 0 0 0	0 0 0 0	0 0	0 0	0 1 1
U of U PD [‡] 0 0 0 0 0 0 0 0 0 0 0 0	U of U PD [‡]	0 0 0	0 0 0 0	0 0	0 0	0 0 0
Utah County Sheriff 0 0 0 0 2 26 0 4 1 2 0 0 2 0 0	Utah County Sheriff	0 0 0 2	26 0 4 1	2 0	0 2	0 0 37
Wayne County Sheriff 0 0 0 0 0 0 0 0 0 0 0 0 0 0	Wayne County Sheriff	0 0 0 0	0 0 0 0	0 0	0 0	0 0 0
Weber County Sheriff 0 0 0 0 0 0 3 0 0 0 3 0 0 0	Weber County Sheriff	0 0 0 0	0 3 0 0	0 0	3 0	0 0 6
West Bountiful PD 0 0 0 0 0 0 0 0 0 0 0 0 0 0	West Bountiful PD	0 0 0 0	0 0 0 0	0 0	0 0	0 0 0
West Jordan PD [‡] 0 0 7 0 8 4 3 1 3 14 0 5 6 1 39	West Jordan PD [‡]	0 7 0 8	4 3 1 3	14 0	5 6	1 39 91
West Valley City PD [‡] 0 3 5 0 6 2 23 5 4 20 5 8 11 2 78				20 5		
					4,134 277	112 1,167 6,621

Including Brigham City PD, Box Elder CO SO, Tremonton PD, Perry PD, and Willard PD

Representing gang activity in unincorporated county and cities which also have PD's Includes Logan PD, Cache County SO, North Park PD, and Smithfield PD

Data submitted by the Salt Lake Area Gang Project

GANG ACTIVITY

Age of Gang Related Arrestees						
Age of Arrestee	Male	Female	Total			
Under 10	0	1	1			
10 to 12	0	3	3			
13 to 14	26	2	28			
15	9	3	12			
16	20	0	20			
17	22	10	32			
18	58	7	65			
19	132	9	141			
20	113	6	119			
21	136	5	141			
22	116	2	118			
23	123	16	139			
24	95	17	112			
25 +	599	34	633			
TOTAL	1,449	115	1,564			

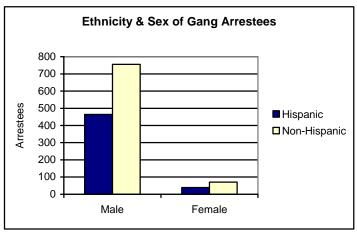
Race and Sex of Gang Arrestees						
Race	Male	Female	TOTAL			
White	1,092	97	1,189			
Black	63	3	66			
American Indian or Alaskan Native	18	1	19			
Asian or Pacific Islander	19	2	21			
TOTAL	1,192	103	1,295			

Not all agencies track the race of their gang arrestees

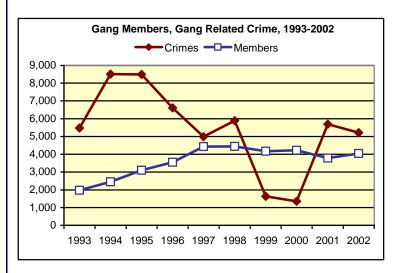
Race & Sex of Gang Arrestees						
1,200 T					■White	
1,000	\blacksquare				\dashv	
800	+				■Black	
600	+				\dashv	
400	+				■ Amer. Indian or	
200	+				Alaskan Nat.	
0			_		☐ Asian or Pac.	
	N	Male		Female	Islander	
	800 - 600 - 400 - 200 -	1,200 1,000 800 600 400 200	1,200 1,000 800 600 400 200	1,200 1,000 800 600 400 200	1,200 1,000 800 600 400 200	

Ethnicity and Sex of Gang Arrestees						
Ethnicity Male Female Total						
Hispanic	465	39	504			
Non-Hispanic	755	71	826			
TOTAL	1,220	110	1,330			

Not all agencies track the ethnicity of their gang arrestees



SALT LAKE AREA GANG PROJECT

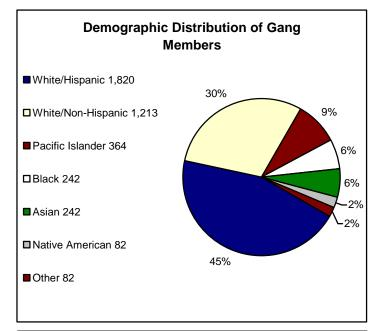


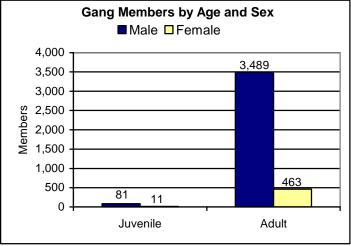
Because the majority of gang crimes reported are in the Salt Lake County area, the figures on this page represent data from the Salt Lake Area Gang Project only, and do not reflect totals from the preceding pages. Jurisdictions included on this page are: Midvale PD, Murray PD, Salt Lake City PD, South Salt Lake PD, Salt Lake Co. S.O., Sandy PD, West Jordan PD, West Valley PD and the U. of U. PD

A change in the procedures used for gathering graffiti totals in 2001 accounts for the dramatic increase in gang related crimes in 2001.

Gang Related Crimes – Comparison of 2001 and 2002						
Gang Related Offense	2001	2002	Percent Change			
Homicide	5	3	-40.00%			
Rape	2	8	300.00%			
Kidnaping	1	2	100.00%			
Burglary	43	31	-27.91%			
All Assaults	214	254	18.69%			
Robbery	31	39	25.81%			
Larceny/Theft	23	19	-17.39%			
Stolen Vehicle	53	33	-37.74%			
Drug	66	83	25.76%			
Liquor	13	24	84.62%			
Weapons Offense	66	88	33.33%			
Drive-by Shooting	16	65	306.25%			
Graffitti	4,859	3,980	-18.09%			
Other*	299	588	96.66%			
Total	5,691	5,217	-8.33%			

*Crimes such as stolen property, sex offenses, obstruction of police, property vandalism (other than graffiti), etc.





GLOSSARY

ADULT: An individual 18 years of age or older.

AGGRAVATED ASSAULT: The FBI's Uniform Crime Reporting Program defines Aggravated Assault as: "An unlawful attack by one person upon another wherein the offender uses a weapon or displays it in a threatening manner, or the victim suffers obvious severe or aggravated bodily injury involving apparent broken bones, loss of teeth, possible internal injury, severe laceration, or loss of consciousness." See also, Simple Assault

ALL OTHER OFFENSES: Agencies that submit Summary Based data record all arrests that cannot be categorized under any other Part II Category in "All Other Offenses." Such arrests can include, but are not limited to, the crimes of: Anarchism, Bigamy and Polygamy, Blackmail, Bribery, Contempt of Court, Contributing to Juvenile Delinquency, Kidnaping, Marriage within Prohibited Degrees, Perjury, Possession of Burglary Tools, Possession of Narcotic Paraphernalia, Riot, and Trespass.

AMERICAN INDIAN OR ALASKAN NATIVE - RACE: A person having origins in any of the original peoples of North America, and who maintains cultural identification through tribal affiliation or community recognition. The other three categories of race are White, Black, and Asian or Pacific Islander. *From the FBI's Uniform Crime Reporting Handbook*

ARSON: The FBI's Uniform Crime Reporting Program defines Arson as: "Unlawfully and intentionally damaging, or attempting to damage, any real or personal property by fire or incendiary device."

ASIAN OR PACIFIC ISLANDER - RACE: A person having origins in any of the original peoples of the Far East, Southeast Asia, the Indian subcontinent, or the Pacific Islands. The other three categories of race are White, Black, and American Indian or Alaskan Native. *From the FBI's Uniform Crime Reporting Handbook*

BAD CHECKS: Knowingly and intentionally writing and/or negotiating checks drawn against insufficient or nonexistent funds. Includes fraudulent checks and insufficient funds checks but not counterfeited checks or forged checks. From the FBI's Uniform Crime Reporting Handbook, NIBRS Edition

BLACK - RACE: A person having origins in any of the black racial groups of Africa. The other three categories of race are White, American Indian or Alaskan Native, and Asian or Pacific Islander. *From the FBI's Uniform Crime Reporting Handbook*

BLACKMAIL: see Extortion/Blackmail

BRIBERY: The offering, giving, receiving, or soliciting of any thing of value (i.e., a bribe, gratuity, or kickback) to sway the judgment or action of a person in a position of trust or influence. *From the FBI's Uniform Crime Reporting Handbook, NIBRS Edition*

BURGLARY: The FBI's Uniform Crime Reporting Program defines Burglary as: "The unlawful entry into a building or other structure with the intent to commit a felony or a theft."

CLEARANCE - incidents may be cleared by arrest or by exceptional means.

Clearance by Arrest. The FBI's Uniform Crime Reporting Program states that "an offense is cleared by arrest or solved for crime reporting purposes when at least one person is: 1) arrested, 2) charged with the commission of the offense; and 3) turned over to the court for prosecution (whether following arrest, court summons, or police notice). Although no physical arrest is made, a clearance when the offender is a person under 18 years of age and is cited to appear in juvenile court or before other juvenile authorities."

Clearance by Exception: The FBI's Uniform Crime Reporting Program states that "In certain situations, law enforcement is not able to follow the three outlined steps under 'clearance by arrest' to clear offenses known to them." However, "if the following questions can be answered 'yes,' the offense is considered to be 'Cleared by Exception.'"

- 1. Has the investigation definitely established the identity of the offender?
- 2. Is there enough information to support an arrest, charge, and turning over to the court for prosecution?
- 3. Is the exact location of the offender known so that the subject could be taken into custody now?
- 4. Is there some reason outside law enforcement control that precludes arresting, charging, and prosecuting the offender?

Some examples of exceptional clearance situations:

- Death of the offender (suicide, killed by law enforcement, murder-suicide situation, natural causes)
- Deathbed confession by offender
- Offender already in custody or serving sentence for another offense
- Extradition denied
- Victim refuses to cooperate in prosecution
- The handling of a juvenile offender to his/her parents in instances involving minor offenses where no referral is made to juvenile court

The preceding from the "Uniform Crime Reporting Handbook," pages 41 and 42.

COUNTERFEITING/FORGERY: The altering, copying, or imitation of something, without authority or right, with the intent to deceive or defraud by passing the copy or thing altered or imitated as that which is original or genuine; or the selling, buying, or possession of an altered, copied, or imitated thing with the intent to deceive or defraud. *From the FBI*'s *Uniform Crime Reporting Handbook, NIBRS Edition*

CRIME RATE PER 1,000: Number of crimes committed for every 1,000 residents. Breaking down the number of crimes by size of population is one way to gauge how an agency's crime rates compare with those of other agencies. Crime Rate per 1,000 is calculated by dividing the agency's number of crimes by the agency's population, and multiplying the result by 1,000. ((Crimes/Population)*1,000)

CURFEW/LOITERING/VAGRANCY VIOLATIONS: The violation of a court order, regulation, ordinance, or law requiring the withdrawal of persons from the streets or other specified areas; prohibiting persons from remaining in an area or place in an idle or aimless manner; or prohibiting persons from going from place to place without visible means of support. *From the FBI's Uniform Crime Reporting Handbook, NIBRS Edition*

DANGEROUS NONNARCOTIC DRUGS: According to the Federal Bureau of Investigation's Uniform Crime Reporting Program, the drug category "Dangerous Nonnarcotic Drugs" includes drugs such as barbiturates, benzedrine, etc.

DESTRUCTION / DAMAGE / VANDALISM OF PROPERTY: To willfully or maliciously destroy, damage, deface, or otherwise injure real or personal property without the consent of the owner or the person having custody or control of it. *From the FBI's Uniform Crime Reporting Handbook, NIBRS Edition*

DISORDERLY CONDUCT: Any behavior that tends to disturb the public peace or decorum, scandalize the community, or shock the public sense of morality. *From the FBI's Uniform Crime Reporting Handbook, NIBRS Edition*

DRIVING UNDER THE INFLUENCE: Driving or operating a motor vehicle or common carrier while mentally or physically impaired as the result of consuming an alcoholic beverage or using a drug or narcotic. This offense includes driving while intoxicated and operating a bus, train, streetcar, boat, etc., while under the influence. *From the FBI's Uniform Crime Reporting Handbook, NIBRS Edition*

DRUG/NARCOTIC OFFENSES: The violation of laws prohibiting the production, distribution, and/or use of certain controlled substances and the equipment or devices utilized in their preparation and/or use. *From the FBI's Uniform Crime Reporting Handbook, NIBRS Edition*

DRUNKENNESS: To drink alcoholic beverages to the extent that one's mental faculties and physical coordination are substantially impaired. Included are drunk and disorderly, common drunkard, habitual drunkard, and intoxication. *From the FBI's Uniform Crime Reporting Handbook, NIBRS Edition*

EMBEZZLEMENT: The unlawful misappropriation by an offender to his/her own use or purpose of money, property, or some other thing of value entrusted to his/her care, custody, or control. *From the FBI's Uniform Crime Reporting Handbook, NIBRS Edition*

EXTORTION/BLACKMAIL: To unlawfully obtain money, property, or any other thing of value, either tangible or intangible, through the use or threat of force, misuse of authority, threat of criminal prosecution, threat of destruction of reputation or social standing, or through other coercive means. *From the FBI's Uniform Crime Reporting Handbook, NIBRS Edition*

FAMILY OFFENSES, NON-VIOLENT: Unlawful, non-violent acts by a family member (or legal guardian) which threaten the physical, mental, or economic well-being or morals of another family member and which are not classifiable as other offenses, such as Assault, Incest, Statutory Rape, etc. This offense includes: abandonment, desertion, neglect, non-support, non-violent abuse, and non-violent cruelty to other family members. It also includes the non-payment of court-ordered alimony, as long as it is not considered to be "Contempt of Court" within the reporting jurisdiction. *From the FBI's Uniform Crime Reporting Handbook, NIBRS Edition*

FORCIBLE FONDLING: The touching of the private body parts of another person for the purpose of sexual gratification, forcibly and/or against that person's will; or, not forcibly or against the person's will where the victim is incapable of giving consent because of his/her youth or because of his/her temporary or permanent mental incapacity. For Incident Based Reporting (IBR) purposes, this falls under the category of "Sex Offenses, Forcible." *From the FBI's Uniform Crime Reporting Handbook, NIBRS Edition*

FORCIBLE RAPE: The carnal knowledge of a person, forcibly and/or against that person's will; or not forcibly or against the person's will where the victim is incapable of giving consent because of his/her temporary or permanent mental or physical incapacity (or because of his/her youth.) For Incident Based Reporting (IBR) purposes, this falls under the category of "Sex Offenses, Forcible." *From the FBI's Uniform Crime Reporting Handbook, NIBRS Edition*

FORCIBLE SODOMY: Oral or anal sexual intercourse with another person, forcibly and/or against that person's will, or not forcibly or against the person's will where the victim is incapable of giving consent because of his/her youth or because of his/her temporary or permanent mental or physical incapacity. For Incident Based Reporting (IBR) purposes, this falls under the category of "Sex Offenses, Forcible." From the FBI's Uniform Crime Reporting Handbook, NIBRS Edition

FRAUD: The intentional perversion of the truth for the purpose of inducing another person or other entity in reliance upon it to part with some thing of value or to surrender a legal right. From the FBI's Uniform Crime Reporting Handbook, NIBRS Edition

GAMBLING OFFENSES: To unlawfully bet or wager money or something else of value; assist, promote, or operate a game of chance for money or some other stake; possess or transmit wagering information; manufacture, sell, purchase, possess, or transport gambling equipment, devices, or goods; or tamper with the outcome of a sporting event or contest to gain a gambling advantage. *From the FBI's Uniform Crime Reporting Handbook, NIBRS Edition*

GROUP A OFFENSES: Agencies that submit data using the Incident Based Reporting (IBR) system submit detailed data on 22 "Group A" Offenses, which include: Arson, Assault Offenses, Bribery, Burglary, Counterfeiting/Forgery, Destruction/Damage/Vandalism of Property, Drug/Narcotic Offenses, Embezzlement, Extortion/Blackmail, Fraud Offenses, Gambling Offenses, Homicide Offenses, Kidnaping/Abduction, Larceny/Theft Offenses, Motor Vehicle Theft, Pornography/Obscene Material, Prostitution Offenses, Robbery, Sex Offenses (Forcible), Sex Offenses (Non-forcible), Stolen Property Offenses, and Weapon Law Violations. In contrast, agencies that submit data using the Summary Based Reporting system only submit detailed data on the eight "Index Crimes." (IBR agencies also submit arrest data on 10 "Group B Offenses.")

GROUP B OFFENSES: Agencies that submit data using the Incident Based Reporting (IBR) system submit arrest data on the 11 "Group B Offenses" of Bad Checks, Curfew/Loitering/Vagrancy Violations, Disorderly Conduct, DUI, Drunkenness, Family Offenses (Non-violent), Liquor Law Violations, Peeping Tom, Runaways, Trespass, and All Other Offenses. (IBR agencies also submit detailed data on 22 "Group A Offenses.")

HATE CRIME: The FBI's Uniform Crime Reporting Program defines Hate Crime as: "A criminal offense committed against a person or property which is motivated, in whole or in part, by the offender's bias against a race, religion, ethnic/national origin group, or sexual orientation group."

HISPANIC - ETHNICITY: All persons of Mexican, Puerto Rican, Cuban, Central or South American, or other Spanish culture or origin, regardless of race. The other category of ethnicity is Non-Hispanic. *From the FBI's Uniform Crime Reporting Handbook*

HOMICIDE: The FBI's Uniform Crime Reporting Program defines Homicide as: "The willful (non-negligent) killing of one human being by another."

INCEST: Non-forcible sexual intercourse between persons who are related to each other within the degrees wherein marriage is prohibited by law. For Incident Based Reporting (IBR) purposes, this falls under the category of "Sex Offenses, Non-forcible." *From the FBI's Uniform Crime Reporting Handbook, NIBRS Edition*

INCIDENT BASED REPORTING: Incident Based Reporting (IBR) uses computer technology and a more detailed data base to collect details about the offenses, victims, offenders, property, and arrests involved in each crime incident. Because it gathers more detailed data than the traditional Summary Based Reporting Program, it is possible to analyze various aspects of the crime which is occurring in our society, and provide law enforcement administrators, elected officials, and other planners and policy makers with the precise information they need.

INDEX CRIMES: According to the Federal Bureau of Investigation's Uniform Crime Reporting Program, "Index Crimes" (also referred to as "Part I Crimes") are the offenses of Homicide, Rape, Robbery, Aggravated Assault, Burglary, Larceny/Theft, Motor Vehicle Theft, and Arson.

INTIMIDATION: To unlawfully place another person in reasonable fear of bodily harm through the use of threatening words and/or other conduct, but without displaying a weapon or subjecting the victim to actual physical attack. *From the FBI's Uniform Crime Reporting Handbook, NIBRS Edition*

JUVENILE: Any individual 17 years of age or younger.

KIDNAPING / ABDUCTION: The unlawful seizure, transportation, and/or detention of a person against his/her will, or of a minor without the consent of his/her custodial parent(s) or legal guardian. *From the FBI's Uniform Crime Reporting Handbook, NIBRS Edition*

LARCENY/THEFT: The FBI's Uniform Crime Reporting Program defines Larceny/Theft as: "The unlawful taking, carrying, leading, or riding away of property from the possession, or constructive possession, of another person."

LIQUOR LAW VIOLATIONS: The violation of laws or ordinances prohibiting the manufacture, sale, purchase, transportation, possession, or use of alcoholic beverages. Does not include the separate offenses of Driving Under the Influence and Drunkenness. *From the FBI's Uniform Crime Reporting Handbook, NIBRS Edition*

MANSLAUGHTER BY NEGLIGENCE: The FBI's Uniform Crime Reporting Program defines Manslaughter by Negligence as: "The killing of another person through gross negligence."

MOTOR VEHICLE: A self-propelled vehicle that runs on land surface and not on rails.

MOTOR VEHICLE THEFT: The FBI's Uniform Crime Reporting Program defines Motor Vehicle Theft as: "The theft of a Motor Vehicle."

Theft is defined as: "The unlawful taking, carrying, leading, or riding away of property from the possession, or constructive possession, of another person." A Motor Vehicle is defined as: "A self-propelled vehicle that runs on land surface and not on rails."

MURDER: see Homicide

NON-HISPANIC - ETHNICITY: All persons, regardless of race, who do not fit the definition of the Hispanic ethnic group. *From the FBI's Uniform Crime Reporting Handbook*

OFFENSES AGAINST FAMILY AND CHILDREN: Unlawful, non-violent acts by a family member (or legal guardian) which threaten the physical, mental, or economic well-being or morals of another family member and which are not classifiable as other offenses, such as Assault, Incest, Statutory Rape, etc. This offense includes: abandonment, desertion, neglect, non-support, non-violent abuse, and non-violent cruelty to other family members. It also includes the non-payment of court-ordered alimony, as long as it is not considered to be "Contempt of Court" within the reporting jurisdiction. *From the FBI's Uniform Crime Reporting Handbook, NIBRS Edition*

OPIUM OR COCAINE AND THEIR DERIVATIVES: According to the Federal Bureau of Investigation's Uniform Crime Reporting Program, the drug category "Opium or Cocaine and Their Derivatives" includes the drugs of opium, cocaine, morphine, heroin, codeine, and other similar narcotics.

PART I CRIMES: According to the Federal Bureau of Investigation's Uniform Crime Reporting Program, "Part I Crimes" (also referred to as "Index Crimes") are the offenses of Homicide, Rape, Robbery, Aggravated Assault, Burglary, Larceny/Theft, Motor Vehicle Theft, and Arson. See also Part II Crimes.

PART II CRIMES: According to the Federal Bureau of Investigation's Uniform Crime Reporting Program, "Part II Crimes" encompass all other crime classifications outside those defined as Part I offenses. Agencies that submit Summary Based data collect only arrest data for Part II Crimes. Part II crimes include: Simple Assaults, Counterfeiting/Forgery, Fraud, Embezzlement, Stolen Property Offenses, Vandalism, Weapons Offenses, Prostitution and Commercialized Vice, Sex Offenses (except rape, prostitution), Drug Abuse Violations, Gambling, Offenses Against the Family and Children, DUI, Liquor Laws, Drunkenness, Disorderly Conduct, Vagrancy, Curfew and Loitering, Runaways (under 18 years of age) and All Other Offenses.

PEEPING TOM: To secretly look through a window, doorway, keyhole, or other aperture for the purpose of voyeurism. *From the FBI's Uniform Crime Reporting Handbook, NIBRS Edition*

PERSONAL WEAPON: Hands, fists, feet, teeth, etc.

PORNOGRAPHY/OBSCENE MATERIAL: The violation of laws or ordinances prohibiting the manufacture, publishing, sale, purchase, or possession of sexually explicit material, e.g., literature, photographs, etc. *From the FBI's Uniform Crime Reporting Handbook, NIBRS Edition*

PROPERTY CRIMES: The offenses of Burglary, Larceny/Theft, Motor Vehicle Theft, and Arson. See also Violent Crimes.

PROSTITUTION OFFENSES: To unlawfully engage in or promote sexual activities for profit. *From the FBI's Uniform Crime Reporting Handbook, NIBRS Edition*

RAPE: The FBI's Uniform Crime Reporting Program defines Rape as: "The carnal knowledge of a person forcibly and/or against that person's will; or not forcibly or against the person's will where the victim is incapable of giving consent because of his/her temporary or permanent mental or physical incapacity (or because of his/her youth)."

ROBBERY: The FBI's Uniform Crime Reporting Program defines Robbery as: "The taking, or attempting to take, anything of value under confrontational circumstances from the control, custody, or care of another person by force or threat of force or violence and/or by putting the victim in fear of immediate harm."

RUNAWAY: A person under 18 years of age who has left home without the permission of his/her parent(s) or legal guardian. *From the FBI's Uniform Crime Reporting Handbook, NIBRS Edition*

SEX OFFENSES, FORCIBLE: Any sexual act directed against another person, forcibly and/or against that person's will; or not forcibly or against the person's will where the victim is incapable of giving consent. In Incident Based Reporting (IBR) this includes the categories of Forcible Rape, Forcible Sodomy, Sexual Assault With an Object, and Forcible Fondling. *From the FBI's Uniform Crime Reporting Handbook, NIBRS Edition*

SEX OFFENSES, NON-FORCIBLE: Unlawful, non-forcible sexual intercourse. In Incident Based Reporting (IBR) this includes the categories of Incest and Statutory Rape. *From the FBI's Uniform Crime Reporting Handbook, NIBRS Edition*

SEX OFFENSES (NOT RAPE, PROSTITUTION): (Except forcible rape, prostitution, and commercialized vice.) Include all offenses against chastity, common decency, morals, and the like, such as: Incest, Indecent Exposure, Indecent Liberties, Sodomy or Crime Against Nature, Statutory Rape (no force), etc. *From the FBI's Uniform Crime Reporting Handbook*

SEXUAL ASSAULT WITH AN OBJECT: To use an object or instrument to unlawfully penetrate, however slightly, the genital or anal opening of the body of another person, forcibly and/or against that person's will; or not forcibly or against the person's will where the victim is incapable of giving consent because of his/her youth or because of his/her temporary or permanent mental or physical incapacity. For Incident Based Reporting (IBR) purposes, this falls under the category of "Sex Offenses, Forcible." *From the FBI's Uniform Crime Reporting Handbook, NIBRS Edition*

SIMPLE ASSAULT: The FBI's Uniform Crime Reporting Program defines Simple Assault as: "All assaults which do not involve the use of a firearm, knife, cutting instrument, or other dangerous weapon and in which there were no serious or aggravated injuries to the victim."

Simple Assault IS NOT considered an "Index Crime," and simple assaults are not included in breakdowns of "Index Crimes," or analyses of aggravated assaults. See the definition of Aggravated Assault.

STATUTORY RAPE: Non-forcible sexual intercourse with a person who is under the statutory age of consent. For Incident Based Reporting (IBR) purposes, this falls under the category of "Sex Offenses, Non-forcible." *From the FBI's Uniform Crime Reporting Handbook, NIBRS Edition*

STOLEN PROPERTY OFFENSES: Receiving, buying, selling, possessing, concealing, or transporting any property with the knowledge that it has been unlawfully taken, as by burglary, embezzlement, fraud, larceny, robbery, etc. *From the FBI's Uniform Crime Reporting Handbook, NIBRS Edition*

SYNTHETIC NARCOTICS: According to the Federal Bureau of Investigation's Uniform Crime Reporting Program, the drug category "Synthetic Narcotics" includes all "manufactured narcotics which can cause true drug addiction (demerol, methadones, etc.)"

THEFT: (also referred to as Larceny, or Larceny/Theft) The FBI's Uniform Crime Reporting Program defines Larceny/Theft as: "The unlawful taking, carrying, leading, or riding away of property from the possession, or constructive possession, of another person."

TOTAL CRIME INDEX: Total number of "Index Crimes" or "Part I Crimes" reported by an agency.

TRESPASS OF REAL PROPERTY: To unlawfully enter land, a dwelling, or other real property. *From the FBI's Uniform Crime Reporting Handbook, NIBRS Edition*

UNIFORM CRIME REPORTING (UCR): A city, county, and state law enforcement program that provides a nationwide view of crime based on the submission of statistics by law enforcement agencies throughout the country. Data submitted in the Summary Based program is mostly limited to the reporting of known "Index Crimes" and criminal arrest data. Data submitted in the Incident Based Reporting (IBR) program gathers more detailed data than does the Summary Based program.

VAGRANCY: see Curfew/Loitering/Vagrancy Violations

VANDALISM: see Destruction/Damage/Vandalism of Property

VIOLENT CRIMES: the offenses of Homicide, Rape, Robbery, and Aggravated Assault. See also Property Crimes.

WEAPON LAW VIOLATIONS: The violation of laws or ordinances prohibiting the manufacture, sale, purchase, transportation, possession, concealment, or use of firearms, cutting instruments, explosives, incendiary devices, or other deadly weapons. *From the FBI's Uniform Crime Reporting Handbook, NIBRS Edition*

WHITE - RACE: A person having origins in any of the original peoples of Europe, North Africa, or the Middle East. The other three categories of race are Black, American Indian or Alaskan Native, and Asian or Pacific Islander. *From the FBI's Uniform Crime Reporting Handbook*



UTAH DEPARTMENT OF PUBLIC SAFETY

Robert L. Flowers Commissioner