
# Department of Public Safety 2008 Grant of Criminal Identification

An annual report of crime statistics in Utah



# **Table of Contents**

Acknowledgements	
2008 Summary Analysis	
Crime Factors	5
Crime Clock	6
Crime Cycle	7
Officers Assaulted	8
Law Enforcement Employees per Agency	
Local Agency Overview	
Estimated Agency Crime Totals	
Arrest Data by Agency	
Arrest Data by Offense	
,	
Index Crimes	
Homicide	30
Rape	34
Robbery	
Aggravated Assault	
Burglary	
Larceny/Theft	
Motor Vehicle Theft	
Hate Crimes	
Property Stolen and Recovered	
r roporty otolon and recovered	
Ten Year Trends	
Index Crimes (Total of all Crimes)	49
Homicide	
Rape	
Robbery	
Aggravated Assault	
Burglary	
Larceny/Theft	
Motor Vehicle Theft	
WOOD VOINOIC THORE	02
Incident Based Reporting (IBR)	
IBR Introduction	53
Agencies Submitting IBR Data	
IBR Offenses by Agency	
IBR Domestic Violence Analysis	
Group B Arrest Data by Agency	
Group B Arrest Data by Agency	
IBR Clearance Rates	
IDIN OICHIAINE NAICS	υS

# **Acknowledgements**

The Department of Public Safety would like to acknowledge and recognize the following law enforcement agencies for their dedication to the UCR/IBR programs. Without their efforts to provide BCI with their crime data, this report would not be possible.

#### **BEAVER COUNTY AGENCIES**

Beaver County Sheriff's Office

#### **BOX ELDER COUNTY AGENCIES**

Box Elder County Sheriff's Office Brigham City PD Perry PD Tremonton PD

#### **CACHE COUNTY AGENCIES**

Cache County Sheriff's Office Cache-Rich Drug Task Force Logan PD North Park PD Smithfield PD Utah State University PD

#### **CARBON COUNTY AGENCIES**

Carbon County Sheriff's Office College of Eastern Utah PD Helper PD Price PD

#### **DAGGETT COUNTY AGENCIES**

Daggett County Sheriff's Office

## **DAVIS COUNTY AGENCIES**

Davis County Sheriff's Office
Bountiful PD
Centerville PD
Clearfield PD
Clinton PD
Davis Metro Narcotics Strike Force
Farmington PD
Kaysville PD
Layton PD
North Salt Lake PD
Sunset PD
Syracuse PD
West Bountiful PD
Woods Cross PD

## **DUCHESNE COUNTY AGENCIES**

Duchesne County Sheriff's Office Roosevelt PD

## **EMERY COUNTY AGENCIES**

Emery County Sheriff's Office

## **GARFIELD COUNTY AGENCIES**

None Submitted

## **GRAND COUNTY AGENCIES**

Grand County Sheriff's Office Moab PD

## **IRON COUNTY AGENCIES**

Iron County Sheriff's Office Brian Head Marshal Cedar City PD Enoch PD Parowan PD Southern Utah University PD

#### JUAB COUNTY AGENCIES

Juab County Sheriff's Office Nephi PD

#### KANE COUNTY AGENCIES

Kane County Sheriff's Office Big Water Marshal Kanab PD

## **MILLARD COUNTY AGENCIES**

Millard County Sheriff's Office

#### **MORGAN COUNTY AGENCIES**

Morgan County Sheriff's Office

## **PIUTE COUNTY AGENCIES**

None Submitted

#### RICH COUNTY AGENCIES

Rich County Sheriff's Office Cache-Rich Drug Task Force

## SALT LAKE COUNTY AGENCIES

Salt Lake County Sheriff's Office Draper PD Granite School District PD Midvale PD Murray PD Salt Lake City PD Sandy PD South Jordan PD South Salt Lake PD Taylorsville PD University of Utah PD Utah Transit Authority DPS West Jordan PD West Valley PD

## SAN JUAN COUNTY AGENCIES

San Juan County Sheriff's Office Blanding PD Monticello PD

## SANPETE COUNTY AGENCIES

Gunnison PD

## **SEVIER COUNTY AGENCIES**

Sevier County Sheriff's Office Richfield PD Salina PD

## **SUMMIT COUNTY AGENCIES**

Summit County Sheriff's Office Park City PD

## **TOOELE COUNTY AGENCIES**

Tooele County Sheriff's Office

Grantsville PD Stockton PD Tooele PD

#### **UINTAH COUNTY AGENCIES**

Uintah County Sheriff's Office Naples PD Vernal PD

#### **UTAH COUNTY AGENCIES**

Utah County Sheriff's Office American Fork/Cedar Hills PD Brigham Young University PD Lehi PD Lindon PD Lone Peak PD Mapleton PD Orem DPS Payson PD Pleasant Grove PD Provo PD Salem PD Santaquin/Genola PD Saratoga Springs PD Spanish Fork PD Springville PD Utah County Attny - Investigations Utah County Major Crimes Task Force Utah Valley University PD

## WASATCH COUNTY AGENCIES

Wasatch County Sheriff's Office Heber City PD

## **WASHINGTON COUNTY AGENCIES**

Washington County Sheriff's Office Hildale PD Hurricane PD Ivins City Public Safety La Verkin PD Leeds PD St. George PD Washington City PD

## WAYNE COUNTY AGENCIES

Wayne County Sheriff's Office

## WEBER COUNTY AGENCIES

Weber County Sheriff's Office Harrisville PD North Ogden PD Ogden PD Pleasant View PD Riverdale PD Roy PD South Ogden PD Weber State University PD

## **UTAH STATE AGENCIES**

Utah Highway Patrol
Utah State Parks and Recreation

# **2008 Summary Analysis**

The population figures used in this book are estimates based on data received from the U.S. Census Bureau. In the *Crime in Utah* editions prior to 1993, BCI used population estimates provided by the FBI. As a result, crime rates published in this report will not be identical to the Utah crime rates used in the FBI publications. The U. S. Census Bureau's web site that gives the population figures and the methodology used is located here: http://www.census.gov.

- In 2008, a total of 96,555 index crimes were committed, which indicates a 2.07% decrease in the overall crime rate from 2007.
- The violent crime rate decreased 4.09% from the previous year; with decreases in the homicide rate (29.09%), rape (3.79%), robbery rate (1.87%), and the aggravated assault rate (4.64%).
- Firearms were used in 34.55% of the homicides reported.
- 21.57% of the homicides reported involved family relationships, 66.67% did not, and in 11.76% the victim/offender relationship was unknown.
- The property crime rate decreased 1.93%.
- The burglary rate decreased 7.86%.
- The larceny rate increased 1.37%.

The value of property stolen amounted to \$96,866,741. Of that amount, \$25,259,165 was recovered, indicating a 26.08% recovery rate.

- Residential burglaries accounted for 65.10% of all burglaries. Of all residential burglaries, 58.73% were known to be committed during daytime hours (6:00 am to 6:00 pm).
- Reported hate crimes decreased from 59 in 2007 to 44 in 2008, a 25.42% decrease.

## **Crime Factors**

In order to produce a meaningful statistical profile of crime within the State of Utah, each law enforcement agency is asked to participate in the Uniform Crime Reporting (UCR) program, reporting data on crimes that became known to law enforcement within their jurisdiction. Utah uses the same offense classifications used in the national UCR program so that the resulting crime statistics are comparable to those compiled across the nation.

In the UCR program, crimes are divided into two categories: Part I Crimes (or "Index Crimes"), which include homicide and non-negligent manslaughter, forcible rape, robbery, aggravated assault, burglary, larceny, motor vehicle theft, and arson; and Part II crimes, which include all other non-traffic offenses. If more than one Part I offense is committed in the same criminal episode, only the most serious offense is reported. Only arrest data is collected on the Part II crimes.

Crime rates in this publication are based on the stable population of the municipality. Although transient populations definitely impact the volume and nature of crime, it is impractical to base crime rate calculations on these fluctuating populations. Therefore, a municipality with high transient populations may have a higher crime rate than another municipality of similar size.

Characteristics of the community influence criminal activity and should be considered when attempting to interpret crime statistics presented herein. Twenty-three Utah law enforcement agencies did not report crime statistics to the state.

Below are some factors which will affect the type and volume of crime that occurs and is subsequently reported in a given location.

- Density and size of the population of the community and of the surrounding area.
- Relative stability of the population, including seasonal, commuter, and other transient populations.
- Composition of the population, particularly with reference to age, sex, and socioeconomic status.
- Economic status, including job availability and mores of the population.
- Climate, including seasonal weather conditions.
- Cultural conditions such as educational levels, recreational opportunities, and religious characteristics.
- Effective strength of law enforcement, including cooperation of neighboring agencies, reservations and federal law enforcement agencies.
- Administrative and investigative emphasis and efficiency of the local law enforcement agency, including the degree of adherence to crime reporting standards.
- Policies of other components of the criminal justice system (i.e., prosecutorial, judicial, correctional, and probational).
- Attitudes of the public toward law enforcement and their crime reporting practices.

This report reflects crime in Utah as far as it is completely and accurately reported by local law enforcement agencies to the Utah Bureau of Criminal Identification.

## **Crime Clock**

## On the average, one INDEX CRIME is reported every 5.46 minutes in the State of Utah.

One **homicide** every 9.36 days

One **rape** every 9.86 hours

One **robbery** every 6.17 hours

One aggravated assault every 2.39 hours

One **burglary** every 37.70 minutes



One **larceny** every 7.54 minutes

One motor vehicle theft every 1.33 hours

One arson every 1.22 days

The Crime Clock should be viewed with care. Being an aggregate representation of UCR data, it is designed to convey the annual reported crime experience by showing the relative frequency in occurrence of the Index Offenses. This mode of display should not be taken to imply a regularity in the commission of the Part I Offenses; rather, it represents the annual ratio of crime to fixed time intervals.

# **Crime Cycle**

## Average number of index crimes reported in a 24 hour period in Utah

Homicides Rapes 0.11 2.43

Robberies 264.53

Agg. Assaults 10.03

Burglaries 38.19



Larcenies 191.01

Motor Vehicle Thefts
18.05
Arsons
0.82

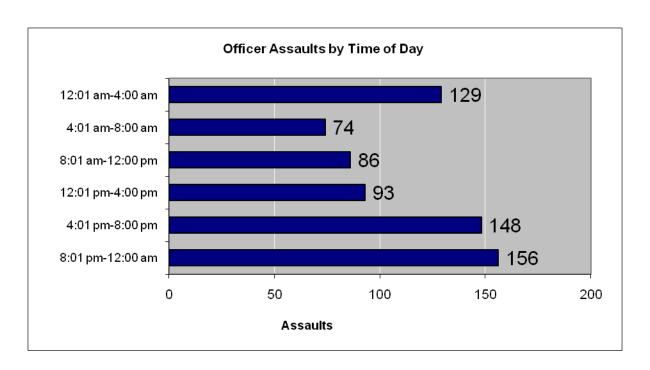
The Crime Cycle should be viewed with care. Being an aggregate representation of UCR data, it is designed to convey the annual reported crime experience by showing the relative frequency in occurrence of the Index Offenses. This mode of display should not be taken to imply a regularity in the commission of the Part I Offenses; rather, it represents the annual ratio of crime to fixed time intervals.

# **Officers Assaulted**

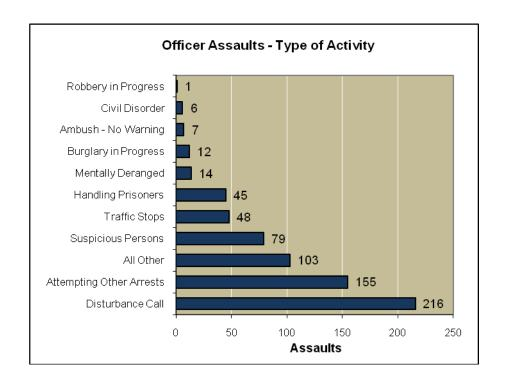
Type of Assignment	
Assignment	Assaults
Two Officer Vehicle	9
One Officer Vehicle - Alone	109
One Officer Vehicle - Assisted	511
Special Assignment - Alone	10
Special Assignment - Assisted	24
Other - Alone	8
Other - Assisted	15
Total	686

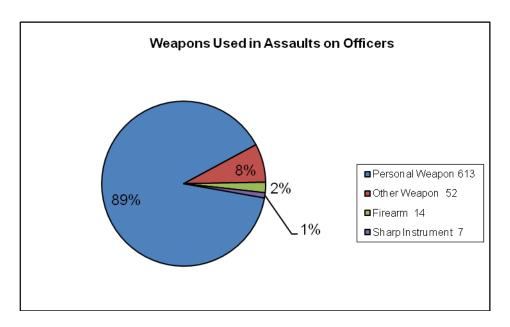
Ass	aults with	Injury
		Percent of
Туре	Number	Total
With Injury	147	21.4%
Without Injury	539	78.6%
Total	686	

Assaults on Officers Cleared - 2005							
Offenses	686						
Cleared	602						
Clearance							
Rate	87.8%						
Note: An offense occurred in a pre	e cleared in 2008 may have evious year.						



## **Officers Assaulted**





NOTE: Personal Weapons consist of hands, feet, teeth, etc

•

Because of law enforcement's differing service requirements and functions as well as the varied demographic traits and characteristics of jurisdictions, use caution when drawing comparisons between agency staffing levels based upon police employment data from the Uniform Crime Reporting (UCR) Program. It must be remembered that the totals given for sworn officers for any particular agency reflect not only the patrol officers on the street but also officers assigned to various other duties such as those in administrative and investigative positions as well as those assigned to special teams.

## Data Collection:

- Each year, law enforcement agencies in Utah report the total number of sworn law enforcement officers and civilians in their agency as of October 31 to the UCR Program.
- The UCR Program defines law enforcement officers as individuals who ordinarily carry a firearm and a badge, have full arrest powers, and are paid from government funds set aside specifically for law enforcement.
- Civilian employees include personnel such as clerks, radio dispatchers, meter attendants, stenographers, jailers, correctional officers, and mechanics, provided that they are full-time employees of the agency.

## Overview:

- In 2008, sworn officers accounted for 61.12% of all law enforcement personnel in Utah.
- The rate of full-time law enforcement employees (civilian and sworn) per 1,000 inhabitants in Utah for 2008 was 2.84; the rate of sworn officers was 1.74 per 1,000. The UCR Program computes these rates by taking the number of employees, dividing by the population of agency's jurisdiction, and multiplying by 1,000.
- Female employees accounted for 49.93% of all full-time civilian law enforcement employees in 2008.
- Males accounted for 92.70% of all full-time sworn law enforcement officers in 2008.

AGENCY	POPULATION	FULL-TIME EMPLOYEES PER 1,000	TOTAL FT LEO	TOTAL FT CIVILIAN	TOTAL
Beaver CO SO	5,345	5.43	16	13	29
Minersville PD	817	1.22	1	0	1
TOTAL BEAVER COUNTY	6,162	4.87	17	13	30
	2,122				
Box Elder CO SO	15,066	5.44	29	53	82
Brigham City PD	18,709	1.60	25	5	30
Garland PD	2,059	1.94	4	0	4
Mantua PD	756	1.32	1	0	1
Perry PD	3,889	1.29	4	1	5
Tremonton PD	6,789	1.77	10	2	12
Willard PD	1,747	1.14	2	0	2
TOTAL BOX ELDER COUNTY	49,015	2.77	75	61	136
Cache CO SO	42.031	2.52	111	24	1.10
	,	3.52	114 57	34 29	148
Cache Rich Drug Task Force Logan PD	0	0.00	9		86
	48,657	0.21	8	1	10 9
North Park PD	12,393	0.73		1	9
Smithfield PD	9,535	0.94	8		
USU PD	0	0.00	12	6	18
TOTAL CACHE COUNTY	112,616	2.49	208	72	280
Carbon CO SO	6,805	4.56	21	10	31
CEU PD	0	0.00	1	0	1
East Carbon PD	1,258	3.18	4	0	4
Helper PD	1,876	3.20	6	0	6
Price PD	8,039	2.36	17	2	19
Wellington PD	1,571	2.55	4	0	4
TOTAL CARBON COUNTY	19,549	3.32	53	12	65
DAGGETT CO SO	938	4.26	3	1	4
Davis CO SO	24,254	16.41	99	299	398
Bountiful PD	44,473	1.19	38	15	53
Centerville PD	15,720	1.27	17	3	20
Clearfield PD	27,851	1.54	31	12	43
Clinton PD	19,855	0.91	17	1	18
Davis Metro Narcotics Strike Force	0	0.00	0	1	1
Farmington PD	17,217	0.93	13	3	16
Kaysville PD	25,820	0.81	19	2	21
Layton PD	65,514	1.53	73	27	100
North Salt Lake PD	13,446	1.34	16	2	18
Sunset PD	4,945	1.82	8	1	9
Syracuse PD	22,195	0.95	19	2	21
West Bountiful PD	5,337	2.06	10	1	11
Woods Cross PD	8,705	1.49	11	2	13
TOTAL DAVIS COUNTY	295,332	2.51	371	371	742

AGENCY	POPULATION	FULL-TIME EMPLOYEES PER 1.000	TOTAL FT LEO	TOTAL FT	TOTAL
Duchesne CO SO	11,836	4.65	20	35	55
Roosevelt PD	5,025	2.39	11	1	12
TOTAL DUCHESNE COUNTY	16,861	3.97	31	36	67
	10,001	0.07	0.	00	0.
EMERY CO SO	10,510	4.09	25	18	43
GARFIELD CO SO	3,895	6.93	6	21	27
Escalante PD	763	2.62	1	1	2
TOTAL GARFIELD COUNTY	4,658	6.23	7	22	29
Grand CO SO	4,468	7.16	17	15	32
Moab PD	5,121	3.91	15	5	20
TOTAL GRAND COUNTY	9,589	5.42	32	20	52
Iron CO CO	0.027	0.71	25	42	70
Iron CO SO	8,037	9.71	35	43	78
Brian Head Marshal  Cedar City PD	127	39.37	5 34	7	5
Enoch PD	28,667 5.085	1.43 0.98	4	1	<u>41</u> 5
Parowan PD	2,624	1.14	3	0	3
SUU PD	0	0.00	4	1	5
TOTAL IRON COUNTY	44,540	3.08	85	52	137
TOTAL INDIA COUNTY	44,340	3.06	63	JŁ	137
Juab CO SO	4,575	5.25	9	15	24
Nephi PD	5,408	2.03	9	2	11
TOTAL JUAB COUNTY	9,983	3.51	18	17	35
Kane CO SO	2,389	10.88	12	14	26
Big Water Marshal**	406	0.00	0	0	0
Kanab PD	3,782	2.38	7	2	9
TOTAL KANE COUNTY	6,577	5.32	19	16	35
MILLARD CO SO	12,082	4.14	25	25	50
MORGAN CO SO	8,669	1.50	11	2	13
PIUTE CO SO	1,404	2.14	3	0	3
RICH CO SO	2,205	4.54	4	6	10
Salt Lake CO SO	232,437	5.42	343	917	1,260
Alta Marshal	374	21.39	4	4	8
Cottonwood Heights PD	35,418	0.00	34	5	39
Dignitary Protection	0	0.00	7	1	8
Draper PD	42,317	0.95	33	7	40
Granite School District PD	0	0.00	17	23	40
Midvale PD	28,129	1.99	46	10	56
Murray PD	46,201	2.03	74	20	94
Salt Lake City PD	181,698	3.19	427	153	580

		FULL-TIME			
AGENCY	POPULATION	EMPLOYEES PER 1,000	TOTAL FT LEO	TOTAL FT CIVILIAN	TOTAL
Sandy PD	96,660	1.44	113	26	139
South Jordan PD	51,131	1.15	50	9	59
South Salt Lake PD	21,607	3.38	58	15	73
Taylorsville PD	58,785	1.02	56	4	60
U of U PD	0	1.02	32	69	101
UTA PD	0	0.00	36	12	48
West Jordan PD	104,447	1.27	97	36	133
West Valley PD	123,447	1.90	188	47	235
TOTAL SALT LAKE COUNTY	1,022,651	2.91	1,615	1,358	2,973
TOTAL SALT LAKE COUNTY	1,022,031	2.91	1,013	1,330	2,913
San Juan CO SO	9,747	3.80	16	21	37
Blanding PD	3,290	1.82	5	1	6
Monticello PD	2,018	1.98	4	0	4
TOTAL SAN JUAN COUNTY	15,055	3.12	25	22	47
Sanpete CO SO	8,752	3.20	23	5	28
Centerfield PD	1,096	0.00	0	0	0
Ephraim PD	5,284	0.95	5	0	5
Fairview PD	1,210	0.83	1	0	1
Fountain Green PD	978	1.02	1	0	1
Gunnison PD	3,016	0.99	3	0	3
Moroni PD	1,327	0.75	1	0	1
Mt. Pleasant PD	2,813	1.07	3	0	3
Spring City PD	1,044	0.00	0	0	0
TOTAL SANPETE COUNTY	25,520	1.65	37	5	42
<u> </u>	40.000	0.00	0.4	44	70
Sevier CO SO	10,383	6.93	31	41	72
Richfield PD	7,217	2.08	13	2	15
Salina PD	2,414	2.49	5	1	6
TOTAL SEVIER COUNTY	20,014	4.65	49	44	93
Summit CO SO	26,628	3.91	53	51	104
Kamas PD	1,492	1.34	2	0	2
Park City PD	7,980	4.89	29	10	39
TOTAL SUMMIT COUNTY	36,100	4.02	84	61	145
Tooele CO SO	16,590	5.36	34	55	89
Grantsville PD	9,049	1.22	9	2	11
Stockton/Rush Valley PD	1,182	0.85	1	0	1
Tooele PD	30,120	1.23	32	5	37
TOTAL TOOELE COUNTY	56,941	2.42	76	62	138
Llintah CO SO	10 405	0.50	30	11	FO
Uintah CO SO  Naples PD	19,495 1,694	2.56	39 6	0	50 6
Vernal PD	8,696	3.54 2.87	22	3	25
TOTAL UINTAH COUNTY	29,885	2.07 2.71	67	14	81
TOTAL OINTAIT COUNTY	29,000	2.11	- 07	14	01

Utah CO SO Lone Peak PD American Fork/Cedar Hills PD BYU PD	<b>OPULATION</b> 47,763	PER 1,000	TOTAL FT LEO	CIVILIAN	TOTAL
Lone Peak PD  American Fork/Cedar Hills PD  BYU PD		8.00	131	251	382
American Fork/Cedar Hills PD BYU PD	26,074	0.84	20	2	22
BYU PD	36,615	1.07	34	5	39
	0	0.00	27	11	38
Lehi PD	46,802	0.88	37	4	41
Lindon City PD	10,466	1.43	14	1	15
Mapleton PD	7,954	1.13	7	2	9
Orem DPS	93,250	1.34	88	37	125
Payson PD	17,429	1.09	17	2	19
Pleasant Grove PD	33,798	0.95	24	8	32
Provo PD	118,581	1.26	101	49	150
Salem PD	6,435	1.55	9	1	10
Santaquin/Genola PD	9,559	1.05	10	0	10
Saratoga Springs PD	16,053	1.12	15	3	18
Spanish Fork PD	31,538	0.98	28	3	31
Springville PD	28,520	1.23	27	8	35
Utah County Major Crimes Task Force*	0	0.00	0	1	1
Utah County Prosec-Investigations	0	0.00	5	2	7
Utah Valley University PD	0	0.00	8	2	10
TOTAL UTAH COUNTY	530,837	1.87	602	392	994
Weestel CO CO	44.000	2.02	25	0	4.4
Wasatch CO SO	11,236	3.92	35	9	44
Heber City PD  TOTAL WASATCH COUNTY	9,830 <b>21,066</b>	2.03 <b>3.04</b>	16 <b>51</b>	4 13	20 <b>64</b>
TOTAL WASATCH COUNTY	21,000	3.04	51	13	04
Washington CO SO	18,743	8.32	41	115	156
Dixie College PD	0	0.00	4	0	4
Hildale PD	1,970	5.58	6	5	11
Hurricane PD	13,321	1.13	11	4	15
Ivins City Public Safety Department	7,870	2.41	17	2	19
La Verkin PD	4,487	0.67	3	0	3
Leeds PD**	764	0.00	0	0	0
St. George PD	72,718	1.93	102	38	140
Washington City PD	17,716	1.19	18	3	21
TOTAL WASHINGTON COUNTY	137,589	2.68	202	167	369
WAYNE CO SO	2,589	1.93	5	0	5
Web 27 00 00	E4 400		-	,	0.5
Weber CO SO	54,139	1.75	94	1	95
Harrisville PD	6,060	1.65	9	1	10
North Ogden PD	17,682	1.07	16	3	19
Ogden PD	82,865	2.00	135	31	166
Pleasant View PD	7,052	1.28	8	1	9
Riverdale PD  Roy PD	8,126	2.83	19	4	23
ROVEU	35,672	1.29	39	7	46

AGENCY	POPULATION	FULL-TIME EMPLOYEES PER 1,000	TOTAL FT LEO	TOTAL FT CIVILIAN	TOTAL
WSU PD	0	0.00	10	1	11
TOTAL WEBER COUNTY	227,487	1.80	356	54	410
Highway Patrol	0	0.00	458	77	535
Parks & Recreation	0	0.00	81	1	82
Wildlife Resources	0	0.00	66	9	75
STATE AGENCY TOTAL	0	0.00	605	87	692
STATE TOTAL	2,736,424	2.84	4,761	3,023	7,784

<sup>\*</sup>Officers working for this agency are employed full-time by other law enforcement agencies

Full-time Law Enforcement Officers – All full-time sworn law enforcement officers who were on the department's payroll as of October 31, 2008 and who work a full-time workweek. This includes the Chief, Sheriff, Commissioner, Superintendent or other sworn department head. This does not include special officers, merchant police or other who are not paid from law enforcement funds.

Full-time Civilian Employees – All full-time civilian employees who were on your department's payroll as of October 31, 2008 and who worked a normal full-time workweek. This includes clerks, records personnel, mechanics, etc. who do not have police powers. It does not include school crossing guards or employees not paid from law enforcement funds.

<sup>\*\*</sup>All officers for this agency are part-time

Data for the Local Agency Overview is compiled from information that the local agencies submit to BCI. Refer to the Glossary section for definitions of the offenses listed below. Offenses are defined according to the FBI Uniform Crime Reporting definitions, which may vary from the state crime statutes.

Agency	Population	Homicide	Rape	Robbery	Aggravated Assault	Burglary	Larceny	Motor Vehicle Theft	Arson	Total Crime Index	Crime Rate Per 1000
Beaver CO SO	5,345	0	0	0	9	16	57	1	0	83	15.53
Minersville PD	817	NDS								0	0.00
Total Beaver County	6,162	0	0	0	9	16	57	1	0	83	13.47
D Fld 00 00	45.000	0	4	0	0	00	454	0		000	45.00
Box Elder CO SO  Brigham City PD	15,066 18,709	0	3	<u>0</u> 5	3 35	60 78	154 421	8 17	1	226 560	15.00
•	·			3	33	70	421	17	1		29.93
Garland PD	2,059	NDS								0	0.00
Mantua PD	756	NDS	1	4	2	6	84	1	0	0 95	0.00
Perry PD	3,889	0	2	1	2						24.43
Tremonton PD  Willard PD	6,789	0		3	10	49	162	11	0	237	34.91
	1,747	NDS	7	9	50	402	024	27		0	0.00
Total Box Elder County	49,015	0	1	9	50	193	821	37	1	1,118	22.81
Cache CO SO	42,031	1	14	0	10	75	408	12	1	521	12.40
Cache Rich Drug Task Force §	0	0	0	0	0	5	1	0	0	6	0.00
Logan PD	48,657	1	16	2	28	158	712	25	3	945	19.42
North Park PD	12,393	0	4	0	5	38	192	4	1	244	19.69
Smithfield PD	9,535	0	2	0	1	37	88	3	1	132	13.84
Utah State University PD	0	0	1	0	0	14	89	0	0	104	0.00
Total Cache County	112,616	2	37	2	44	327	1,490	44	6	1,952	17.33
			_		_						
Carbon CO SO	6,805	0	7	1	7	46	70	12	2	145	21.31
College of Eastern Utah PD	0	0	0	0	0	12	13	0	0	25	0.00
East Carbon PD	1,258	NDS		0	0	40	40	0		0	0.00
Helper PD	1,876	0	0	0	3	12	13	2	1	31	16.52
Price PD	8,039	0	5	0	12	60	328	13	3	421	52.37
Wellington PD  Total Carbon County	1,571	NDS 0	12	1	22	130	424	27	6	622	0.00 <b>31.82</b>
Total Carbon County	19,549	U	12		22	130	424	21	0	022	31.02
Daggett CO SO	938	0	0	1	0	4	20	1	0	26	27.72
Davis CO SO	24.254	0	10	0	22	67	127	9	0	245	10.10
Davis CO SO  Bountiful PD	24,254 44,473	0	10 11	16	22 15	67 127	137 745	27	4	245 946	10.10 21.27
	,										
Centerville PD	15,720	0	2	10	5	120	310	17	0	372 900	23.66
Clearfield PD Clinton PD	27,851 19,855	0	5 7	10	30 6	120 46	705	22	8		32.31
	19,855	0	0	0	0	0	213	10	0	285	14.35
Davis Metro Narcotics Strike Force Farmington PD	17,217	0	2	1	6	38	131	6	1	3 185	0.00 10.75
Kaysville PD	25,820	0	3	1	4	61	359	30	0	458	17.74
Layton PD	65,514	0			48	248	1,690	69	11	2,120	32.36
North Salt Lake PD	·		28	26							
I INOILII SAIL LAKE PD	13,446	0	5	2	8	132	230	18	3	398	29.60

Agency	Population	Homicide	Rape	Robbery	Aggravated Assault	Burglary	Larceny	Motor Vehicle Theft	Arson	Total Crime Index	Crime Rate Per 1000
Syracuse PD	22,195	0	4	0	3	44	279	7	2	339	15.27
West Bountiful PD	5,337	0	3	1	3	33	163	6	0	209	39.16
Woods Cross PD	8,705	0	2	2	4	28	193	14	0	243	27.91
Total Davis County	295,332	1	82	62	155	1,046	5,263	235	29	6,873	23.27
Duchesne CO SO	11,836	0	4	0	13	35	95	11	1	159	13.43
Roosevelt PD	5,025	0	1	1	3	21	142	7	1	176	35.02
Total Duchesne County	16,861	0	5	1	16	56	237	18	2	335	19.87
Emery CO SO	10,510	0	1	2	3	51	95	4	0	156	14.84
Garfield CO SO	3,895	NDS								0	0.00
Escalante PD	763	NDS								0	0.00
Total Garfield County	4,658	NDS								0	0.00
Grand CO SO	4,468	0	0	0	7	21	37	9	0	74	16.56
Moab PD	5,121	0	1	2	14	38	170	5	0	230	44.91
Total Grand County	9,589	0	1	2	21	59	207	14	0	304	31.70
In. 12 00 00	0.007	0	-	4	40	00	75	_		400	00.00
Iron CO SO  Brian Head Marshal	8,037	0	5 0	0	13 0	60	75 25	9	0	163 28	20.28
Cedar City PD	28,667	0	8	3	21	133	682	40	0	887	30.94
Enoch PD	5,085	0	2	0	1	14	14	2	0	33	6.49
Parowan PD	2,624	0	1	1	0	12	14	2	0	30	11.43
Southern Utah University PD	0	0	0	0	0	25	81	4	0	110	0.00
Total Iron County	44,540	0	16	5	35	247	891	57	0	1,251	28.09
Juab CO SO	4,575	0	0	2	3	31	49	3	0	88	19.23
Nephi PD	5,408	0	1	0	6	45	88	15	0	155	28.66
Total Juab County	9,983	0	1	2	9	76	137	18	0	243	24.34
Kane CO SO	2,389	0	4	1	3	34	21	0	0	63	26.37
Big Water Marshal	406	0	0	0	3	3	1	1	0	8	19.70
Kanab PD	3,782	0	0	1	8	16	38	2	0	65	17.19
Total Kane County	6,577	0	4	2	14	53	60	3	0	136	20.68
Millard CO SO	12,082	0	2	2	16	53	199	12	0	284	23.51
Morgan CO SO	8,669	0	1	1	0	12	41	8	0	63	7.27
Piute CO SO	1,404	NDS								0	0.00
Rich CO SO	2,205	0	0	0	2	11	33	1	0	47	21.32
Salt Lake CO SO	232,437	2	72	114	466	1,449	5,981	778	32	8,894	38.26
Alta Marshal	374	NDS			700	1, <del>111</del> 0	0,001	110	<u> </u>	0,094	0.00
Cottonwood Heights PD £	35,418	NDS								0	0.00

Agency	Population	Homicide	Rape	Robbery	Aggravated Assault	Burglary	Larceny	Motor Vehicle Theft	Arson	Total Crime Index	Crime Rate Per 1000
Draper PD	42,317	0	5	3	17	225	682	57	1	990	23.39
Granite School Dist PD	0	0	1	0	12	21	184	1	5	224	0.00
Midvale PD	28,129	0	21	12	50	364	978	207	0	1,632	58.02
Murray PD	46,201	1	19	38	97	517	2,520	191	5	3,388	73.33
Salt Lake City PD	181,698	12	72	486	845	1,991	12,324	1,720	58	17,508	96.36
Sandy PD	96,660	0	19	35	99	586	2,918	222	12	3,891	40.25
South Jordan PD	51,131	0	10	7	27	177	886	53	4	1,164	22.77
South Salt Lake PD	21,607	4	39	61	120	283	1,316	267	4	2,094	96.91
Taylorsville PD	58,785	0	22	70	107	428	2,187	278	6	3,098	52.70
U of U PD	0	0	0	2	4	35	549	15	0	605	0.00
Utah Transit Authority DPS	0	0	0	1	3	0	185	0	0	189	0.00
West Jordan PD	104,447	0	39	29	146	466	2,477	238	16	3,411	32.66
West Valley City PD	123,447	2	96	167	331	780	4,858	758	20	7,012	56.80
Total Salt Lake County	1,022,651	21	415	1,025	2,324	7,322	38,045	4,785	163	54,100	52.90
	<u> </u>			, ,							
San Juan CO SO	9,747	0	2	1	9	11	23	0	0	46	4.72
Blanding PD	3,290	0	0	0	3	3	39	0	0	45	13.68
Monticello PD	2,018	0	0	0	3	6	17	0	0	26	12.88
Total San Juan County	15,055	0	2	1	15	20	79	0	0	117	7.77
Sanpete CO SO	9,796	NDS								0	0.00
Centerfield PD	1,096	NDS	,							0	0.00
Ephraim PD	5,284	NDS								0	0.00
Fairview PD ¥	1,210	1	0	0	0	0	0	0	0	0	0.00
Fountain Green PD	978	NDS								0	0.00
Gunnison PD*	3,016	0	0	0	0	0	0	0	0		
Moroni PD	1,327	NDS			U				0	0	0.00
					U				U		
Mt. Pleasant PD ¥	2.813			0			0	0		0	0.00
	2,813 <b>25,520</b>	1	0	0	0	0	0	0	0		
Mt. Pleasant PD ¥  Total Sanpete County	2,813 <b>25,520</b>	1	0		0	0			0	0	0.00
		1	0		0	0			0	0	0.00
Total Sanpete County	25,520	1 2	0 <b>0</b>	0	0	0	0	0	0	0 1 2	0.00 0.36 <b>0.08</b>
Total Sanpete County  Sevier CO SO	<b>25,520</b> 10,383	1 2 0	0 <b>0</b>	0	0 <b>0</b>	0 <b>0</b> 40	166	7	0 <b>0</b>	0 1 <b>2</b>	0.00 0.36 <b>0.08</b>
Total Sanpete County  Sevier CO SO  Richfield PD	25,520 10,383 7,217	1 2 0	0 0 2 3	0 2	0 0 9	0 0 40 37	166 251	7 8	0 0 2 0	0 1 2 226 302	0.00 0.36 <b>0.08</b> 21.77 41.85
Total Sanpete County  Sevier CO SO  Richfield PD  Salina PD  Total Sevier County	25,520 10,383 7,217 2,414 20,014	1 2 0 0 0 0 0 0 0	0 0 2 3 0 5	0 2 0	0 <b>0</b> 9 1	0 0 40 37 15 92	166 251 76 493	7 8 7 22	0 0 2 0 0	0 1 2 226 302 105 633	0.00 0.36 0.08 21.77 41.85 43.50 31.63
Sevier CO SO Richfield PD Salina PD	25,520 10,383 7,217 2,414	1 <b>2</b> 0 0 0	0 0 2 3 0 5	0 2 0 2	9 1 7	0 0 40 37 15	166 251 76	7 8 7	0 0 2 0 0	0 1 2 226 302 105	0.00 0.36 <b>0.08</b> 21.77 41.85 43.50
Total Sanpete County  Sevier CO SO  Richfield PD  Salina PD  Total Sevier County  Summit CO SO	25,520 10,383 7,217 2,414 20,014	1 2 0 0 0 0 0 0 0 0	0 0 2 3 0 5	0 2 0 2	9 1 7	0 0 40 37 15 92	166 251 76 493	7 8 7 22	0 0 2 0 0	0 1 2 226 302 105 633	0.00 0.36 0.08 21.77 41.85 43.50 31.63
Sevier CO SO Richfield PD Salina PD Total Sevier County  Summit CO SO Kamas PD	25,520 10,383 7,217 2,414 20,014 26,628 1,492	1 2 0 0 0 0 0 NDS	0 0 2 3 0 5	0 2 0 2	9 1 7 17	0 0 40 37 15 92	166 251 76 493	7 8 7 22	0 0 2 0 0 2	0 1 2 226 302 105 633	0.00 0.36 0.08 21.77 41.85 43.50 31.63 22.91 0.00
Sevier CO SO Richfield PD Salina PD Total Sevier County  Summit CO SO Kamas PD Park City PD	25,520  10,383  7,217  2,414  20,014  26,628  1,492  7,980	1 2 0 0 0 0 0 NDS 0	0 0 2 3 0 5 5	0 2 0 2 0	0 0 9 1 7 17	0 40 37 15 92 110	0 166 251 76 493 460	0 7 8 7 22 26	0 0 2 0 0 2	0 1 2 226 302 105 633	0.00 0.36 0.08 21.77 41.85 43.50 31.63 22.91 0.00 66.29
Total Sanpete County  Sevier CO SO Richfield PD Salina PD Total Sevier County  Summit CO SO Kamas PD Park City PD Total Summit County	25,520 10,383 7,217 2,414 20,014 26,628 1,492 7,980 36,100	1 2 0 0 0 0 0 NDS 0 0	0 0 2 3 0 5 5	0 2 0 2 2	0 0 9 1 7 17 9	0 40 37 15 92 110 96 206	166 251 76 493 460 395 855	0 7 8 7 22 26 23 49	0 0 2 0 0 2 2	0 1 2 226 302 105 633 610 0 529 1,139	0.00 0.36 0.08 21.77 41.85 43.50 31.63 22.91 0.00 66.29 31.55
Total Sanpete County  Sevier CO SO Richfield PD Salina PD Total Sevier County  Summit CO SO Kamas PD Park City PD Total Summit County  Tooele CO SO	25,520  10,383 7,217 2,414 20,014  26,628 1,492 7,980 36,100	1 2 0 0 0 0 0 NDS 0 0 0	0 0 2 3 0 5 5 3 8	0 2 0 2 2 0 3 3	9 1 7 17 9 9 18	0 0 37 15 92 110 96 206	166 251 76 493 460 395 855	0 7 8 7 22 26 23 49	0 0 2 0 0 2 0	0 1 2 226 302 105 633 610 0 529 1,139	0.00 0.36 0.08 21.77 41.85 43.50 31.63 22.91 0.00 66.29 31.55
Sevier CO SO Richfield PD Salina PD Total Sevier County  Summit CO SO Kamas PD Park City PD Total Summit County  Tooele CO SO Grantsville PD	25,520  10,383 7,217 2,414 20,014  26,628 1,492 7,980 36,100  17,192 9,049	1 2 0 0 0 0 NDS 0 0 0 0 0 0 0 0 0 0 0 0 0 0 0 0 0 0 0	0 0 2 3 0 5 5 3 8	0 2 0 2 0 2 3 3 6	9 1 7 17 9 18	0 0 37 15 92 110 96 206	166 251 76 493 460 395 855 316	26 23 49	0 0 2 0 0 2 0 0	0 1 2 226 302 105 633 610 0 529 1,139	0.00 0.36 0.08 21.77 41.85 43.50 31.63 22.91 0.00 66.29 31.55 25.83 20.44

Agency	Population	Homicide	Rape	Robbery	Aggravated Assault	Burglary	Larceny	Motor Vehicle Theft	Arson	Total Crime Index	Crime Rate Per 1000
Uintah CO SO	19,495	0	4	0	16	44	164	27	5	260	13.34
Naples PD	1,694	0	0	0	2	3	40	7	0	52	30.70
Vernal PD	8,696	0	8	3	21	55	262	26	2	377	43.35
Total Uintah County	29,885	0	12	3	39	102	466	60	7	689	23.06
Utah CO SO	47,763	0	15	3	33	87	281	27	6	452	9.46
American Fork /Cedar Hills PD	36,615	0	10	8	17	222	1,041	39	2	1,339	36.57
BYU PD	0	0	0	0	0	13	298	6	0	317	0.00
Lehi PD	46,802	1	12	5	4	111	692	30	0	855	18.27
Lindon PD	10,466				See IBR	Data		ı	0	0	0.00
Lone Peak PD	26,074	0	3	1	7	95	219	11	0	336	12.89
Mapleton PD	7,954	0	0	0	0	9	61	6	0	76	9.55
Orem DPS	93,250	2	22	9	32	233	2,217	113	1	2,629	28.19
Payson PD	17,429	0	0	1	3	100	407	37	0	548	31.44
Pleasant Grove PD	33,798	0	5	4	13	54	460	29	2	567	16.78
Provo PD	118,581	1	38	21	124	438	2,410	113	11	3,156	26.61
Salem	6,435	0	0	0	1	30	51	2	0	84	13.05
Santaquin/Genola PD	9,559	0	0	0	2	27	80	5	0	114	11.93
Saratoga Springs PD	16,053	0	2	2	6	30	101	11	1	153	9.53
Spanish Fork PD	31,538	0	5	1	5	108	453	11	2	585	18.55
Springville PD Utah County Major Crimes Task	28,520	0	16	9	12	103	598	22	1	761	26.68
Force	0	0	0	1	1	0	14	0	0	16	0.00
Utah County Attorney-Investigations	0	NDS	; 					1	l	0	0.00
Utah Valley University PD	0	0	0	0	1	2	68	0	0	71	0.00
Total Utah County	530,837	4	128	65	261	1,662	9,453	462	26	12,061	22.72
Wasatch CO SO	11,236	0	3	0	4	22	109	12	1	151	13.44
Heber City PD	9,830	0	5	0	4	15	52	2	1	79	8.04
Total Wasatch County	21,066	0	8	0	8	37	161	14	2	230	10.92
Washington CO SO	18,743	1	3	1	34	37	73	7	2	158	8.43
Dixie College PD	0	NDS			ı			П	ı	0	0.00
Hildale PD	1,970	0	0	0	2	4	0	0	0	6	3.05
Hurricane PD	13,321	0	3	3	24	72	259	25	0	386	28.98
Ivins City Public Safety Department	7,870	0	2	0	4	34	80	0	0	120	15.25
La Verkin	4,487	0	0	0	7	14	28	7	1	57	12.70
Leeds PD	764	0	0	0	0	0	0	0	0	0	0.00
St George PD	72,718	1	20	26	114	446	1,577	100	7	2,291	31.51
Washington City PD	17,716	0	5	2	19	79	343	21	0	469	26.47
Total Washington County	137,589	2	33	32	204	686	2,360	160	10	3,487	25.34
Wayne CO SO	2,589	0	0	0	2	8	62	2	0	74	28.58
Weber CO SO	54,139	1	9	13	20	167	876	65	6	1,157	21.37

Agency	Population	Homicide	Rape	Robbery	Aggravated Assault	Burglary	Larceny	Motor Vehicle Theft	Arson	Total Crime Index	Crime Rate Per 1000
Harrisville PD	6,060	0	0	12	8	26	232	5	0	283	46.70
North Ogden PD	17,682	0	2	2	4	34	163	4	0	209	11.82
Ogden PD	82,865	4	43	134	214	674	3,433	324	22	4,848	58.50
Pleasant View PD	7,052	0	2	1	3	15	90	7	0	118	16.73
Riverdale PD	8,126	1	3	6	4	26	486	8	1	535	65.84
Roy PD	35,672	0	19	7	23	127	660	28	2	866	24.28
South Ogden PD	15,891	0	7	10	8	73	493	17	2	610	38.39
Weber State University PD	0	0	0	0	1	12	39	0	0	52	0.00
Total Weber County	227,487	6	85	185	285	1,154	6,472	458	33	8,678	38.15
Highway Patrol ≈	0	See	Arrest I	Data						0	0.00
Parks & Recreation	0	1	0	0	10	1	51	0	0	63	0.00
Wildlife Resources	0	NDS	3							0	0.00
STATE AGENCY TOTAL	0	1	0	0	10	1	51	0	0	63	0.00
STATE TOTAL	2,736,424	39	888	1,419	3,661	13,941	69,719	6,590	298	96,555	35.29

<sup>§</sup> Task force agencies are comprised of officers from various agencies within these counties.

<sup>£</sup> Cottonwood Heights became operational September 1, 2008. Prior to this date the statistics were included with the Salt Lake County Sheriff's Office.

<sup>\*</sup> Gunnison PD submitted data, but due to computer problems the data was incorrect, therefore it is not included in this report.

<sup>¥</sup> This agency did not submit statistical data, however, a homicide occurred in their jurisdiction.

<sup>≈</sup> Utah Highway Patrol only collects data on arrests - see arrest data.

If an agency submitted 3 or more months of data, but fewer than 12, the estimation is based on the reports that the agency did submit. The total number of crimes for each category (rape, robbery, etc.) is estimated by multiplying the reported number of crimes in that category by 12/N, where N is the number of months for which reports exist. This formula was not used for homicides, as BCI gathers homicide data from all agencies, regardless of whether or not they submit UCR data.

For agencies that submitted no data at all to BCI, estimated crime rates were based on agencies which are considered to be those in the same population group as the non-submitting agency, and which submitted a full 12 months of data. Thus, if all the fully-submitting agencies in the same population group averaged N number of rapes per 1,000 population, it was estimated that the non-submitting agency in the same population group also had N number of rapes per 1,000 population. The same process was repeated for robbery, aggravated assault, etc. It was not used for homicides, as BCI gathers homicide data from all agencies, regardless of whether or not they submit UCR data. Estimation was also not calculated on the arson data.

Agency	Population	Homicide	Rape	Robbery	Aggravated Assault	Burglary	Larceny	Motor Vehicle Theft	Arson	Total Crime Index	Crime Rate Per 1000
Beaver CO SO	5,345	0	0	0	9	16	57	1	0	83	15.53
Minersville PD	817	0	0	0	1	5	26	1	0	33	40.39
Total Beaver County	6,162	0	0	0	10	21	83	2	0	116	18.83
Box Elder CO SO	15,066	0	1	0	3	60	154	8	0	226	15.00
Brigham City PD	18,709	0	3	5	35	78	421	17	1	560	29.93
Garland PD	2,059	0	0	0	2	8	32	2	0	44	21.37
Mantua PD	756	0	0	0	1	5	24	1	0	31	41.01
Perry PD	3,889	0	1	1	2	6	84	1	0	95	24.43
Tremonton PD	6,789	0	2	3	10	49	162	11	0	237	34.91
Willard PD	1,747	0	0	0	2	10	55	2	0	69	39.50
Total Box Elder County	49,015	0	7	9	55	216	932	42	1	1,262	25.75
									1		
Cache CO SO	42,031	1	14	0	10	75	408	12	1	521	12.40
Cache Rich Drug Task Force §	0	0	0	0	0	5	1	0	0	6	0.00
Logan PD	48,657	1	16	2	28	158	712	25	3	945	19.42
North Park PD	12,393	0	4	0	5	38	192	4	1	244	19.69
Smithfield PD	9,535	0	2	0	1	37	88	3	1	132	13.84
Utah State University PD	0	0	1	0	0	14	89	0	0	104	0.00
Total Cache County	112,616	2	37	2	44	327	1,490	44	6	1,952	17.33
					1						
Carbon CO SO	6,805	0	7	1	7	46	70	12	2	145	21.31
College of Eastern Utah PD	0	0	0	0	0	12	13	0	0	25	0.00
East Carbon PD	1,258	0	0	0	2	8	40	2	0	52	41.34
Helper PD	1,876	0	0	0	3	12	13	2	1	31	16.52
Price PD	8,039	0	5	0	12	60	328	13	3	421	52.37
Wellington PD	1,571	0	0	0	2	9	50	2	0	63	40.10
Total Carbon County	19,549	0	12	1	26	147	514	31	6	737	37.70

Agency	Population	Homicide	Rape	Robbery	Aggravated Assault	Burglary	Larceny	Motor Vehicle Theft	Arson	Total Crime Index	Crime Rate Per 1000
Daggett CO SO	938	0	0	1	0	4	20	1	0	26	27.72
Davis CO SO	24,254	0	10	0	22	67	137	9	0	245	10.10
Bountiful PD	44,473	1	11	16	15	127	745	27	4	946	21.27
Centerville PD	15,720	0	2	0	5	38	310	17	0	372	23.66
Clearfield PD	27,851	0	5	10	30	120	705	22	8	900	32.31
Clinton PD	19,855	0	7	3	6	46	213	10	0	285	14.35
Davis Metro Narcotics Strike Force	0	0	0	0	0	0	3	0	0	3	0.00
Farmington PD	17,217	0	2	1	6	38	131	6	1	185	10.75
Kaysville PD	25,820	0	3	1	4	61	359	30	0	458	17.74
Layton PD	65,514	0	28	26	48	248	1,690	69	11	2,120	32.36
North Salt Lake PD	13,446	0	5	2	8	132	230	18	3	398	29.60
Sunset PD	4,945	0	0	0	1	64	105	0	0	170	34.38
Syracuse PD	22,195	0	4	0	3	44	279	7	2	339	15.27
West Bountiful PD	5,337	0	3	1	3	33	163	6	0	209	39.16
Woods Cross PD	8,705	0	2	2	4	28	193	14	0	243	27.91
Total Davis County	295,332	1	82	62	155	1,046	5,263	235	29	6,873	23.27
						ı					
Duchesne CO SO	11,836	0	4	0	13	35	95	11	1	159	13.43
Roosevelt PD	5,025	0	1	1	3	21	142	7	1	176	35.02
Total Duchesne County	16,861	0	5	1	16	56	237	18	2	335	19.87
5 00 00	40.540					F.4	0.5			450	44.04
Emery CO SO	10,510	0	1_	2	3	51	95	4	0	156	14.84
Garfield CO SO	3,895	0	1	1	4	15	61	4	0	86	22.08
Escalante PD	763	0	0	0	1	5	24	1	0	31	40.63
Total Garfield County	4,658	0	1	1	5	20	85	5	0	0	0.00
						ı					
Grand CO SO	4,468	0	0	0	7	21	37	9	0	74	16.56
Moab PD	5,121	0	1	2	14	38	170	5	0	230	44.91
Total Grand County	9,589	0	1	2	21	59	207	14	0	304	31.70
Iron CO SO	8,037	0	5	1	13	60	75	9	0	163	20.28
Brian Head Marshal	127	0	0	0	0	3	25	0	0	28	220.47
Cedar City PD	28,667	0	8	3	21	133	682	40	0	887	30.94
Enoch PD	5,085	0	2	0	1	14	14	2	0	33	6.49
Parowan PD	2,624	0	1	1	0	12	14	2	0	30	11.43
Southern Utah University PD	0	0	0	0	0	25	81	4	0	110	0.00
Total Iron County	44,540	0	16	5	35	247	891	57	0	1,251	28.09
Juab CO SO	4,575	0	0	2	3	31	49	3	0	88	19.23

Agency	Population	Homicide	Rape	Robbery	Aggravated Assault	Burglary	Larceny	Motor Vehicle Theft	Arson	Total Crime Index	Crime Rate Per 1000
Nephi PD	5,408	0	1	0	6	45	88	15	0	155	28.66
Total Juab County	9,983	0	1	2	9	76	137	18	0	243	24.34
			l .		_			_	_		
Kane CO SO	2,389	0	4	1	3	34	21	0	0	63	26.37
Big Water Marshal	3,782	0	0	0	3	3	1	2	0	8 65	19.70
Kanab PD  Total Kane County	6,577	0	4	2	8 14	16 <b>53</b>	38 <b>60</b>	3	0	65 <b>136</b>	17.19 <b>20.68</b>
Total Name Obuity	0,011	U			17	33	00	J	J	100	20.00
Millard CO SO	12,082	0	2	2	16	53	199	12	0	284	23.51
Morgan CO SO	8,669	0	1	1	0	12	41	8	0	63	7.27
Morgan CO SO	0,009	U		•	U	12	71	U	U	03	1.21
Piute CO SO	1,404	0	0	0	2	8	44	2	0	56	39.89
Rich CO SO	2,205	0	0	0	2	11	33	1	0	47	21.32
	T		ı								
Salt Lake CO SO	232,437	2	72	114	466	1,449	5,981	778	32	8,894	38.26
Alta Marshal	374	0	0	0	1	2	12	1	0	16	42.78
Cottonwood Heights PD	35,418	0	3	1	6	43	181	13	0	247	0.00
Draper PD	42,317	0	5	3	17	225	682	57	1	990	23.39
Granite School Dist PD	0	0	1	0	12	21	184	1	5	224	0.00
Midvale PD	28,129	0	21 19	12	50	364	978	207	0 5	1,632	58.02
Murray PD Salt Lake City PD	46,201 181,698	12	72	38 486	97 845	517 1,991	2,520 12,324	191 1,720	58	3,388 17,508	73.33 96.36
Sandy PD	96,660	0	19	35	99	586	2,918	222	12	3,891	40.25
South Jordan PD	51,131	0	10	7	27	177	886	53	4	1,164	22.77
South Salt Lake PD	21,607	4	39	61	120	283	1,316	267	4	2,094	96.91
Taylorsville PD	58,785	0	22	70	107	428	2,187	278	6	3,098	52.70
U of U PD	0	0	0	2	4	35	549	15	0	605	0.00
Utah Transit Authority DPS	0	0	0	1	3	0	185	0	0	189	0.00
West Jordan PD	104,447	0	39	29	146	466	2,477	238	16	3,411	32.66
West Valley City PD	123,447	2	96	167	331	780	4,858	758	20	7,012	56.79
Total Salt Lake County	1,022,651	21	418	1,026	2,331	7,367	38,238	4,799	163	54,363	53.16
San Juan CO SO	9,747	0	2	1	9	11	23	0	0	46	4.72
Blanding PD	3,290	0	0	0	3	3	39	0	0	45	13.68
Monticello PD  Total San Juan County	2,018	0	0	0 1	3	6	17	0	0	26	12.88
Total San Juan County	15,055	0	2	1	15	20	79	0	0	117	7.77
Sanpete CO SO	8,752	0	3	2	7	41	176	9	0	238	27.19
Centerfield PD	1,096	0	0	0	2	7	35	2	0	46	41.97
Ephraim PD	5,284	0	2	1	4	25	107	6	0	145	27.44

Agency	Population	Homicide	Rape	Robbery	Aggravated Assault	Burglary	Larceny	Motor Vehicle Theft	Arson	Total Crime Index	Crime Rate Per 1000
Fairview PD	1,210	1	0	0	2	7	38	2	0	50	41.32
Fountain Green PD	978	0	0	0	1	6	31	1	0	39	39.88
Gunnison PD	3,016	0	1	1	3	12	47	3	0	67	22.21
Moroni PD	1,327	0	0	0	2	8	42	2	0	54	40.69
Mt. Pleasant PD	2,813	1	0	0	3	11	44	3	0	62	22.04
Total Sanpete County	25,520	2	6	4	24	117	520	28	0	701	27.47
Sevier CO SO	10,383	0	2	0	9	40	166	7	2	226	21.77
Richfield PD	7,217	0	3	2	1	37	251	8	0	302	41.85
Salina PD	2,414	0	0	0	7	15	76	7	0	105	43.50
Total Sevier County	20,014	0	5	2	17	92	493	22	2	633	31.63
Summit CO SO	26,628	0	5	0	9	110	460	26	0	610	22.91
Kamas PD	1,492	0	0	0	2	9	47	2	0	60	40.21
Park City PD	7,980	0	3	3	9	96	395	23	0	529	66.29
Total Summit County	36,100	0	8	3	20	215	902	51	0	1,199	33.21
Tooele CO SO	16,590	0	6	6	32	47	316	33	4	444	26.76
Grantsville PD	9,049	0	3	0	2	35	137	6	2	185	20.44
Stockton	1,182	0	1	0	0	3	2	2	0	8	6.77
Tooele PD	30,120	0	13	5	48	232	792	57	5	1,152	38.25
Total Tooele County	56,941	0	23	11	82	317	1,247	98	11	1,789	31.42
Uintah CO SO	19,495	0	4	0	16	44	164	27	5	260	13.34
Naples PD	1,694	0	0	0	2	3	40	7	0	52	30.70
Vernal PD	8,696	0	8	3	21	55	262	26	2	377	43.35
Total Uintah County	29,885	0	12	3	39	102	466	60	7	689	23.06
JI. J. 00 00	4= =00	_									0.40
Utah CO SO	47,763	0	15	3 8		87	281	27 39	6	452	9.46
American Fork /Cedar Hills PD BYU PD	36,615 0	0	10	0	17 0	13	1,041 298	6	0	1,339 317	36.57 0.00
Lehi PD	46,802	1	12	5	4	111	692	30	0	855	18.27
Lindon PD	10,466	0	3	1	9	47	146	10	1	217	20.73
Lone Peak PD	26,074	0	3	1	7	95	219	11	0	336	12.89
Mapleton PD	7,954	0	0	0	0	9	61	6	0	76	9.55
Orem DPS	93,250	2	22	9	32	233	2,217	113	1	2,629	28.19
Payson PD	17,429	0	0	1	3	100	407	37	0	548	31.44
Pleasant Grove PD	33,798	0	5	4	13	54	460	29	2	567	16.78
Provo PD	118,581	1	38	21	124	438	2,410	113	11	3,156	26.61
Salem	6,435	0	0	0	1	30	51	2	0	84	13.05
Santaquin/Genola PD	9,559	0	0	0	2	27	80	5	0	114	11.93
Saratoga Springs PD	16,053	0	2	2	6	30	101	11	1	153	9.53

Agency	Population	Homicide	Rape	Robbery	Aggravated Assault	Burglary	Larceny	Motor Vehicle Theft	Arson	Total Crime Index	Crime Rate Per 1000
Spanish Fork PD	31,538	0	5	1	5	108	453	11	2	585	18.55
Springville PD Utah County Major Crimes Task Force	28,520 0	0	16 0	9	12 1	103	598 14	22 0	1 0	761 16	26.68 0.00
Utah County Attorney-Investigations	0	0	0	0	0	0	0	0	0	0	0.00
Utah Valley University PD	0	0	0	0	1	2	68	0	0	71	0.00
Total Utah County	530,837	4	131	66	270	1,709	9,597	472	27	12,276	23.13
Total Stail County	000,007	-	101	00	210	1,100	0,001		_,	12,210	20.10
Wasatch CO SO	11,236	0	3	0	4	22	109	12	1	151	13.44
Heber City PD	9,830	0	5	0	4	15	52	2	1	79	8.04
Total Wasatch County	21,066	0	8	0	8	37	161	14	2	230	10.92
-											
Washington CO SO	18,743	1	3	1	34	37	73	7	2	158	8.43
Dixie College PD	0	0	0	0	3	12	131	2	0	148	0.00
Hildale PD	1,970	0	0	0	2	4	0	0	0	6	3.05
Hurricane PD	13,321	0	3	3	24	72	259	25	0	386	28.98
Ivins City Public Safety Department	7,870	0	2	0	4	34	80	0	0	120	15.25
La Verkin	4,487	0	0	0	7	14	28	7	1	57	12.70
Leeds PD	764	0	0	0	0	0	0	0	0	0	0.00
St George PD	72,718	1	20	26	114	446	1,577	100	7	2,291	31.51
Washington City PD	17,716	0	5	2	19	79	343	21	0	469	26.47
Total Washington County	137,589	2	33	32	207	698	2,491	162	10	3,635	26.42
Wayne CO SO	2,589	0	0	0	2	8	62	2	0	74	28.58
	1								1		
Weber CO SO	54,139	1	9	13	20	167	876	65	6	1,157	21.37
Harrisville PD	6,060	0	0	12	8	26	232	5	0	283	46.70
North Ogden PD	17,682	0	2	2	4	34	163	4	0	209	11.82
Ogden PD	82,865	4	43	134	214	674	3,433	324	22	4,848	58.50
Pleasant View PD	7,052	0	2	1	3	15	90	7	0	118	16.73
Riverdale PD	8,126	1	3	6	4	26	486	8	1	535	65.84
Roy PD	35,672	0	19	7	23	127	660	28	2	866	24.28
South Ogden PD	15,891	0	7	10	8	73	493	17	2	610	38.39
Weber State University PD	0	0	0	0	1	12	39	0	0	52	0.00
Total Weber County	227,487	6	85	185	285	1,154	6,472	458	33	8,678	38.15
	Ī										
Highway Patrol ≈	0	0	0	0	0	0	0	0	0	0	0.00
Parks & Recreation	0	1	0	0	10	1	51	0	0	63	0.00
Wildlife Resources	0	0	0	0	3	12	131	2	0	148	0.00
STATE AGENCY TOTAL	0	1	0	0	13	13	182	2	0	211	0.00
	I										
STATE TOTAL	2,736,424	39	901	1,426	3,726	14,256	71,241	6,665	299	98,436	35.97

# **Arrest Data By Agency**

Adult: an individual 18 years of age or older. Juvenile: an individual 17 years of age or younger.

2008 Arrest Da	ita by Agend	:у	
Agency	Adult	Juvenile	Total
Beaver County Sheriff	161	61	222
Minersville PD	NDS		0
TOTAL BEAVER COUNTY	161	61	222
Day Eldan Carrett Obacit	000	00	004
Box Elder County Sheriff	238 249	26	264 549
Brigham City PD  Garland PD	NDS	300	0
Mantua PD	NDS		0
Perry PD	27	0	27
Tremonton PD	114	98	212
Willard PD	NDS	- 00	0
TOTAL BOX ELDER COUNTY	628	424	1,052
	I I		
Cache County Sheriff	1,201	611	1,812
Cache-Rich Drug Task Force*	217	27	244
Logan PD	2,116	1,000	3,116
North Park PD	164	128	292
Smithfield PD	112	27	139
Utah State University PD	88	3	91
TOTAL CACHE COUNTY	3,898	1,796	5,694
TOTAL CACHE COUNTY	3,898	1,796	5,694
TOTAL CACHE COUNTY  Carbon County Sheriff	3,898	1,796	5,694
TOTAL CACHE COUNTY  Carbon County Sheriff  College Of Eastern Utah PD	3,898 231 0	1,796	5,694 274 0
TOTAL CACHE COUNTY  Carbon County Sheriff  College Of Eastern Utah PD  East Carbon PD	3,898 231 0 NDS	1,796 43 0	5,694 274 0 0
Carbon County Sheriff College Of Eastern Utah PD East Carbon PD Helper PD	3,898  231  0  NDS  118	1,796 43 0	5,694 274 0 0
Carbon County Sheriff College Of Eastern Utah PD East Carbon PD Helper PD Price PD	3,898  231  0  NDS  118  552	1,796 43 0	5,694  274  0  0  130  812
Carbon County Sheriff College Of Eastern Utah PD East Carbon PD Helper PD Price PD Wellington PD	3,898  231  0  NDS  118  552  NDS	1,796 43 0 12 260	5,694  274  0  0  130  812
Carbon County Sheriff College Of Eastern Utah PD East Carbon PD Helper PD Price PD Wellington PD TOTAL CARBON COUNTY  Daggett County Sheriff	3,898  231 0 NDS 118 552 NDS 901	1,796 43 0 12 260 315	5,694  274  0  0  130  812  0  1,216
Carbon County Sheriff College Of Eastern Utah PD East Carbon PD Helper PD Price PD Wellington PD TOTAL CARBON COUNTY	3,898  231  0  NDS  118  552  NDS  901	1,796 43 0 12 260 315	5,694  274  0  0  130  812  0  1,216  41
Carbon County Sheriff College Of Eastern Utah PD East Carbon PD Helper PD Price PD Wellington PD TOTAL CARBON COUNTY  Daggett County Sheriff  Davis County Sheriff	3,898  231 0  NDS 118 552  NDS 901  40	1,796  43 0  12 260  315 1	5,694  274  0  0  130  812  0  1,216
Carbon County Sheriff College Of Eastern Utah PD East Carbon PD Helper PD Price PD Wellington PD TOTAL CARBON COUNTY  Daggett County Sheriff Bountiful PD	3,898  231 0  NDS 118 552  NDS 901 40 1,024 743	1,796  43 0  12 260  315 1  211 371	5,694  274  0  130  812  0 1,216  41  1,235  1,114
Carbon County Sheriff College Of Eastern Utah PD East Carbon PD Helper PD Price PD Wellington PD TOTAL CARBON COUNTY  Daggett County Sheriff Bountiful PD Centerville PD	3,898  231 0 NDS 118 552 NDS 901 40 1,024 743 1,024	1,796  43 0  12 260  315 1  211 371 144	5,694  274  0  0  130  812  0  1,216  41  1,235  1,114  1,168
Carbon County Sheriff College Of Eastern Utah PD East Carbon PD Helper PD Price PD Wellington PD TOTAL CARBON COUNTY  Daggett County Sheriff Bountiful PD Centerville PD Clearfield PD	3,898  231 0  NDS 118 552  NDS 901  40  1,024 743 1,024 819	1,796  43 0  12 260  315  1  211 371 144 385	5,694  274  0  0  130  812  0  1,216  41  1,235  1,114  1,168  1,204
Carbon County Sheriff College Of Eastern Utah PD East Carbon PD Helper PD Price PD Wellington PD TOTAL CARBON COUNTY  Daggett County Sheriff  Davis County Sheriff Bountiful PD Centerville PD Clearfield PD Clinton PD	3,898  231 0  NDS 118 552  NDS 901  40  1,024 743 1,024 819 551	1,796  43 0  12 260  315 1  211 371 144 385 172	5,694  274  0  0  130  812  0  1,216  41  1,235  1,114  1,168  1,204  723
Carbon County Sheriff College Of Eastern Utah PD East Carbon PD Helper PD Price PD Wellington PD TOTAL CARBON COUNTY  Daggett County Sheriff  Bountiful PD Centerville PD Clearfield PD Clinton PD Davis Co Task Force	3,898  231 0 NDS 118 552 NDS 901 40 1,024 743 1,024 819 551 118	1,796  43 0 12 260  315 1 211 371 144 385 172 8	5,694  274  0  0  130  812  0  1,216  41  1,235  1,114  1,168  1,204  723  126
Carbon County Sheriff College Of Eastern Utah PD East Carbon PD Helper PD Price PD Wellington PD TOTAL CARBON COUNTY  Daggett County Sheriff Bountiful PD Centerville PD Clearfield PD Clinton PD Davis Co Task Force Farmington PD	3,898  231 0 NDS 118 552 NDS 901  40  1,024 743 1,024 819 551 118 426	1,796  43 0  12 260  315  1  211 371 144 385 172 8 75	5,694  274  0 0 130 812 0 1,216  41 1,235 1,114 1,168 1,204 723 126 501
Carbon County Sheriff College Of Eastern Utah PD East Carbon PD Helper PD Price PD Wellington PD TOTAL CARBON COUNTY  Daggett County Sheriff  Davis County Sheriff Bountiful PD Centerville PD Clearfield PD Clinton PD Davis Co Task Force Farmington PD Kaysville PD	3,898  231 0 NDS 118 552 NDS 901  40  1,024 743 1,024 819 551 118 426 310	1,796  43 0  12 260  315  1  211 371 144 385 172 8 75 243	5,694  274  0  0  130  812  0  1,216  41  1,235  1,114  1,168  1,204  723  126  501  553

2008 Arrest Data by Agency										
Agency	Adult	Juvenile	Total							
Syracuse PD	573	271	844							
West Bountiful PD	207	51	258							
Woods Cross PD	421	94	515							
TOTAL DAVIS COUNTY	8,269	3,028	11,297							
Duchesne County Sheriff	424	50	474							
Roosevelt PD	236	116	352							
TOTAL DUCHESNE COUNTY	660	166	826							
Emery County Sheriff	278	16	294							
Garfield County Sheriff	NDS		0							
Grand County Sheriff	272	15	287							
Moab PD	443	79	522							
TOTAL GRAND COUNTY	715	94	809							
	1 1									
Iron County Sheriff	259	29	288							
Brian Head Marshal	11	2	13							
Cedar City PD	1,207	450	1,657							
Enoch PD Parowan PD	33 56	0 19	33 75							
Southern Utah University PD	98	35	133							
TOTAL IRON COUNTY	1,664	535	2,199							
TOTAL MON GOOM T	1,004	300	2,100							
Juab County Sheriff	157	21	178							
Nephi PD	267	71	338							
TOTAL JUAB COUNTY	424	92	516							
Kane County Sheriff	54	0	54							
Big Water Marshal	0	0	0							
Kanab PD	220	40	260							
TOTAL KANE COUNTY	274	40	314							
Millard County Sheriff	288	137	425							
Morgan County Sheriff	168	13	181							
Piute County Sheriff	NDS		0							
Rich County Sheriff	37	10	47							
Salt Lake County Sheriff	10,693	1,640	12,333							
Alta Marshal	NDS		0							

# **Arrest Data By Agency**

2008 Arrest Data by Agency										
Agency	Adult	Juvenile	Total							
Cottonwood Heights PD‡	NDS		0							
Draper PD	669	208	877							
Granite School District PD	56	479	535							
Midvale PD	135	45	180							
Murray PD	1,853	504	2,357							
Salt Lake City PD	20,172	1,826	21,998							
Sandy PD	2,697	1,686	4,383							
South Jordan PD	925	354	1,279							
South Salt Lake PD	1,660	286	1,946							
Taylorsville PD	1,984	392	2,376							
University Of Utah PD	166	23	189							
Utah Transit Authority PD	921	62	983							
West Jordan PD	2,113	1,225	3,338							
West Valley PD	5,812	2,423	8,235							
TOTAL SALT LAKE COUNTY	49,856	11,153	61,009							
San Juan County Sheriff	167	20	187							
Blanding PD	237	53	290							
Monticello PD	35	17	52							
TOTAL SAN JUAN COUNTY	439	90	529							
Sanpete County Sheriff	NDS		0							
Ephraim PD	NDS		0							
Fairview PD	NDS		0							
Fountain Green PD	NDS		0							
Gunnison PD**	0	0	0							
Moroni PD	NDS		0							
Mt. Pleasant PD	NDS		0							
TOTAL SANPETE COUNTY	0	0	0							
Sevier County Sheriff	198	77	275							
Richfield PD	247	117	364							
Salina PD	182	44	226							
TOTAL SEVIER COUNTY	627	238	865							
Summit County Sheriff	976	0	976							
Kamas PD	NDS		0							
Park City PD	405	64	469							
TOTAL SUMMIT COUNTY	1,381	64	1,445							
Tacala County Shariff	622	62	COE							
Tooele County Sheriff		63	685							
Grantsville PD	132 NDC	177	309							
Stockton/Rush Valley PD	NDS	F.11	1 020							
Tooele PD	1,379	541	1,920							
Wendover PD	NDS	704	0							
TOTAL TOOELE COUNTY	2,133	781	2,914							

2008 Arrest Data by Agency											
Agency	Adult	Juvenile	Total								
Uintah County Sheriff	1,404	222	1,626								
Naples PD	278	29	307								
Vernal PD	1,362	297	1,659								
TOTAL UINTAH COUNTY	3,044	548	3,592								
Utah County Sheriff	2,198	310	2,508								
American Fork PD	1,516	510	2,026								
BYU PD	99	13	112								
Lehi PD	900	537	1,437								
Lindon PD	438	71	509								
Lone Peak PD	179	119	298								
Mapleton PD	172	36	208								
Orem DPS	3,384	958	4,342								
Payson PD	586	287	873								
Pleasant Grove PD	1,031	328	1,359								
Provo PD	3,996	1,206	5,202								
Salem/Woodland Hills PD	196 140	57 48	253								
Santaquin/Genola PD		74	188								
Saratoga Springs PD	421 560		495								
Spanish Fork PD		183	743								
Springville PD	988	305	1,293								
Utah County Attorney Utah County Major Crimes Task Force	273	14	10 287								
Utah Valley University PD	62	5	67								
TOTAL UTAH COUNTY	17,149	5,061	22,210								
Wasatch County Sheriff	86	24	110								
Heber City PD	145	0	145								
TOTAL WASATCH COUNTY	231	24	255								
Washington County Sheriff	833	51	884								
Dixie College PD	NDS		0								
Hildale PD	7	18	25								
Hurricane PD	706	227	933								
Ivins City Public Safety	196	53	249								
La Verkin PD	72	0	72								
Leeds PD	4	0	4								
St. George PD	3,338	1,294	4,632								
Washington City PD	562	170	732								
TOTAL WASHINGTON COUNTY	5,718	1,813	7,531								
Wayne County Sheriff	22	14	36								
Weber County Sheriff	1,711	522	2,233								
Harrisville PD	227	0	227								

# **Arrest Data By Agency**

2008 Arrest Data by Agency								
Agency	Adult	Juvenile	Total					
North Ogden PD	131	23	154					
Ogden PD	5,821	1,948	7,769					
Pleasant View PD	99	0	99					
Riverdale PD	497	61	558					
Roy PD	943	479	1,422					
South Ogden PD	400	14	414					
Weber State University PD	33	0	33					
TOTAL WEBER COUNTY	9,862	3,047	12,909					

2008 Arrest Data by Agency			
Agency	Adult	Juvenile	Total
Highway Patrol *	0	0	7,913
Parks and Recreation	332	32	364
Wildlife Resources	NDS		0
TOTAL STATE AGENCIES	332	32	8,277
STATE TOTAL	109,199	29,593	146,705

## NOTE:

NDS = No Data Submitted

- ≈ Utah Highway Patrol arrest data could not be sorted by age; therefore, their data is reported separately.
   \*\* Gunnison PD submitted data, but due to computer problems the data was incorrect, therefore it is not included in this report.
- ‡ Cottonwood Heights became operational September 1, 2008. Prior to this date the statistics were included with the Salt Lake County Sheriff's Office.

# **Arrest Data By Offense**

2008 Arrest Data by Offense				
Offense	Adult	Juvenile	Utah Highway Patrol	Total
Murder and NonNegligent Manslaughter	46	4	0	50
Manslaughter by Negligence	6	0	0	6
Forcible Rape	156	77	0	233
Robbery	498	86	0	584
Assault	1,200	262	3	1,465
Burglary	1,200	467	1	1,668
Larceny - Theft	12,139	6,391	17	18,547
Motor Vehicle Theft	323	178	17	518
Other Assaults	9,401	2,498	24	11,923
Arson	48	67	0	115
Part 1 Crime Arrests	25,017	10,030	62	35,109
Forgery and Counterfeiting	1,181	34	0	1,215
Fraud	940	60	0	1,000
Embezzlement  Challes Preparty Rusy Reserve Reserve	28	164	0	30
Stolen Property: Buy,Receive,Possess  Vandalism	591 2,449	2,073	27 17	782 4,539
	939	397	40	1,376
Weapons: Carrying, Possessing, Etc.  Prostitution and Commercialized Vice	462	22	0	484
Sex Offenses (Not Rape, Prostitution)	324	179	1	504
Drug Sale or Manufacturing Arrests*	021	170	5	5
Sale/Mfg Opium/Cocaine or Derivative	569	12	0	581
Sale/Mfg Marijuana	271	66	0	337
Sale/Mfg Synthetic Narcotics	38	3	0	41
Sale/Mfg Dangerous NonNarcotic Drugs	394	110	0	504
Drug Possession Arrests*			2,319	2,319
Possess Opium/Cocaine or Derivative	1,224	31	0	1,255
Possess Marijuana	3,336	1,088	0	4,424
Possess Synthetic Narcotics	261	14	0	275
Possess Dangerous NonNarcotic Drugs	2,173	503	0	2,676
Drug Arrests/Other*			1,144	1,144
Bookmaking (Horse and Sport)	0	1	0	1
All Other Gambling	4	0	0	4
Offenses Against Family and Children	2,035	132	0	2,167
Driving Under the Influence	8,562	126	3,972	12,660
Liquor Laws	9,402	2,622	204	12,228
Drunkenness	5,237	216	76	5,529
DisOrderly Conduct	3,803	2,240	46	6,089
Vagrancy	20.044	165	0	209
All Other Offenses (Not Traffic)	39,914	6,846	0	46,760
Curfew and Loitering Law Violations	0	1,761	0	1,761
Run-Aways Part 2 Crime Arrests	84,182	696	7, <b>851</b>	697
Grand Totals	109,199	19,563 29,593	7,851	111,596 146,705

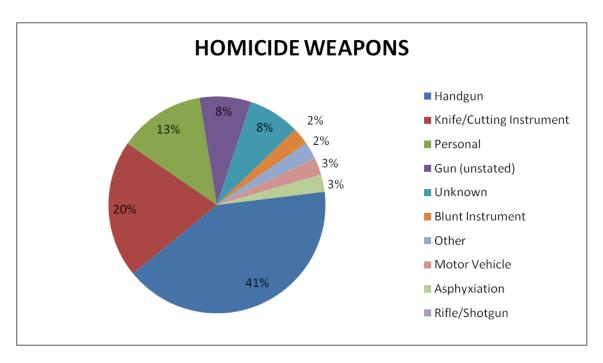
Adult: An individual 18 years of age or older Juvenile: An individual 17 years of age or younger.

NOTE: \* These categories have been added to include the Utah Highway Patrol's arrest data, they are unable to break down the arrests into the other categories listed.

Homicide: The willful (non-negligent) killing of one human being by another.

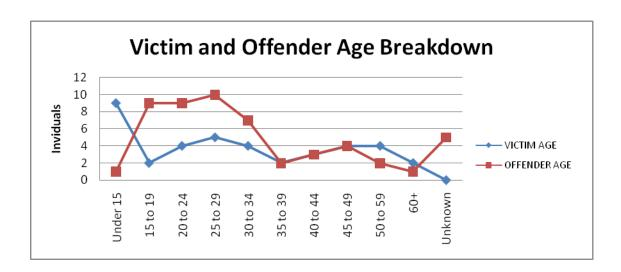
Weapons Used in Homicides		
	Times	% of Total
Weapon	Used	Homicides
Handgun	16	41.03%
Knife/Cutting		
Instrument	8	20.51%
Personal	5	12.82%
Gun (unstated)	3	7.69%
Unknown	3	7.69%
Blunt Instrument	1	2.56%
Other	1	2.56%
Motor Vehicle	1	2.56%
Asphyxiation	1	2.56%
Rifle/Shotgun	0	0.00%
Drugs	0	0.00%
TOTAL	39	100.00%

Homicides by Agency		
Agency	Homicides	
Bountiful PD	1	
Cache Co So	1	
Fairview PD	1	
Lehi PD	1	
Logan PD	1	
Mt. Pleasant PD	1	
Murray PD	1	
Ogden PD	4	
Orem PD	2	
Parks and Recreation	1	
Provo PD	1	
Riverdale PD	1	
Salt Lake City PD	12	
Salt Lake Co So	2	
South Salt Lake PD	4	
St. George PD	1	
Washington Co So	1	
Weber Co So	1	
West Valley City PD	2	
2008 TOTAL	39	



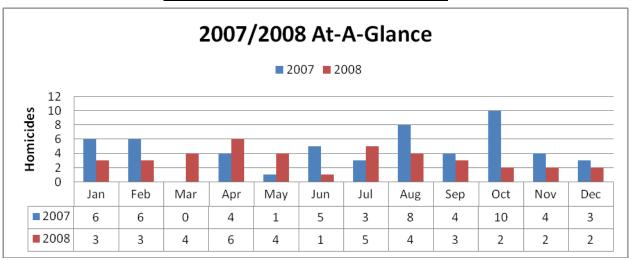
VICTIM			
Sex and Race of Victim	Number	Percent of Total Victims	
Male			
White	18	46.15%	
Black	3	7.69%	
American Indian or Alaskan Native	0	0.00%	
Asian or Pacific Islander	0	0.00%	
Unknown	0	0.00%	
Total Male	21	53.85%	
Female			
White	17	43.59%	
Black	0	0.00%	
American Indian or Alaskan Native	0	0.00%	
Asian or Pacific Islander	1	2.56%	
Unknown	0	0.00%	
Total Female	18	46.15%	
Unknown Sex/Race	0	0.00%	
Total White	35	89.74%	
Total Black	3	7.69%	
Total American Indian or			
Alaskan Native	0	0.00%	
Total Asian or Pacific	_	0.500/	
Islander	1	2.56%	
Total Unknown	0	0.00%	
Total Victims	39	100.00%	

OFFEN	NDER	
Sex and Race of Offender	Number	Percent of Total Offenders
Male		
White	29	54.72%
Black	3	5.66%
American Indian or Alaskan Native	1	1.89%
Asian or Pacific Islander	7	13.21%
Unknown Race	0	0.00%
Total Male	40	75.47%
Female		
White	5	9.43%
Black	0	0.00%
American Indian or Alaskan Native	0	0.00%
Asian or Pacific Islander	3	5.66%
Unknown Race	0	0.00%
Total Female	8	15.09%
	•	5
Unknown Sex/Race	5	9.43%
Total White	34	64.15%
Total Black	3	5.66%
Total American Indian or		
Alaskan Native	1	1.89%
Total Asian or Pacific		
Islander	10	18.87%
Total Unknown Race	5	9.43%
Total Offenders	53	100.00%



**NOTE:** The following chart outlines the relationship of the victim to the offender, i.e., "Wife" indicates that the victim was the wife of the offender.

RELATIONSHIP			
Victim	Number	% of Total Relationships	
Family			
Brother	0	0.00%	
Child	0	0.00%	
Common Spouse	0	0.00%	
Daughter	2	3.77%	
Father	1	1.89%	
Husband	2	3.77%	
Mother	0	0.00%	
Sister	0	0.00%	
Son	2	3.77%	
Step Parent	0	0.00%	
Wife	3	5.66%	
Step Daughter	1	1.89%	
Total Family	11	20.75%	
Other Relationships			
Acquaintance	13	24.53%	
Babysittee	0	0.00%	
Boyfriend	0	0.00%	
Child of Boy/Girl Friend	1	1.89%	
Ex-Girlfriend	1	1.89%	
Ex-Spouse	0	0.00%	
Friend	0	0.00%	
Girlfriend	0	0.00%	
Neighbor	1	1.89%	
Otherwise Known	0	0.00%	
Stranger	20	37.74%	
Total Other Relationship	36	67.92%	
Unknown Relationship	6	11.32%	
TOTAL	53	100.00%	



TIME	Offenses	Percent of Total Homicides
0:00	1	2.56%
1:00	3	7.69%
2:00	1	2.56%
3:00	2	5.13%
4:00	2	5.13%
5:00	0	0.00%
6:00	1	2.56%
7:00	1	2.56%
8:00	0	0.00%
9:00	3	7.69%
10:00	1	2.56%
11:00	1	2.56%
12:00	2	5.13%
13:00	3	7.69%
14:00	2	5.13%
15:00	1	2.56%
16:00	4	10.26%
17:00	1	2.56%
18:00	5	12.82%
19:00	1	2.56%
20:00	2	5.13%
21:00	0	0.00%
22:00	1	2.56%
23:00	1	2.56%
Unknown	0	0.00%
TOTAL	39	100.00%

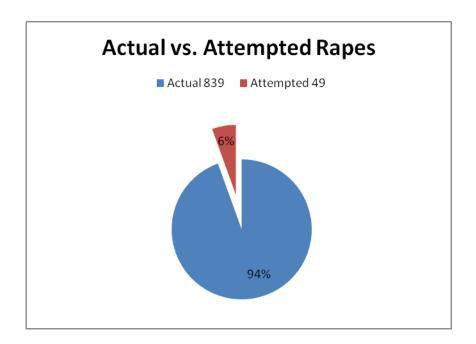
Circumstances	Homicides	% of Total
Argument	11	28.21%
Robbery	2	5.13%
Child Abuse	5	12.82%
Domestic Violence	6	15.38%
Drug Related	0	0.00%
Gang Related	2	5.13%
Kidnapping	1	2.56%
Lover's Quarrel	0	0.00%
Murder-Suicide	1	2.56%
Other Circumstances	5	12.82%
Other Felony Involved	0	0.00%
Unknown	6	15.38%
TOTAL	39	100.00%



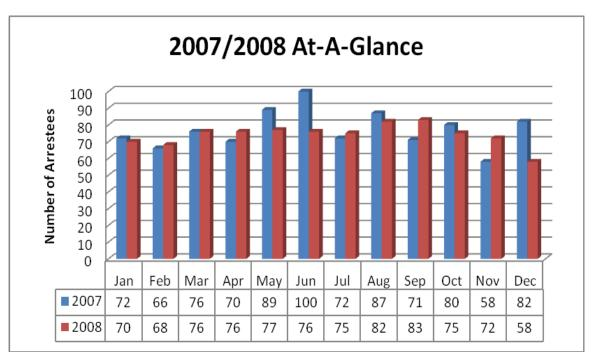
**Rape:** Forcible rape, as defined in the Uniform Crime Reporting (UCR) Program, is the carnal knowledge of a female forcibly and against her will. Assaults and attempts to

# Rape

commit rape by force or threat of force are also included; however, statutory rape (without force) and other sex offenses are excluded.



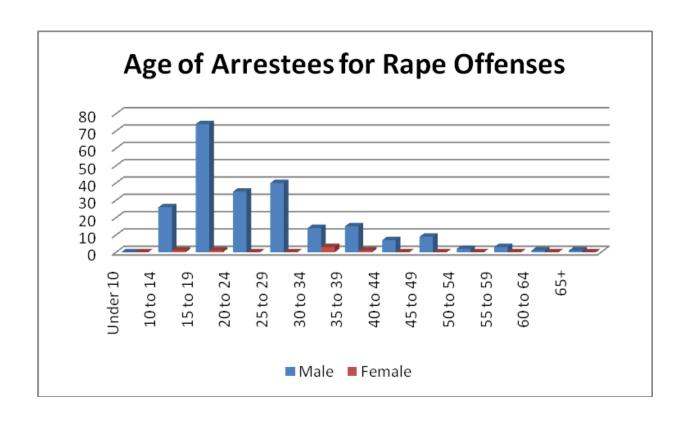
Rape Offenses Cleared 2008	Cleared 2008	
Offenses	888	
Cleared 260		
Clearance		
Rate 29.28%		
NOTE: An offense		
cleared in 2008 may		
have occurred in a		
previous year.		



# Rape

Age and Sex of Arrestees			
Age of Arrestee	Male	Female	Total
Under 10	0	0	0
10 to 14	26	1	27
15 to 19	74	1	75
20 to 24	35	0	35
25 to 29	40	0	40
30 to 34	14	3	17
35 to 39	15	1	16
40 to 44	7	0	7
45 to 49	9	0	9
50 to 54	2	0	2
55 to 59	3	0	3
60 to 64	1	0	1
65+	1	0	1
Total	227	6	233

NOTE: Utah Highway Patrol arrest statistics cannot be broken down by sex; therefore, UHP arrest statistics are not included in this chart.

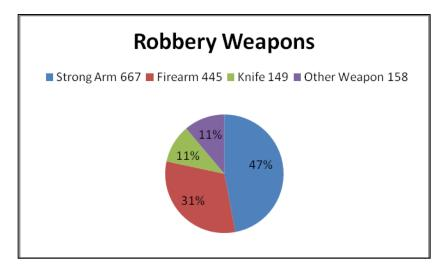


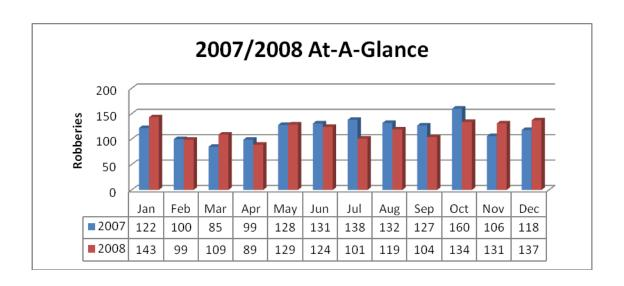
# Robbery

**Robbery:** The Uniform Crime Reporting (UCR) Program defines robbery as the taking or attempting to take anything of value from the care, custody, or control of a person or persons by force or threat of force or violence and/or by putting the victim in fear.

Robbery Offenses Cleared - 2008		
Offenses	1419	
Cleared	463	
Clearance Rate	32.63%	
NOTE: An offense cleared in		
2008 may have occurred in a		
previous year.		

Location of Robbery	Total Offenses	Value Stolen
Bank	75	\$265,246
Commercial House	321	\$178,579
Convenience Store	177	\$116,131
Highways, Streets, Alleys	352	\$99,652
Miscellaneous	274	\$325,225
Residence	181	\$213,632
Service Station	39	\$11,583
Total	1,419	\$1,210,048

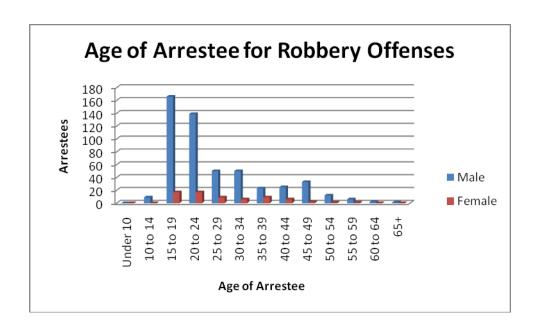




# Robbery

Age and Sex of Arrestees			
Age of Arrestee	Male	Female	Total
Under 10	0	0	0
10 to 14	9	0	9
15 to 19	166	17	183
20 to 24	139	17	156
25 to 29	50	9	59
30 to 34	50	6	56
35 to 39	23	9	32
40 to 44	25	6	31
45 to 49	33	2	35
50 to 54	12	1	13
55 to 59	6	1	7
60 to 64	2	0	2
65+	1	0	1
Total	516	68	584

NOTE: Utah Highway Patrol arrest statistics cannot be broken down by sex; therefore, UHP arrest statistics are not included in this chart.



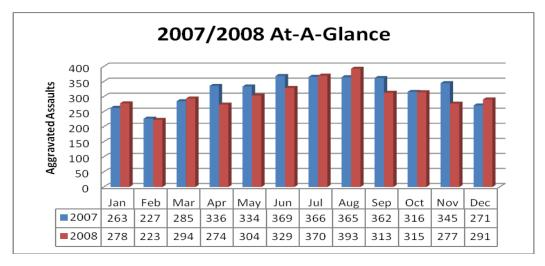
## **Aggravated Assault**

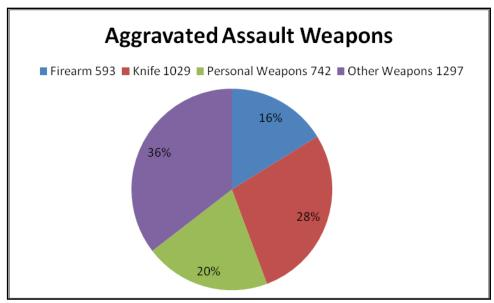
**Aggravated Assault:** An unlawful attack by one person upon another wherein the offender uses a weapon or displays it in a threatening manner, or the victim suffers obvious severe or aggravated bodily injury involving apparent broken bones, loss of teeth, possible internal injury, severe laceration, or loss of consciousness.

Aggravated vs. Simple Assaults		
Aggravated Assaults	3,661	
Simple Assaults	29,610	
Total Assaults	33,271	

Aggravated Assault Offenses Cleared - 2008		
Offenses	3,661	
Cleared 1,801		
Clearance Rate 49.19%		
NOTE: An offense cleared in		

NOTE: An offense cleared in 2008 may have occurred in a previous year.

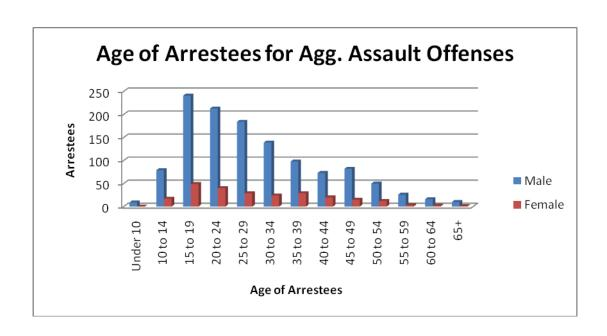




# **Aggravated Assault**

Age and Sex of Arrestees			
Age of Arrestee	Male	Female	Total
Under 10	9	0	9
10 to 14	79	17	96
15 to 19	241	49	290
20 to 24	213	40	253
25 to 29	184	29	213
30 to 34	139	24	163
35 to 39	98	29	127
40 to 44	73	20	93
45 to 49	82	15	97
50 to 54	50	12	62
55 to 59	26	3	29
60 to 64	16	2	18
65+	10	1	11
Total	1,220	241	1,461

NOTE: Utah Highway Patrol arrest statistics cannot be broken down by sex; therefore, UHP arrest statistics are not included in this chart.



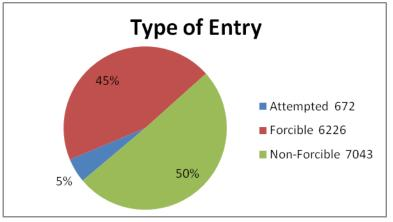
# **Burglary**

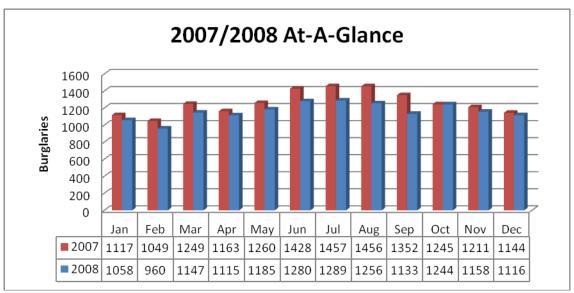
Burglary: The unlawful entry into a building or other structure with the intent to commit a

felony or a theft.

previous year.

Burglary Offenses Cleared - 2008		
Offenses	13,941	
Cleared	1,422	
Clearance Rate 10.20%		
NOTE: An offense cleared in 2008 may have occurred in a		



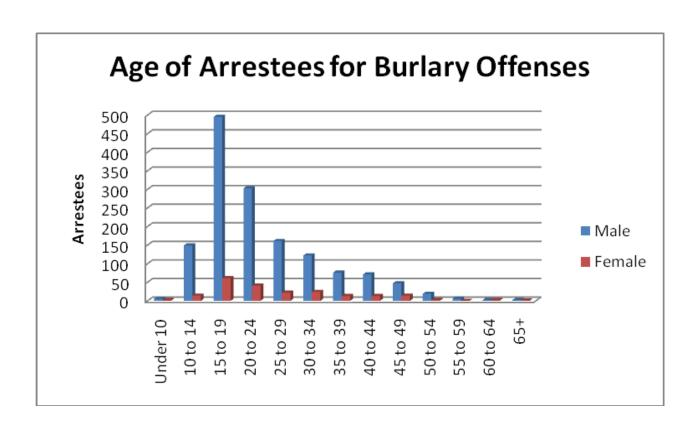


Premises and Time of Day	Offenses	Value Stolen
Residence		
Residence - Day	5,327	\$9,467,634
Residence - Night	3,302	\$4,500,216
Residence - Unknown	442	\$1,505,092
Residence Total	9,071	\$15,472,942
Non-Residence		
Non-Residence - Day	2,662	\$5,166,013
Non-Residence - Night	1,885	\$4,331,290
Non-Residence - Unknown	323	\$658,415
Non-Residence Total	4,870	\$10,155,718
Grand Total	13,941	\$25,628,660

# **Burglary**

Age and Sex of Arrestees			
Age of Arrestee	Male	Female	Total
Under 10	5	2	7
10 to 14	149	14	163
15 to 19	495	61	556
20 to 24	303	41	344
25 to 29	161	22	183
30 to 34	122	24	146
35 to 39	76	13	89
40 to 44	71	13	84
45 to 49	47	14	61
50 to 54	19	2	21
55 to 59	6	0	6
60 to 64	2	2	4
65+	2	1	3
Total	1,458	209	1,667

NOTE: Utah Highway Patrol arrest statistics cannot be broken down by sex; therefore, UHP arrest statistics are not included in this chart.

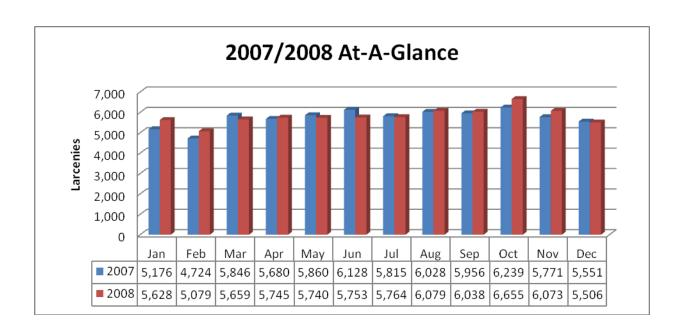


## Larceny/Theft

**Larceny/Theft:** The unlawful taking, carrying, leading, or riding away of property from the possession or constructive possession of another.

Larceny/Theft Offenses Cleared - 2008		
Offenses	69,719	
Cleared	15,629	
Clearance Rate 22.4%		
NOTE: An offense cleared in 2008 may have occurred in a previous year.		

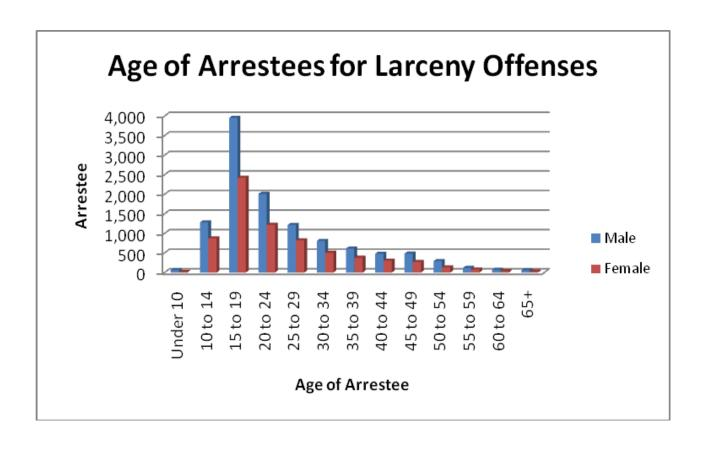
Larceny Type	Offenses	Value Stolen
All Other	21,252	\$17,017,160
Bicycles	2,722	\$961,945
Coin Machines	130	\$46,362
From Buildings	6,207	\$6,532,243
From Motor Vehicles	20,803	\$10,853,888
Pocket Picking	160	\$328,912
Purse Snatching	508	\$233,865
Shoplifting	14,350	\$1,924,821
Vehicle Parts & Accessories	3,587	\$1,185,064
TOTAL	69,719	\$39,084,260



## Larceny/Theft

Age and Sex of Arrestees			
Age of Arrestee	Male	Female	Total
Under 10	66	15	81
10 to 14	1,281	872	2,153
15 to 19	3,955	2,423	6,378
20 to 24	2,010	1,219	3,229
25 to 29	1,216	824	2,040
30 to 34	807	505	1,312
35 to 39	613	377	990
40 to 44	481	302	783
45 to 49	482	271	753
50 to 54	293	132	425
55 to 59	117	77	194
60 to 64	70	37	107
65+	58	27	85
Total	11,449	7,081	18,530

NOTE: Utah Highway Patrol arrest statistics cannot be broken down by sex; therefore, UHP arrest statistics are not included in this chart.



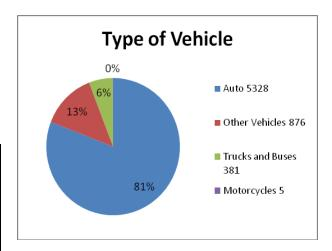
#### **Motor Vehicle Theft**

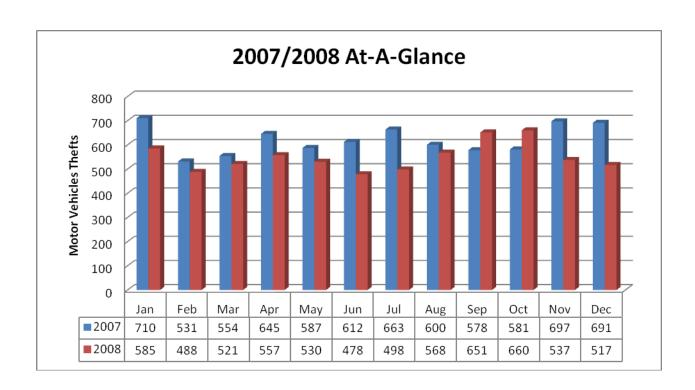
**Motor Vehicle Theft:** The theft of a motor vehicle. A motor vehicle is defined as: "A self-propelled vehicle that runs on land surface and not on rails; for example, sport utility vehicles, automobiles, trucks, buses, motorcycles, motor scooters, all-terrain vehicles.

Motor Vehicle Theft Offenses Cleared 2008		
Offenses	6,590	
Cleared	538	
Clearance Rate	8.16%	
NOTE: An offense cleared in 2008 may have occurred in a previous year.		

Value of Motor Vehicles Stolen and Recovered - 2008		
Stolen	\$30,832,462	
Recovered \$20,211,763		
Percent Recovered 65.6%		
NOTE: A vehicle recovered in 2008 may		

have been stolen in a previous year.

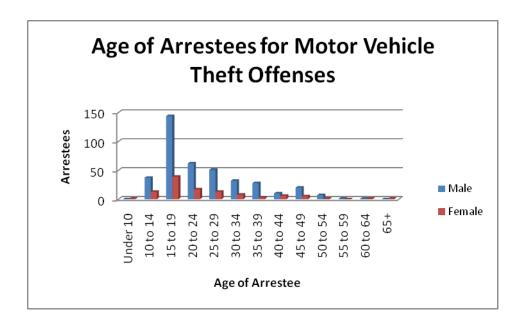




#### **Motor Vehicle Theft**

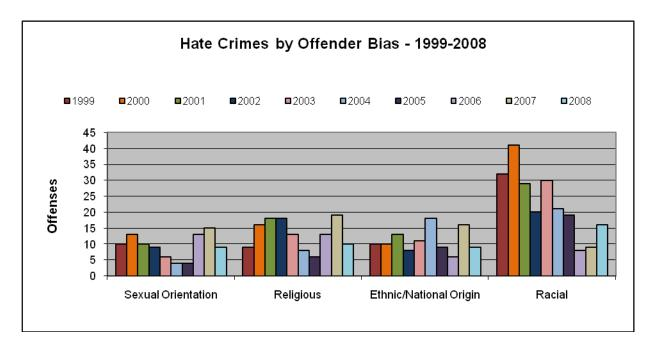
Age and S	Age and Sex of Arrestees												
Age of Arrestee	Male	Female	Total										
Under 10	0	1	1										
10 to 14	37	13	50										
15 to 19	144	39	183										
20 to 24	62	17	79										
25 to 29	51	13	64										
30 to 34	32	8	40										
35 to 39	28	3	31										
40 to 44	10	6	16										
45 to 49	20	5	25										
50 to 54	7	1	8										
55 to 59	1	0	1										
60 to 64	1	1	2										
65+	0	1	1										
Total	393	108	501										

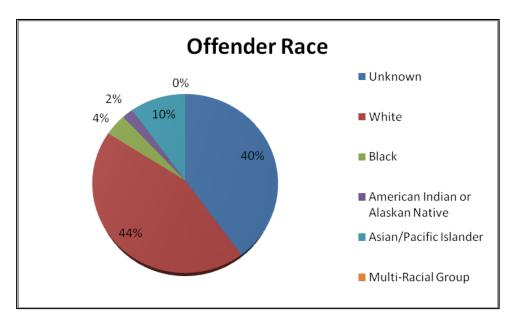
NOTE: Utah Highway Patrol arrest statistics cannot be broken down by sex; therefore, UHP arrest statistics are not included in this chart.



#### **Hate Crimes**

**Hate Crimes:** A criminal offense committed against a person or property which is motivated, in whole or in part, by the offender's bias against a race, religion, ethnic/national origin group, or sexual orientation group.

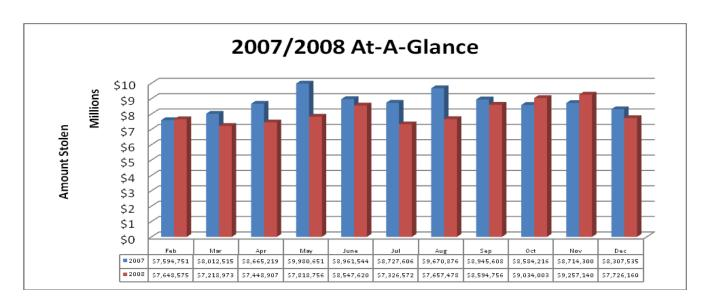




## **Hate Crimes**

Hate Crimes by Agency and Offense												
Agency	Aggravated Assault	Destruction/ Damage/ Vandalism of Property	Disorderly Conduct	Intimidation	Simple Assault	All Other Offenses	Total Offenses					
BOUNTIFUL PD	0	1	0	0	2	0	3					
CENTERVILLE PD	0	0	0	1	0	0	1					
DRAPER PD	0	1	0	0	0	0	1					
FARMINGTON PD	0	1	0	0	1	1	3					
GRANITE SCHOOL DISTRICT PD	0	0	0	1	0	0	1					
LAYTON PD	0	1	0	0	0	3	4					
MIDVALE PD	0	1	0	0	0	0	1					
NORTH SALT LAKE PD	0	1	0	0	1	1	3					
PRICE PD	0	1	0	1	0	0	2					
PROVO PD	0	0	0	0	1	0	1					
SALT LAKE CITY PD	0	0	0	0	0	1	1					
SALT LAKE COUNTY SHERIFF	2	0	0	0	0	0	2					
SOUTH JORDAN PD	0	0	0	0	1	0	1					
ST. GEORGE PD	0	2	0	0	1	0	3					
SYRACUSE PD	0	1	0	0	1	0	2					
TOOELE COUNTY SHERIFF	1	1	0	0	1	0	3					
TOOELE PD	0	2	0	1	2	0	5					
UINTAH COUNTY SHERIFF	0	1	0	0	1	0	2					
VERNAL PD	0	0	0	0	0	1	1					
WEST VALLEY PD	2	0	0	2	0	0	4					
TOTAL	5	14	0	6	12	7	44					

# **Property Stolen and Recovered**

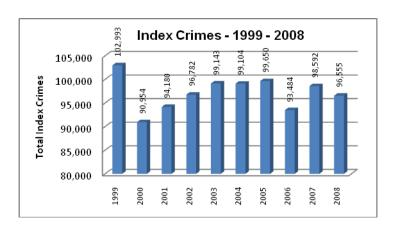


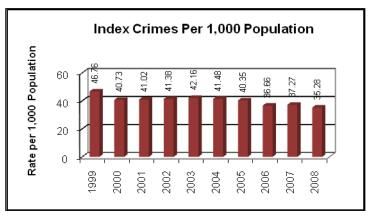
Type and Value of Property Stolen - 2008											
Property Category	Stolen	Recovered	Recovery Rate								
Clothing and Furs	\$1,711,212	\$208,190	12.2%								
Consumable Goods	\$526,003	\$47,460	9.0%								
Currency, Notes, Etc.	\$8,796,079	\$303,695	3.5%								
Firearms	\$711,334	\$112,099	15.8%								
Household Goods	\$2,130,344	\$67,071	3.1%								
Jewelry and Precious Metals	\$6,538,432	\$499,295	7.6%								
Livestock	\$188,872	\$23,033	12.2%								
Locally Stolen Motor Vehicles	\$30,885,462	\$20,264,763	65.6%								
Miscellaneous	\$32,212,357	\$3,028,490	9.4%								
Office Equipment	\$6,672,683	\$379,869	5.7%								
Televisions, Radios, Stereos,	\$6,493,963	\$325,200	5.0%								
Total	\$96,866,741	\$25,259,165	26.1%								

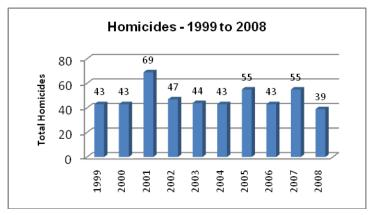
Dollar A	Dollar Amount Stolen by Month										
Month	2007	2008									
January	\$8,636,222	\$8,587,801									
February	\$7,594,751	\$7,648,575									
March	\$8,012,515	\$7,218,973									
April	\$8,665,219	\$7,448,907									
May	\$9,980,651	\$7,818,756									
June	\$8,961,544	\$8,547,620									
July	\$8,727,606	\$7,326,572									
August	\$9,670,876	\$7,657,478									
September	\$8,945,608	\$8,594,756									
October	\$8,584,216	\$9,034,003									
November	\$8,714,300	\$9,257,140									
December	\$8,307,535	\$7,726,160									
Total	\$104,801,043	\$96,866,741									

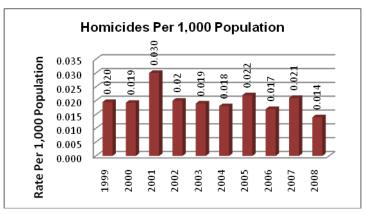
Recovery Rate for Stolen Property								
Stolen	\$96,866,741							
Recovered	\$25,259,165							
Recovery Rate	26.1%							

#### Ten Year Trends - Index Crimes and Homicides

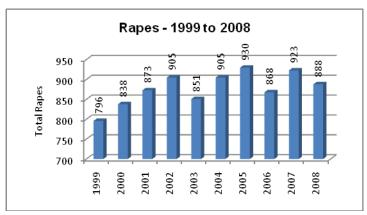


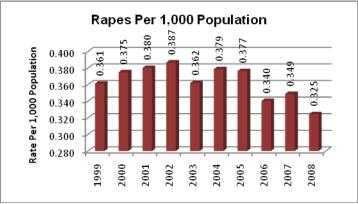


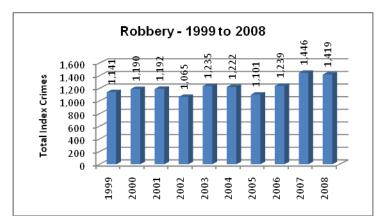


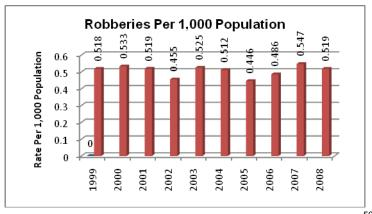


# **Ten Year Trends – Rape and Robbery**

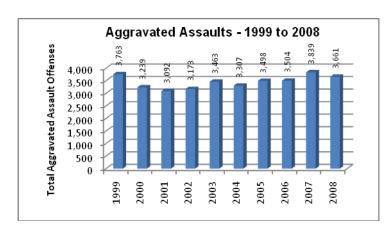


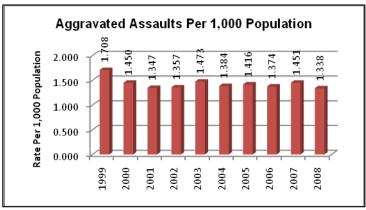


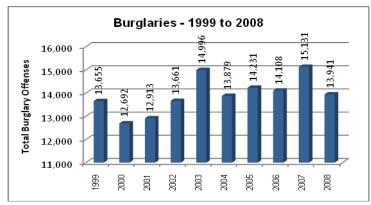


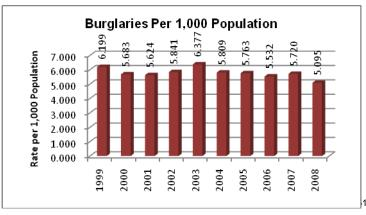


# Ten Year Trends – Aggravated Assaults and Burglary

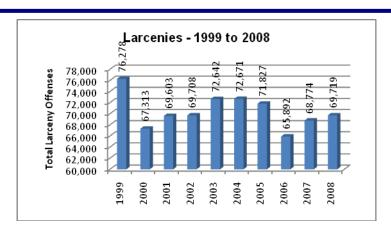


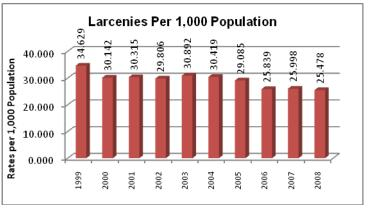


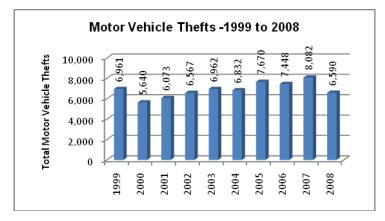


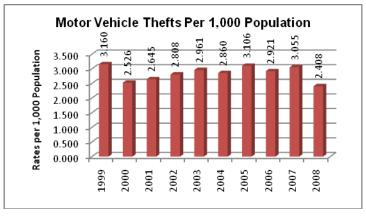


# Ten Year Trends – Larcenies and Motor Vehicle Theft









Growing numbers of Utah law enforcement agencies are participating in the Incident Based Reporting program (IBR), taking advantage of computer technology and the more detailed data base captured by an incident based system. As more agencies submit IBR data, it will become a powerful law enforcement tool, providing more detailed, meaningful, and timely information about criminal activities than has been available in the past. In 2008, 76.15% of the Utah population was accounted for by IBR submitting agencies.

Because IBR collects details about the offenses, victims, offenders, property, and arrests involved in each crime incident, it is possible to analyze various aspects of the crime which is occurring in our society, and provide law enforcement administrators, elected officials, and other planners and policy makers with the precise information they need.

The BCI staff recognizes the work and energy that goes into converting to a new reporting system, and we extend our gratitude to the following agencies that have realized the potential of IBR and have committed their resources to its success:

BOUNTIFUL PD  BYU PD  CACHE-RICH DRUG TASK FORCE  CARBON COUNTY SHERIFF  CENTERVILLE PD  CLEARFIELD PD  CLINTON PD  DAVIS COUNTY SHERIFF  DAVIS COUNTY TASK FORCE  DRAPER PD  DUCHESNE COUNTY SHERIFF  FARMINGTON PD  GRANTSVILLE PD  HEBER CITY PD  HELPER PD  IVINS CITY PUBLIC SAFETY  KAYSVILLE PD  LAYTON PD  LEEDS POLICE DEPT  LINDON POLICE DEPT  LOGAN PD  MIDVALE PD  MILLARD COUNTY SHERIFF  MORGAN COUNTY SHERIFF  MORTH OGDEN PD  NORTH OGDEN PD  PLEASANT GROVE PD  PRICE PD	AGENCY
CACHE-RICH DRUG TASK FORCE CARBON COUNTY SHERIFF CENTERVILLE PD CLEARFIELD PD CLINTON PD DAVIS COUNTY SHERIFF DAVIS COUNTY TASK FORCE DRAPER PD DUCHESNE COUNTY SHERIFF FARMINGTON PD GRANTSVILLE PD HEBER CITY PD HELPER PD IVINS CITY PUBLIC SAFETY KAYSVILLE PD LAYTON PD LEEDS POLICE DEPT LINDON POLICE DEPT LINDON POLICE DEPT LOGAN PD MILLARD COUNTY SHERIFF MORGAN COUNTY SHERIFF MORGH OGDEN PD NORTH SALT LAKE PD OGDEN PD PLEASANT GROVE PD	BOUNTIFUL PD
CARBON COUNTY SHERIFF  CENTERVILLE PD  CLEARFIELD PD  CLINTON PD  DAVIS COUNTY SHERIFF  DAVIS COUNTY TASK FORCE  DRAPER PD  DUCHESNE COUNTY SHERIFF  FARMINGTON PD  GRANTSVILLE PD  HEBER CITY PD  HELPER PD  IVINS CITY PUBLIC SAFETY  KAYSVILLE PD  LAYTON PD  LEEDS POLICE DEPT  LINDON POLICE DEPT  LINDON POLICE DEPT  LOGAN PD  MILLARD COUNTY SHERIFF  MORGAN COUNTY SHERIFF  MORGAN COUNTY SHERIFF  MORGAN PD  NAPLES PD  NORTH OGDEN PD  NORTH SALT LAKE PD  OGDEN PD  PLEASANT GROVE PD  PRICE PD	BYU PD
CENTERVILLE PD  CLEARFIELD PD  CLINTON PD  DAVIS COUNTY SHERIFF  DAVIS COUNTY TASK FORCE  DRAPER PD  DUCHESNE COUNTY SHERIFF  FARMINGTON PD  GRANTSVILLE PD  HEBER CITY PD  HELPER PD  IVINS CITY PUBLIC SAFETY  KAYSVILLE PD  LAYTON PD  LEEDS POLICE DEPT  LINDON POLICE DEPT  LOGAN PD  MIDVALE PD  MILLARD COUNTY SHERIFF  MORGAN COUNTY SHERIFF  MURRAY PD  NAPLES PD  NORTH OGDEN PD  PLEASANT GROVE PD  PRICE PD	CACHE-RICH DRUG TASK FORCE
CLEARFIELD PD  CLINTON PD  DAVIS COUNTY SHERIFF  DAVIS COUNTY TASK FORCE  DRAPER PD  DUCHESNE COUNTY SHERIFF  FARMINGTON PD  GRANTSVILLE PD  HEBER CITY PD  HELPER PD  IVINS CITY PUBLIC SAFETY  KAYSVILLE PD  LAYTON PD  LEEDS POLICE DEPT  LINDON POLICE DEPT  LOGAN PD  MIDVALE PD  MILLARD COUNTY SHERIFF  MORGAN COUNTY SHERIFF  MURRAY PD  NAPLES PD  NORTH OGDEN PD  PLEASANT GROVE PD  PRICE PD	CARBON COUNTY SHERIFF
CLINTON PD  DAVIS COUNTY SHERIFF  DAVIS COUNTY TASK FORCE  DRAPER PD  DUCHESNE COUNTY SHERIFF  FARMINGTON PD  GRANTSVILLE PD  HEBER CITY PD  HELPER PD  IVINS CITY PUBLIC SAFETY  KAYSVILLE PD  LAYTON PD  LEEDS POLICE DEPT  LINDON POLICE DEPT  LOGAN PD  MIDVALE PD  MILLARD COUNTY SHERIFF  MORGAN COUNTY SHERIFF  MURRAY PD  NAPLES PD  NORTH OGDEN PD  PLEASANT GROVE PD  PRICE PD	CENTERVILLE PD
DAVIS COUNTY SHERIFF  DAVIS COUNTY TASK FORCE  DRAPER PD  DUCHESNE COUNTY SHERIFF  FARMINGTON PD  GRANTSVILLE PD  HEBER CITY PD  HELPER PD  IVINS CITY PUBLIC SAFETY  KAYSVILLE PD  LAYTON PD  LEEDS POLICE DEPT  LINDON POLICE DEPT  LOGAN PD  MIDVALE PD  MIDVALE PD  MIDVALE PD  NORGAN COUNTY SHERIFF  MURRAY PD  NAPLES PD  NORTH OGDEN PD  OGDEN PD  PLEASANT GROVE PD  PRICE PD	CLEARFIELD PD
DAVIS COUNTY TASK FORCE  DRAPER PD  DUCHESNE COUNTY SHERIFF  FARMINGTON PD  GRANTSVILLE PD  HEBER CITY PD  HELPER PD  IVINS CITY PUBLIC SAFETY  KAYSVILLE PD  LAYTON PD  LEEDS POLICE DEPT  LINDON POLICE DEPT  LOGAN PD  MIDVALE PD  MILLARD COUNTY SHERIFF  MORGAN COUNTY SHERIFF  MURRAY PD  NAPLES PD  NORTH OGDEN PD  NORTH SALT LAKE PD  OGDEN PD  PLEASANT GROVE PD  PRICE PD	CLINTON PD
DRAPER PD  DUCHESNE COUNTY SHERIFF  FARMINGTON PD  GRANTSVILLE PD  HEBER CITY PD  HELPER PD  IVINS CITY PUBLIC SAFETY  KAYSVILLE PD  LAYTON PD  LEEDS POLICE DEPT  LINDON POLICE DEPT  LOGAN PD  MIDVALE PD  MILLARD COUNTY SHERIFF  MORGAN COUNTY SHERIFF  MURRAY PD  NAPLES PD  NORTH OGDEN PD  PLEASANT GROVE PD  PRICE PD	DAVIS COUNTY SHERIFF
DUCHESNE COUNTY SHERIFF FARMINGTON PD GRANTSVILLE PD HEBER CITY PD HELPER PD IVINS CITY PUBLIC SAFETY KAYSVILLE PD LAYTON PD LEEDS POLICE DEPT LINDON POLICE DEPT LOGAN PD MIDVALE PD MILLARD COUNTY SHERIFF MORGAN COUNTY SHERIFF MURRAY PD NAPLES PD NORTH OGDEN PD NORTH SALT LAKE PD OGDEN PD PLEASANT GROVE PD PRICE PD	DAVIS COUNTY TASK FORCE
FARMINGTON PD GRANTSVILLE PD HEBER CITY PD HELPER PD IVINS CITY PUBLIC SAFETY KAYSVILLE PD LAYTON PD LEEDS POLICE DEPT LINDON POLICE DEPT LOGAN PD MIDVALE PD MILLARD COUNTY SHERIFF MORGAN COUNTY SHERIFF MURRAY PD NAPLES PD NORTH OGDEN PD NORTH SALT LAKE PD OGDEN PD PLEASANT GROVE PD PRICE PD	DRAPER PD
GRANTSVILLE PD HEBER CITY PD HELPER PD IVINS CITY PUBLIC SAFETY KAYSVILLE PD LAYTON PD LEEDS POLICE DEPT LINDON POLICE DEPT LOGAN PD MIDVALE PD MILLARD COUNTY SHERIFF MORGAN COUNTY SHERIFF MURRAY PD NAPLES PD NORTH OGDEN PD NORTH SALT LAKE PD OGDEN PD PLEASANT GROVE PD PRICE PD	DUCHESNE COUNTY SHERIFF
HEBER CITY PD  HELPER PD  IVINS CITY PUBLIC SAFETY  KAYSVILLE PD  LAYTON PD  LEEDS POLICE DEPT  LINDON POLICE DEPT  LOGAN PD  MIDVALE PD  MILLARD COUNTY SHERIFF  MORGAN COUNTY SHERIFF  MURRAY PD  NAPLES PD  NORTH OGDEN PD  NORTH SALT LAKE PD  OGDEN PD  PLEASANT GROVE PD  PRICE PD	FARMINGTON PD
HELPER PD  IVINS CITY PUBLIC SAFETY  KAYSVILLE PD  LAYTON PD  LEEDS POLICE DEPT  LINDON POLICE DEPT  LOGAN PD  MIDVALE PD  MIDVALE PD  MILLARD COUNTY SHERIFF  MORGAN COUNTY SHERIFF  MURRAY PD  NAPLES PD  NORTH OGDEN PD  NORTH SALT LAKE PD  OGDEN PD  PLEASANT GROVE PD  PRICE PD	GRANTSVILLE PD
IVINS CITY PUBLIC SAFETY  KAYSVILLE PD  LAYTON PD  LEEDS POLICE DEPT  LINDON POLICE DEPT  LOGAN PD  MIDVALE PD  MILLARD COUNTY SHERIFF  MORGAN COUNTY SHERIFF  MURRAY PD  NAPLES PD  NORTH OGDEN PD  NORTH SALT LAKE PD  OGDEN PD  PLEASANT GROVE PD  PRICE PD	HEBER CITY PD
KAYSVILLE PD  LAYTON PD  LEEDS POLICE DEPT  LINDON POLICE DEPT  LOGAN PD  MIDVALE PD  MILLARD COUNTY SHERIFF  MORGAN COUNTY SHERIFF  MURRAY PD  NAPLES PD  NORTH OGDEN PD  NORTH SALT LAKE PD  OGDEN PD  PLEASANT GROVE PD  PRICE PD	HELPER PD
LAYTON PD  LEEDS POLICE DEPT  LINDON POLICE DEPT  LOGAN PD  MIDVALE PD  MILLARD COUNTY SHERIFF  MORGAN COUNTY SHERIFF  MURRAY PD  NAPLES PD  NORTH OGDEN PD  NORTH SALT LAKE PD  OGDEN PD  PLEASANT GROVE PD  PRICE PD	IVINS CITY PUBLIC SAFETY
LEEDS POLICE DEPT LINDON POLICE DEPT LOGAN PD MIDVALE PD MILLARD COUNTY SHERIFF MORGAN COUNTY SHERIFF MURRAY PD NAPLES PD NORTH OGDEN PD NORTH SALT LAKE PD OGDEN PD PLEASANT GROVE PD PRICE PD	KAYSVILLE PD
LINDON POLICE DEPT  LOGAN PD  MIDVALE PD  MILLARD COUNTY SHERIFF  MORGAN COUNTY SHERIFF  MURRAY PD  NAPLES PD  NORTH OGDEN PD  NORTH SALT LAKE PD  OGDEN PD  PLEASANT GROVE PD  PRICE PD	LAYTON PD
LOGAN PD  MIDVALE PD  MILLARD COUNTY SHERIFF  MORGAN COUNTY SHERIFF  MURRAY PD  NAPLES PD  NORTH OGDEN PD  NORTH SALT LAKE PD  OGDEN PD  PLEASANT GROVE PD  PRICE PD	LEEDS POLICE DEPT
MIDVALE PD  MILLARD COUNTY SHERIFF  MORGAN COUNTY SHERIFF  MURRAY PD  NAPLES PD  NORTH OGDEN PD  NORTH SALT LAKE PD  OGDEN PD  PLEASANT GROVE PD  PRICE PD	LINDON POLICE DEPT
MILLARD COUNTY SHERIFF  MORGAN COUNTY SHERIFF  MURRAY PD  NAPLES PD  NORTH OGDEN PD  NORTH SALT LAKE PD  OGDEN PD  PLEASANT GROVE PD  PRICE PD	LOGAN PD
MORGAN COUNTY SHERIFF MURRAY PD NAPLES PD NORTH OGDEN PD NORTH SALT LAKE PD OGDEN PD PLEASANT GROVE PD PRICE PD	MIDVALE PD
MURRAY PD  NAPLES PD  NORTH OGDEN PD  NORTH SALT LAKE PD  OGDEN PD  PLEASANT GROVE PD  PRICE PD	MILLARD COUNTY SHERIFF
NAPLES PD  NORTH OGDEN PD  NORTH SALT LAKE PD  OGDEN PD  PLEASANT GROVE PD  PRICE PD	MORGAN COUNTY SHERIFF
NORTH OGDEN PD  NORTH SALT LAKE PD  OGDEN PD  PLEASANT GROVE PD  PRICE PD	MURRAY PD
NORTH SALT LAKE PD OGDEN PD PLEASANT GROVE PD PRICE PD	NAPLES PD
OGDEN PD PLEASANT GROVE PD PRICE PD	NORTH OGDEN PD
PLEASANT GROVE PD PRICE PD	NORTH SALT LAKE PD
PRICE PD	OGDEN PD
	PLEASANT GROVE PD
PROVO PD	PRICE PD
INOVOID	PROVO PD

AGENCY
RIVERDALE PD
ROOSEVELT PD
ROY PD
SALT LAKE CITY PD
SALT LAKE COUNTY SHERIFF
SANDY PD
SARATOGA SPRINGS PD
SOUTH JORDAN PD
SOUTH OGDEN PD
SOUTH SALT LAKE PD
SOUTHERN UTAH UNIVERSITY PD
SPANISH FORK PD
ST. GEORGE PD
SUNSET PD
SYRACUSE PD
TAYLORSVILLE PD
TOOELE COUNTY SHERIFF
TOOELE PD
UINTAH COUNTY SHERIFF
UTAH COUNTY SHERIFF
UTAH STATE UNIV - LOGAN
VERNAL PD
WASATCH COUNTY SHERIFF
WASHINGTON CITY PD
WASHINGTON COUNTY SHERIFF
WEBER COUNTY SHERIFF
WEST BOUNTIFUL PD
WEST JORDAN PD
WEST VALLEY PD
WOODS CROSS PD

In this table certain crimes against people are counted together. The following indicates what offenses are counted for that category (See glossary for definitions of the offenses.):

Assault Offenses: Counts the offenses of aggravated assault and simple assault

Sex Offenses – Forcible: Counts the offenses of forcible rape, forcible sodomy, sexual assault with an object and forcible fondling.

Sex Offenses – Non-forcible: Counts the offenses of incest and statutory rape.

Crimes Against Persons												
Agency	Homicide Offenses	Assault Offenses	Kidnapping/ Abduction	Sex Offenses - Forcible	Sex Offenses - Nonforcible	Crimes Against Persons						
BOUNTIFUL PD	1	277	6	51	4	339						
BYU PD	0	16	0	0	0	16						
CACHE-RICH DRUG TASK FORCE	0	0	0	0	0	0						
CARBON COUNTY SHERIFF	0	71	2	11	1	85						
CENTERVILLE PD	0	53	1	9	2	65						
CLEARFIELD PD	0	248	2	53	0	303						
CLINTON PD	0	90	0	17	2	109						
DAVIS COUNTY SHERIFF	0	123	3	17	3	146						
DAVIS COUNTY TASK FORCE	0	1	0	0	0	1						
DRAPER PD	0	128	2	32	4	166						
DUCHESNE COUNTY SHERIFF	0	87	0	11	3	101						
FARMINGTON PD	0	68	0	6	0	74						
GRANTSVILLE PD	0	36	2	15	2	55						
HEBER CITY PD	0	16	0	14	0	30						
HELPER PD	0	27	0	3	0	30						
IVINS CITY PUBLIC SAFETY	0	44	3	3	0	50						
KAYSVILLE PD	0	108	3	16	2	129						
LAYTON PD	0	670	13	113	13	809						
LEEDS POLICE DEPT	0	1	0	0	0	1						
LINDON POLICE DEPT	0	47	2	9	0	58						
LOGAN PD	1	270	2	68	0	341						
MIDVALE PD	0	471	9	44	1	525						
MILLARD COUNTY SHERIFF	0	118	2	7	5	132						
MORGAN COUNTY SHERIFF	0	16	1	1	1	19						
MURRAY PD	1	606	4	60	0	671						
NAPLES PD	0	21	0	3	2	26						
NORTH OGDEN PD	0	43	0	14	0	57						
NORTH SALT LAKE PD	0	53	0	13	1	67						
OGDEN PD	4	2,434	72	155	11	2,676						
PLEASANT GROVE PD	0	151	6	18	1	176						
PRICE PD	0	116	6	10	4	136						
PROVO PD	1	1,006	69	142	16	1,234						

Crimes Against Persons												
Agency	Homicide Offenses	Assault Offenses	Kidnapping/ Abduction	Sex Offenses - Forcible	Sex Offenses - Nonforcible	Crimes Against Persons						
RIVERDALE PD	1	116	0	10	0	127						
ROOSEVELT PD	0	78	1	7	1	87						
ROY PD	0	321	18	85	2	426						
SALT LAKE CITY PD	12	5,045	64	331	32	5,484						
SALT LAKE COUNTY SHERIFF	2	2,492	24	299	7	2,824						
SANDY PD	0	940	7	68	3	1,018						
SARATOGA SPRINGS POLICE DEPARTMENT	0	59	5	7	0	71						
SOUTH JORDAN PD	0	320	5	41	2	368						
SOUTH OGDEN PD	0	87	7	10	0	104						
SOUTH SALT LAKE PD	4	790	8	65	6	873						
SOUTHERN UTAH UNIVERSITY PD	0	2	0	0	0	2						
SPANISH FORK PD	0	71	0	22	4	97						
ST. GEORGE PD	1	742	41	84	11	879						
SUNSET PD	0	68	1	0	0	69						
SYRACUSE PD	0	139	0	16	4	159						
TAYLORSVILLE POLICE DEPARTMENT	0	953	29	85	3	1,070						
TOOELE COUNTY SHERIFF	0	88	6	23	2	119						
TOOELE PD	0	463	5	57	11	536						
UINTAH COUNTY SHERIFF	0	149	2	21	15	187						
UTAH COUNTY SHERIFF	0	118	7	41	4	170						
UTAH STATE UNIV - LOGAN	0	9	0	1	0	10						
VERNAL PD	0	126	1	14	4	145						
WASATCH COUNTY SHERIFF	0	51	1	14	2	68						
WASHINGTON CITY PD	0	180	8	22	8	218						
WASHINGTON COUNTY SHERIFF	1	133	3	15	0	152						
WEBER COUNTY SHERIFF	1	372	1	38	4	416						
WEST BOUNTIFUL PD	0	31	0	10	3	44						
WEST JORDAN PD	0	1,064	9	171	25	1,269						
WEST VALLEY PD	2	2,064	26	229	32	2,353						
WOODS CROSS PD	0	57	1	10	1	69						
Total Offenses	32	24,544	490	2,711	264	28,041						

Since only 62 of the reporting agencies submit IBR data, IBR statistics reflect only crimes reported by those jurisdictions. They do not reflect statewide data.

For a list of all agencies that submit IBR data, see page 52.

For more IBR offenses for the agencies listed above, please see the following pages.

	Crimes Against Property													
Agency	Arson	Bribery	Burglary/ Breaking & Entering	Counterfeiting/ Forgery	Destruction/ Damage/ Vandalism of Property	Embezzlement	Extortion/ Blackmail	Fraud Offenses	Larceny/ Theft Offenses	Motor Vehicle Theft	Robbery	Stolen Property Offenses	Crimes Against Property	
BOUNTIFUL PD	4	0	132	57	305	1	0	156	771	31	16	10	1,483	
BYU PD	0	0	13	2	69	0	0	7	299	6	0	0	396	
CACHE-RICH DRUG TASK FORCE	0	0	5	0	0	0	0	0	6	0	0	1	12	
CARBON COUNTY SHERIFF	2	0	47	5	86	0	0	6	73	11	1	2	233	
CENTERVILLE PD	0	0	38	21	118	2	0	88	322	17	0	7	613	
CLEARFIELD PD	8	0	123	13	420	0	0	66	708	27	10	7	1,382	
CLINTON PD	0	0	46	6	182	1	0	50	216	11	3	1	516	
DAVIS COUNTY SHERIFF	0	0	68	2	163	0	0	64	139	8	0	3	447	
DAVIS COUNTY TASK FORCE	0	0	0	1	0	0	0	0	3	0	0	0	4	
DRAPER PD	1	1	226	38	451	3	0	142	702	64	3	61	1,692	
DUCHESNE COUNTY SHERIFF	1	0	36	2	94	0	0	11	109	9	0	0	262	
FARMINGTON PD	1	0	38	7	117	0	0	30	149	10	1	4	357	
GRANTSVILLE PD	2	0	36	13	90	0	0	28	139	6	0	5	319	
HEBER CITY PD	1	0	15	0	39	1	0	12	53	2	0	0	123	
HELPER PD	1	0	12	1	17	0	0	2	13	2	0	1	49	
IVINS CITY PUBLIC SAFETY	0	0	35	15	90	0	0	17	87	0	0	7	251	
KAYSVILLE PD	0	0	61	18	277	1	1	82	365	25	1	1	832	
LAYTON PD	11	0	257	99	1,082	1	0	373	1,710	79	26	17	3,655	
LEEDS POLICE DEPT	0	0	1	0	4	0	0	0	6	0	0	1	12	
LINDON POLICE DEPT	0	0	22	24	75	0	0	40	141	12	1	7	322	
LOGAN PD	3	1	169	66	487	1	0	87	819	31	2	5	1,671	
MIDVALE PD	0	0	379	62	791	0	0	177	1,010	213	12	10	2,654	
MILLARD COUNTY SHERIFF	0	0	56	17	70	1	0	10	203	11	2	2	372	
MORGAN COUNTY SHERIFF	0	0	12	0	43	0	0	8	46	12	1	2	124	
MURRAY PD	5	0	520	138	1,402	12	1	241	2,604	245	38	0	5,206	
NAPLES PD	0	0	3	4	20	0	0	3	40	6	0	0	76	
NORTH OGDEN PD	0	0	35	7	236	1	0	25	164	6	2	1	477	
NORTH SALT LAKE PD	3	0	134	8	98	1	0	30	265	19	2	43	603	
OGDEN PD	22	0	718	402	3,147	5	3	406	3,639	369	134	70	8,915	
PLEASANT GROVE PD	2	0	58	41	238	0	0	51	474	31	4	9	908	
PRICE PD	3	0	63	14	144	0	1	15	345	17	0	11	613	
PROVO PD	11	0	455	120	1,335	9	2	249	2,973	145	21	115	5,435	
RIVERDALE PD	1	0	28	27	165	1	0	79	492	8	6	3	810	
ROOSEVELT PD	1	0	21	6	99	0	0	24	163	7	1	0	322	
ROY PD	2	0	134	44	417	16	1	68	700	31	7	3	1,408	
SALT LAKE COUNTY SHEDIES	58	0	2,022	481	4,703	16	9	1,001	12,490	1,838	487	245	23,350	
SALT LAKE COUNTY SHERIFF	32	1	1,480	333	4,560	9	7	1,180	6,225	795	114	120	14,856	
SANDY PD	12	0	592	147	1,098	6	0	258	2,949	263	35	64	5,424	
SARATOGA SPRINGS PD	1 1	0	30 170	11	106	0	0	28	106	<u>11</u>	2	2	297	
SOUTH JORDAN PD SOUTH OGDEN PD	2	0	179 76	51 36	468 170	7	0	218 77	900 500	59 18	10	12	1,890	
SOUTH SALT LAKE PD	4	0	296	99	1,391	2	0	147	1,359	296	61	25	3,680	

Crimes Against Property													
Agency	Arson	Bribery	Burglary/ Breaking & Entering	Counterfeiting/ Forgery	Destruction/ Damage/ Vandalism of Property	Embezzlement	Extortion/ Blackmail	Fraud Offenses	Larceny/ Theft Offenses	Motor Vehicle Theft	Robbery	Stolen Property Offenses	Crimes Against Property
SOUTHERN UTAH UNIVERSITY PD	1	0	13	0	47	0	0	0	41	2	0	0	104
SPANISH FORK PD	2	0	108	18	308	0	0	126	461	18	1	1	1,043
ST. GEORGE PD	7	1	452	120	1,285	3	0	378	2,152	121	26	56	4,601
SUNSET PD	0	0	64	0	80	0	0	11	138	0	0	0	293
SYRACUSE PD	2	0	44	17	141	0	0	25	283	7	0	2	521
TAYLORSVILLE PD	6	1	436	166	1,212	2	3	422	2,276	304	70	46	4,944
TOOELE COUNTY SHERIFF	4	0	47	18	157	0	0	46	323	39	6	34	674
TOOELE PD	5	0	233	43	595	1	2	187	839	67	5	27	2,004
UINTAH COUNTY SHERIFF	5	0	47	7	201	0	0	30	228	32	0	0	550
UTAH COUNTY SHERIFF	6	0	88	23	226	0	1	78	294	20	3	10	749
UTAH STATE UNIV - LOGAN	0	0	14	0	25	0	0	9	97	0	0	0	145
VERNAL PD	2	0	58	27	206	0	0	70	316	26	3	0	708
WASATCH COUNTY SHERIFF	1	0	22	0	71	0	0	0	110	12	0	0	216
WASHINGTON CITY PD	0	0	80	21	211	0	0	77	349	22	2	16	778
WASHINGTON COUNTY SHERIFF	2	0	38	22	91	0	0	13	86	10	1	13	276
WEBER COUNTY SHERIFF	6	0	174	16	778	2	2	111	919	70	13	11	2,102
WEST BOUNTIFUL PD	0	0	33	4	35	0	0	22	169	7	1	5	276
WEST JORDAN PD	16	0	473	199	1,936	6	1	276	2,582	274	29	33	5,825
WEST VALLEY PD	20	0	807	342	1,979	25	1	473	4,969	869	167	203	9,855
WOODS CROSS PD	0	0	28	7	81	4	0	43	196	16	2	10	387
Total Offenses	283	5	11,930	3,488	34,532	125	35	7,953	61,305	6,667	1,340	1,347	129,010

Since only 62 of the reporting agencies submit IBR data, IBR statistics reflect only crimes reported by those jurisdictions. They do not reflect statewide data.

For a list of all agencies that submit IBR data, see page 52.

For more IBR offenses for the agencies listed above, please see the following pages.

	Crimes	Agains	st Society	,			
Agency	Drug/Narcotic Offenses	Gambling Offenses	Pornograph <i>yl</i> Obscene Material	Prostitution Offenses	Weapon Law Violations	Crimes Against Society	TOTAL IBR CRIMES
BOUNTIFUL PD	214	0	8	0	16	238	2,060
BYU PD CACHE-RICH DRUG TASK FORCE	5 343	0	0	0	<u>1</u> 5	6 348	418 360
CARBON COUNTY SHERIFF	75	0	0	0	8	83	401
CENTERVILLE PD	165	0	0	0	9	174	852
CLEARFIELD PD	118	0	3	0	24	145	1,830
CLINTON PD	82	0	1	0	2	85	710
DAVIS COUNTY SHERIFF	447	0	3	0	29	479	1,072
DAVIS COUNTY TASK FORCE	153	0	0	0	6	159	164
DRAPER PD	108	0	1	0	27	136	1,994
DUCHESNE COUNTY SHERIFF	74	0	0	0	14	88	451
FARMINGTON PD	86	0	0	0	4	90	521
GRANTSVILLE PD	41	0	1	0	1	43	417
HEBER CITY PD	10	0	0	0	1	11	164
HELPER PD	62	0	0	0	4	66	145
IVINS CITY PUBLIC SAFETY	39	0	1	0	2	42	343
KAYSVILLE PD	49	0	4	0	13	66	1,027
LAYTON PD	288	1	20	51	38	398	4,862
LEEDS POLICE DEPT	2	0	0	0	0	2	15
LINDON POLICE DEPT	76	0	0	0	6	82	462
LOGAN PD	321	0	0	1	41	363	2,375
MIDVALE PD	292	0	1	5	26	324	3,503
MILLARD COUNTY SHERIFF	81	0	0	0	10	91	595
MORGAN COUNTY SHERIFF	61	0	0	0	1	62	205
MURRAY PD	403	0	5	0	49	457	6,334
NAPLES PD	26	0	1	0	4	31	133
NORTH OGDEN PD	24	0	1	0	8	33	567
NORTH SALT LAKE PD	61	1	0	0	11	73	743
OGDEN PD	1,315	0	7	33	264	1,619	13,210
PLEASANT GROVE PD	315	0	0	0	14	329	1,413
PRICE PD	152	0	2	0	11	165	914
PROVO PD	787	0	7	2	132	928	7,597
RIVERDALE PD	191	0	0	0	4	195	1,132
ROOSEVELT PD	78	0	0	0	14	92	501
ROY PD	115	0	6	0	24	145	1,979
SALT LAKE CITY PD	3,254	0	8	400	401	4,063	32,897
SALT LAKE COUNTY SHERIFF	1,160	4	14	1	119	1,298	18,978
SANDY PD	1,030	0	11	12	85	1,138	7,580
SARATOGA SPRINGS PD	23	0	0	0	26	49	417
SOUTH JORDAN PD	220	0	6	1	19	246	2,504
SOUTH OGDEN PD	103	0	0	0	10	113	1,125
SOUTH SALT LAKE PD	439	4	2	6	30	481	5,034

	Crimes Against Society													
Agency	Drug/Narcotic Offenses	Gambling Offenses	Pornography/ Obscene Material	Prostitution Offenses	Weapon Law Violations	Crimes Against Society	TOTAL IBR CRIMES							
SOUTHERN UTAH UNIVERSITY PD	7	0	0	0	0	7	113							
SPANISH FORK PD	87	0	0	0	11	98	1,238							
ST. GEORGE PD	780	0	14	2	84	880	6,360							
SUNSET PD	44	0	0	0	0	44	406							
SYRACUSE PD	65	0	5	0	3	73	753							
TAYLORSVILLE PD	330	0	4	1	32	367	6,381							
TOOELE COUNTY SHERIFF	110	0	2	0	20	132	925							
TOOELE PD	110	0	18	0	23	151	2,691							
UINTAH COUNTY SHERIFF	240	0	4	0	33	277	1,014							
UTAH COUNTY SHERIFF	736	0	0	2	55	793	1,712							
UTAH STATE UNIV - LOGAN	24	0	1	0	2	27	182							
VERNAL PD	158	0	0	0	25	183	1,036							
WASATCH COUNTY SHERIFF	34	0	1	0	1	36	320							
WASHINGTON CITY PD	108	0	2	1	23	134	1,130							
WASHINGTON COUNTY SHERIFF	185	0	2	0	26	213	641							
WEBER COUNTY SHERIFF	223	0	38	3	21	285	2,803							
WEST BOUNTIFUL PD	17	0	2	0	3	22	342							
WEST JORDAN PD	502	0	25	1	75	603	7,697							
WEST VALLEY PD	1,546	4	25	3	230	1,808	14,016							
WOODS CROSS PD	90	0	2	0	9	101	557							
Total Offenses	18,284	14	258	525	2,189	21,270	178,321							

Since only 62 of the reporting agencies submit IBR data, IBR statistics reflect only crimes reported by those jurisdictions. They do not reflect statewide data.

For a list of all agencies that submit IBR data, see page 52.

# **IBR Domestic Violence Analysis**

NOTE: Since only 62 of the reporting agencies submit IBR data, IBR statistics reflect only crimes reported by those jurisdictions. They do not reflect statewide data.

For a list of all agencies that submit IBR data, see page 52.

	Relative Frequency of Weapon Use in Domestic Violence Incidents										
Weapon	Percentage										
Asphyxiation	0.01%										
Blunt Object	1.04%										
Drugs/Narcotics/Sleeping Pills	0.02%										
Explosives	0%										
Fire/Incendiary Device	0%										
Firearm	1.37%										
Knife/Cutting Instrument	3.78%										
Motor Vehicle	0.50%										
Other	7.04%										
Personal Weapons	84.90%										
Poison	0%										
Unknown	1.33%										
TOTAL	100.00%										

			DOME	STIC VI	OLENCE	VICTII	M AND	WEAR	PON US	SE ANA	LYSIS						
	VICTIM																
Agency	Boy/Girl Friend	Child	Child of Boy/Girl Friend	Common-Law Spouse	Ex-Spouse	Grandchild	Grandparent	Homosexual Relat.	In-Law	Other Family	Parent	Sibling	esnods	Stepchild	Stepparent	Stepsibling	Total Domestic Relationship
Asphyxiation	1	0	0	0	0	0	0	0	0	0	0	0	1	0	0	0	2
Blunt Object	39	16	0	2	4	1	0	1	3	11	15	13	19	4	3	0	131
Drugs/Narcotics/Sleeping Pills	0	1	0	0	0	0	0	0	0	0	0	0	0	1	0	0	2
Explosives	0	0	0	0	0	0	0	0	0	0	0	0	0	0	0	0	0
Fire/Incendiary Device	1	0	0	0	0	0	0	0	0	0	0	0	0	0	0	0	1
Firearm	3	5	0	0	1	0	0	0	1	2	0	1	5	0	0	0	18
Handgun	26	8	1	0	2	0	0	0	4	7	5	3	28	1	2	0	87
Knife/Cutting Instrument	110	52	8	7	11	2	2	8	11	32	71	67	63	2	9	0	455
Motor Vehicle	30	12	0	0	3	0	0	0	1	3	3	6	16	0	1	0	75
None	137	102	7	10	24	14	2	2	8	72	35	64	78	13	4	2	574
Other	213	178	21	15	18	3	3	10	15	62	73	85	137	8	5	8	854
Other Firearm	6	3	0	0	0	0	0	0	1	0	0	0	12	0	0	0	22
Personal Weapons	3,318	1,682	134	161	212	92	35	67	182	625	732	954	2,335	207	94	36	10,866
Poison	0	0	0	0	0	0	0	0	0	0	0	0	0	0	0	0	0
Rifle	7	2	0	0	0	0	0	0	0	3	4	3	1	0	0	0	20
Shotgun	4	1	0	0	0	0	1	0	0	2	2	2	4	1	1	0	18
Unknown	29	39	1	4	5	2	0	0	9	5	5	20	21	3	3	1	147
Total for All Weapons	3,924	2,101	172	199	280	114	43	88	235	824	945	1,218	2,720	240	122	47	13,272

# **IBR Domestic Violence Analysis**

		[	OMESTIC VIO	DLENCE VIC	TIM INJURI	ES			
				INJURY					
Victim	Apparent Broken Bones	Possible Internal Injury	Severe Laceration	Apparent Minor Injury	No Injury	Other Major Injury	Loss of Teeth	Unconscious- ness	Total
Spouse	8	1	12	1736	1977	33	0	7	3774
Common-Law Spouse	0	0	2	133	135	1	0	0	271
Parent	5	2	8	575	683	21	0	1	1295
Sibling	1	0	8	827	1167	17	1	1	2022
Child	1	4	2	1303	3645	18	2	4	4979
Grandparent	1	0	0	36	27	1	0	0	65
Grandchild	0	1	0	33	195	0	0	0	229
In-Law	2	0	3	166	219	4	0	1	395
Step-Parent	0	0	2	60	114	1	0	0	177
Step-Child	1	0	2	111	370	1	0	0	485
Step-Sibling	0	0	0	22	38	0	0	0	60
Other Family	2	6	8	417	976	19	0	1	1429
Boy/Girl Friend	6	8	30	2411	2302	40	2	7	4806
Child of B/G Friend	1	0	1	102	253	2	0	0	359
Homosexual Relationship	0	0	1	57	50	0	0	2	110
Ex-Spouse	2	0	1	140	218	3	0	0	364
Total	30	22	80	8,129	12,369	161	5	24	20,820

		Offenses Commi	tted Against Fa	mily Member	'S			
			Offense					
Victim	Murder & Non- Negligent Manslaughter	Negligent Manslaughter	Kidnapping/ Abduction	Sexual Assault (Forcible)	Agg. Assault	Simple Assault	Intimi- dation	Total
Boy/Girlfriend	4	0	126	168	266	3254	436	4,254
Child	4	1	75	263	108	1616	149	2,216
Child of Boy/Girlfriend	3	0	4	13	10	133	18	181
Common-law Spouse	0	0	9	3	9	173	15	209
Ex-Spouse	0	0	30	13	21	212	158	434
GrandChild	0	0	2	44	1	67	3	117
GrandParent	0	0	1	0	6	36	3	46
Homosexual Relationship	0	0	0	2	10	74	10	96
In-Law	0	0	8	7	24	190	60	289
Other Family	1	1	13	236	60	493	91	895
Parent	0	0	9	0	103	796	80	988
Sibling	0	0	5	176	111	884	75	1,251
Spouse	3	0	87	32	169	2364	216	2,871
Step Child	0	0	7	59	12	159	15	252
Step Parent	0	0	0	5	14	98	26	143
Step Sibling	0	0	0	30	0	16	4	50
Total	15	2	376	1,051	924	10,565	1,359	14,292

# **Group B Arrest Data Breakdown**

Bountiful PD	Agency	Bad Checks	Curfew/ Loitering/ Vagrancy	Disorderly Conduct	DUI	Drunkenness	Family Offenses Non-Violent	Liquor Law Violations	Peeping Tom	Runaways	Trespass	All Other Offenses	Grand Total
BYU PD													
Cache-Rich Drug Task Force													
Carbon County Sheriff													
Centerville PD													
Clearfield PD	,												
Clinton PD													539
Davis Metro Narcotics Strike		1	9	53					0	0	13	240	476
Force		1	18					169	0	0			
Duchesne County Sheriff	Davis Metro Narcotics Strike	0				0	0		0	0	0	1	1
Farmington PD	Draper PD	0	16	37	130	6	13	162	0	3	51	167	585
Grantsville PD         0         4         13         14         12         0         65         0         0         14         69         191           Heber City PD         0         0         2         32         11         0         12         0         0         0         90         147           Helper PD         0         0         17         12         12         0         0         0         1         26         70           Ivins Public Safety         1         15         0         30         0         1         25         0         0         1         92         165           Kayswille PD         0         15         42         20         7         2         28         1         0         28         57         200           Layton PD         13         83         104         84         50         91         138         0         0         58         242         863           Logan PD         6         284         116         183         131         39         524         0         22         43         631         1,979           Midvale PD         0	Duchesne County Sheriff	1	1	7	30	9	8	50	0	1	4	264	375
Heber City PD	Farmington PD	0	10	20	51	5	2	28	0	4	3	235	358
Helper PD	Grantsville PD	0	4	13	14	12	0	65	0	0	14	69	191
North Salt Lake PD	Heber City PD	0	0	2	32	11	0	12	0	0	0	90	147
Raysville PD	Helper PD	0	0	17	12	12	0	0	0	2	1	26	70
Layton PD         13         83         104         84         50         91         138         0         0         58         242         863           Lindon PD         0         0         24         16         5         2         33         0         0         14         224         318           Logan PD         6         284         116         183         131         39         524         0         22         43         631         1,979           Midlard County Sheriff         0         0         8         9         6         0         3         0         0         1         12         39           Millard County Sheriff         0         2         22         37         19         0         75         0         0         15         35         205           Morgan County Sheriff         0         0         1         42         0         1         17         0         0         4         61         126           Murray PD         2         0         35         175         110         38         92         0         2         67         311         832	Ivins Public Safety	1	15	0	30	0	1	25	0	0	1	92	165
Lindon PD         0         0         24         16         5         2         33         0         0         14         224         318           Logan PD         6         284         116         183         131         39         524         0         22         43         631         1,979           Midvale PD         0         0         8         9         6         0         3         0         0         1         12         39           Millard County Sheriff         0         2         22         37         19         0         75         0         0         15         35         205           Morgan County Sheriff         0         0         1         42         0         1         17         0         0         4         61         126           Murray PD         2         0         35         175         110         38         92         0         2         67         311         832           Nager PD         2         3         5         26         1         3         43         0         0         0         177         260           North Ogden PD	Kaysville PD	0	15	42	20	7	2	28	1	0	28	57	200
Logan PD	Layton PD	13	83	104	84	50	91	138	0	0	58	242	863
Midvale PD         0         0         8         9         6         0         3         0         0         1         12         39           Millard County Sheriff         0         2         22         37         19         0         75         0         0         15         35         205           Morgan County Sheriff         0         0         1         42         0         1         17         0         0         4         61         126           Murray PD         2         0         35         175         110         38         92         0         2         67         311         832           Naples PD         2         3         5         26         1         3         43         0         0         0         177         260           North Ogden PD         0         0         6         12         0         4         0         0         1         2         53         78           North Salt Lake PD         1         17         27         31         10         0         55         0         0         3         257         401           Ogden PD	Lindon PD	0	0	24	16	5	2	33	0	0	14	224	318
Millard County Sheriff         0         2         22         37         19         0         75         0         0         15         35         205           Morgan County Sheriff         0         0         1         42         0         1         17         0         0         4         61         126           Muray PD         2         0         35         175         110         38         92         0         2         67         311         832           Naples PD         2         3         5         26         1         3         43         0         0         0         177         260           North Ogden PD         0         0         6         12         0         4         0         0         1         2         53         78           North Salt Lake PD         1         17         27         31         10         0         55         0         0         3         257         401           Ogden PD         8         117         767         272         683         84         356         0         1         0         2,101         4,389           Pleasa	Logan PD	6	284	116	183	131	39	524	0	22	43	631	1,979
Morgan County Sheriff         0         0         1         42         0         1         17         0         0         4         61         126           Murray PD         2         0         35         175         110         38         92         0         2         67         311         832           Naples PD         2         3         5         26         1         3         43         0         0         0         177         260           North Ogden PD         0         0         6         12         0         4         0         0         1         2         53         78           North Salt Lake PD         1         17         27         31         10         0         55         0         0         3         257         401           Ogden PD         8         117         767         272         683         84         356         0         1         0         2,101         4,389           Pleasant Grove PD         0         0         66         86         32         2         202         0         0         27         315         730           Price PD	Midvale PD	0	0	8	9	6	0	3	0	0	1	12	39
Murray PD         2         0         35         175         110         38         92         0         2         67         311         832           Naples PD         2         3         5         26         1         3         43         0         0         0         177         260           North Ogden PD         0         0         6         12         0         4         0         0         1         2         53         78           North Salt Lake PD         1         17         27         31         10         0         55         0         0         3         257         401           Ogden PD         8         117         767         272         683         84         356         0         1         0         2,101         4,389           Pleasant Grove PD         0         0         66         86         32         2         202         0         0         27         315         730           Price PD         2         0         62         60         40         6         69         0         7         14         111         371           Price PD	Millard County Sheriff	0	2	22	37	19	0	75	0	0	15	35	205
Naples PD         2         3         5         26         1         3         43         0         0         0         177         260           North Ogden PD         0         0         6         12         0         4         0         0         1         2         53         78           North Salt Lake PD         1         17         27         31         10         0         55         0         0         3         257         401           Ogden PD         8         117         767         272         683         84         356         0         1         0         2,101         4,389           Pleasant Grove PD         0         0         66         86         32         2         202         0         0         27         315         730           Price PD         2         0         62         60         40         6         69         0         7         14         111         371           Price PD         9         80         232         333         159         39         221         0         3         201         1,033         2,310           Riverdale	Morgan County Sheriff	0	0	1	42	0	1	17	0	0	4	61	126
North Ogden PD         0         0         6         12         0         4         0         0         1         2         53         78           North Salt Lake PD         1         17         27         31         10         0         55         0         0         3         257         401           Ogden PD         8         117         767         272         683         84         356         0         1         0         2,101         4,389           Pleasant Grove PD         0         0         66         86         32         2         202         0         0         27         315         730           Price PD         2         0         62         60         40         6         69         0         7         14         111         371           Prove PD         9         80         232         333         159         39         221         0         3         201         1,033         2,310           Riverdale PD         0         0         17         22         0         4         7         0         0         8         102         275           Roy PD<	Murray PD	2	0	35	175	110	38	92	0	2	67	311	832
North Salt Lake PD         1         17         27         31         10         0         55         0         0         3         257         401           Ogden PD         8         117         767         272         683         84         356         0         1         0         2,101         4,389           Pleasant Grove PD         0         0         66         86         32         2         202         0         0         27         315         730           Price PD         2         0         62         60         40         6         69         0         7         14         111         371           Prove PD         9         80         232         333         159         39         221         0         3         201         1,033         2,310           Riverdale PD         0         0         17         22         0         4         7         0         0         1         216         267           Roosevelt PD         1         48         6         36         1         1         72         0         0         8         102         275           Roy P	Naples PD	2	3	5	26	1	3	43	0	0	0	177	260
Ogden PD         8         117         767         272         683         84         356         0         1         0         2,101         4,389           Pleasant Grove PD         0         0         66         86         32         2         202         0         0         27         315         730           Price PD         2         0         62         60         40         6         69         0         7         14         111         371           Provo PD         9         80         232         333         159         39         221         0         3         201         1,033         2,310           Riverdale PD         0         0         17         22         0         4         7         0         0         1         216         267           Roosevelt PD         1         48         6         36         1         1         72         0         0         8         102         275           Roy PD         2         208         82         67         0         19         83         0         0         27         451         939           Salt Lake City		0	0	6	12	0	4	0	0	1	2	53	78
Pleasant Grove PD         0         0         66         86         32         2         202         0         0         27         315         730           Price PD         2         0         62         60         40         6         69         0         7         14         111         371           Provo PD         9         80         232         333         159         39         221         0         3         201         1,033         2,310           Riverdale PD         0         0         17         22         0         4         7         0         0         1         216         267           Rosevelt PD         1         48         6         36         1         1         72         0         0         8         102         275           Roy PD         2         208         82         67         0         19         83         0         0         27         451         939           Salt Lake City PD         14         4         691         1,298         1,280         137         1,999         2         0         2,021         5,141         12,587	North Salt Lake PD	1	17	27	31			55	0	0	3	257	
Price PD         2         0         62         60         40         6         69         0         7         14         111         371           Provo PD         9         80         232         333         159         39         221         0         3         201         1,033         2,310           Riverdale PD         0         0         17         22         0         4         7         0         0         1         216         267           Roosevelt PD         1         48         6         36         1         1         72         0         0         8         102         275           Roy PD         2         208         82         67         0         19         83         0         0         27         451         939           Salt Lake City PD         14         4         691         1,298         1,280         137         1,999         2         0         2,021         5,141         12,587           Salt Lake County Sheriff         1         1         327         421         204         333         605         0         0         177         7,064         9,133	Ogden PD	8	117	767	272	683	84	356	0	1	0	2,101	
Provo PD         9         80         232         333         159         39         221         0         3         201         1,033         2,310           Riverdale PD         0         0         17         22         0         4         7         0         0         1         216         267           Roosevelt PD         1         48         6         36         1         1         72         0         0         8         102         275           Roy PD         2         208         82         67         0         19         83         0         0         27         451         939           Salt Lake City PD         14         4         691         1,298         1,280         137         1,999         2         0         2,021         5,141         12,587           Salt Lake County Sheriff         1         1         327         421         204         333         605         0         0         177         7,064         9,133           Sandy PD         11         37         168         95         107         38         158         0         175         118         349         1,256 <td></td> <td>27</td> <td></td> <td></td>											27		
Riverdale PD         0         0         17         22         0         4         7         0         0         1         216         267           Roosevelt PD         1         48         6         36         1         1         72         0         0         8         102         275           Roy PD         2         208         82         67         0         19         83         0         0         27         451         939           Salt Lake City PD         14         4         691         1,298         1,280         137         1,999         2         0         2,021         5,141         12,587           Salt Lake County Sheriff         1         1         327         421         204         333         605         0         0         177         7,064         9,133           Sandy PD         11         37         168         95         107         38         158         0         175         118         349         1,256           SARATOGA SPRINGS PD         0         0         6         30         3         15         44         0         0         12         220         330													
Roosevelt PD         1         48         6         36         1         1         72         0         0         8         102         275           Roy PD         2         208         82         67         0         19         83         0         0         27         451         939           Salt Lake City PD         14         4         691         1,298         1,280         137         1,999         2         0         2,021         5,141         12,587           Salt Lake County Sheriff         1         1         327         421         204         333         605         0         0         177         7,064         9,133           Sandy PD         11         37         168         95         107         38         158         0         175         118         349         1,256           SARATOGA SPRINGS PD         0         0         6         30         3         15         44         0         0         12         220         330           South Jordan PD         3         10         24         76         11         7         143         0         2         0         313         5													
Roy PD         2         208         82         67         0         19         83         0         0         27         451         939           Salt Lake City PD         14         4         691         1,298         1,280         137         1,999         2         0         2,021         5,141         12,587           Salt Lake County Sheriff         1         1         327         421         204         333         605         0         0         177         7,064         9,133           Sandy PD         11         37         168         95         107         38         158         0         175         118         349         1,256           SARATOGA SPRINGS PD         0         0         6         30         3         15         44         0         0         12         220         330           South Jordan PD         3         10         24         76         11         7         143         0         2         0         313         589													
Salt Lake City PD         14         4         691         1,298         1,280         137         1,999         2         0         2,021         5,141         12,587           Salt Lake County Sheriff         1         1         327         421         204         333         605         0         0         177         7,064         9,133           Sandy PD         11         37         168         95         107         38         158         0         175         118         349         1,256           SARATOGA SPRINGS PD         0         0         6         30         3         15         44         0         0         12         220         330           South Jordan PD         3         10         24         76         11         7         143         0         2         0         313         589													
Salt Lake County Sheriff         1         1         327         421         204         333         605         0         0         177         7,064         9,133           Sandy PD         11         37         168         95         107         38         158         0         175         118         349         1,256           SARATOGA SPRINGS PD         0         0         6         30         3         15         44         0         0         12         220         330           South Jordan PD         3         10         24         76         11         7         143         0         2         0         313         589	•												
Sandy PD         11         37         168         95         107         38         158         0         175         118         349         1,256           SARATOGA SPRINGS PD         0         0         6         30         3         15         44         0         0         12         220         330           South Jordan PD         3         10         24         76         11         7         143         0         2         0         313         589													
SARATOGA SPRINGS PD         0         0         6         30         3         15         44         0         0         12         220         330           South Jordan PD         3         10         24         76         11         7         143         0         2         0         313         589	· · ·												
South Jordan PD 3 10 24 76 11 7 143 0 2 0 313 589	,												
South Ogden PD 1 0 11 39 0 5 1 0 0 0 120 177													

# **Group B Arrest Data Breakdown**

Agency	Bad Checks	Curfew/ Loitering/ Vagrancy	Disorderly Conduct	ING	Drunkenness	Family Offenses Non- Violent	Liquor Law Violations	Peeping Tom	Runaways	Trespass	All Other Offenses	Grand Total
South Salt Lake PD	0	3	17	97	102	15	56	0	1	16	592	899
Spanish Fork PD	6	0	23	35	25	10	82	0	0	36	371	588
St. George PD	3	88	146	242	214	12	613	0	0	92	1,002	2,412
Sunset PD	0	0	0	17	0	0	0	0	0	0	0	17
SUU PD	0	0	0	9	0	0	35	0	0	3	18	65
Syracuse PD	0	12	21	25	10	2	80	1	0	6	343	500
Taylorsville PD	1	2	65	141	46	34	94	0	0	42	447	872
Tooele County Sheriff	0	8	13	110	2	5	68	0	1	6	364	577
Tooele PD	26	44	110	193	59	20	91	2	8	61	587	1,201
Uintah County Sheriff	0	0	39	143	9	15	220	0	4	2	901	1,333
Utah County Sheriff	0	0	30	224	18	10	841	0	0	38	383	1,544
Utah State University PD	0	0	6	0	1	0	24	0	0	3	18	52
Vernal PD	1	31	91	109	2	25	302	1	2	5	827	1,396
Wasatch County Sheriff	0	0	0	24	0	0	0	0	0	0	0	24
Washington City PD	1	10	11	57	20	5	134	0	0	13	99	350
Washington County Sheriff	0	4	4	84	11	3	54	0	0	2	491	653
Weber County Sheriff	2	184	58	116	0	20	82	1	1	58	1,208	1,730
West Bountiful PD	0	0	8	17	4	1	5	0	3	9	123	170
West Jordan PD	3	0	178	192	0	45	164	0	0	45	417	1,044
West Valley PD	9	17	291	516	486	31	170	0	395	166	606	2,687
Woods Cross PD	4	2	45	22	7	3	55	0	5	3	161	307
Grand Total	140	1,476	4,306	6,784	4,049	1,179	9,045	8	645	3,657	30,975	62,264

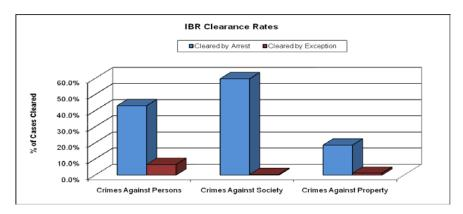
NOTE: Since only 62 of the reporting agencies submit IBR data, IBR statistics reflect only crimes reported by those jurisdictions. They do not reflect statewide data.

# **Group B Arrest Data Breakdown**

G	roup B Arı	restees by	Sex		
Offense	Female	% Female	Male	% Male	Grand Total
Bad Checks	65	0.1%	75	0.1%	140
Curfew/Loitering/Bagrancy	556	0.9%	920	1.5%	1,476
Disorderly Conduct	949	1.5%	3,357	5.4%	4,306
DUI	1,677	2.7%	5,107	8.2%	6,784
Drunkenness	734	1.2%	3,315	5.3%	4,049
Family Offenses Non- Violent	374	0.6%	805	1.3%	1,179
Liquor Law Violations	2,580	4.1%	6,465	10.4%	9,045
Peeping Tom		0.0%	8	0.0%	8
Runaways	367	0.6%	278	0.4%	645
Trespass	648	1.0%	3,009	4.8%	3,657
All Other Offenses	8,161	13.1%	22,814	36.6%	30,975
Grand Total	16,111	25.9%	46,153	74.1%	62,264

			Grou	p B Arre	stees by Rac	е					
Offense	Asian or Pacific Islander	% Asian or Pacific Islander	Black	% Black	American Indian or Alaskan Native	% American Indian or Alaskan Native	Unknown	% Unknown	White	% White	Grand Total
Bad Checks	4	0.0%	2	0.0%	0	0.0%	6	0.0%	128	0.2%	140
Curfew/Loitering/Vagrancy	19	0.0%	39	0.1%	39	0.1%	58	0.1%	1321	2.1%	1,476
Disorderly Conduct	125	0.2%	234	0.4%	88	0.1%	201	0.3%	3658	5.9%	4,306
DUI	153	0.2%	153	0.2%	161	0.3%	323	0.5%	5994	9.6%	6,784
Drunkenness	76	0.1%	118	0.2%	580	0.9%	98	0.2%	3177	5.1%	4,049
Family Offenses Non- Violent	15	0.0%	37	0.1%	17	0.0%	50	0.1%	1060	1.7%	1,179
Liquor Law Violations	179	0.3%	283	0.5%	552	0.9%	382	0.6%	7649	12.3%	9,045
Peeping Tom	0	0.0%	1	0.0%	1	0.0%	2	0.0%	4	0.0%	8
Runaways	29	0.0%	18	0.0%	10	0.0%	19	0.0%	569	0.9%	645
Trespass	94	0.2%	298	0.5%	223	0.4%	104	0.2%	2938	4.7%	3,657
All Other Offenses	650	1.0%	1523	2.4%	900	1.4%	1276	2.0%	26626	42.8%	30,975
Grand Total	1,344	2.2%	2706	4.3%	2571	4.1%	2519	4.0%	53124	85.3%	62,264

#### **IBR Clearance Rates**



NOTE: Since only 62 of the reporting agencies submit IBR data, IBR statistics reflect only crimes reported by those jurisdictions. They do not reflect statewide data. An offense cleared in 2008 may have occurred in a previous year.

For a list of agencies that submit IBR data, see Page 53.

For a definition of *Clearance*, see Page 67.

Offense	Number of Incidents	Number of Incidents Cleared by Arrest	Number of Incidents Cleared by Exception	Total Cleared	Percent Cleared
Crin	nes Against P	ersons			
Assault Offenses	24,544	11,335	1,500	12,835	52.29%
Homicide Offenses	32	31	3	34	106.25%
Kidnapping/Abduction	490	116	35	151	30.82%
Sex Offenses - Forcible	2,711	494	292	786	28.99%
Sex Offenses - Nonforcible	264	87	19	106	40.15%
Total	28,041	12,063	1,849	13,912	49.61%
Crir	mes Against S	Society			
Drug/Narcotic Offenses	18,284	11,123	43	11,166	61.07%
Gambling Offenses	14	8	0	8	57.14%
Pornography/Obscene Material	258	61	6	67	25.97%
Prostitution Offenses	525	448	2	450	85.71%
Weapon Law Violations	2,189	1,071	29	1,100	50.25%
Total	21,270	12,711	80	12,791	60.14%
Crin	nes Against P	roperty			
Arson	283	96	2	98	34.63%
Bribery	5	2		2	40.00%
Burglary/Breaking & Entering	11,930	1,356	183	1,539	12.90%
Counterfeiting/Forgery	3,488	1,024	94	1,118	32.05%
Destruction/Damage/Vandalism of Property	34,532	3,874	349	4,223	12.23%
Embezzlement	125	27	4	31	24.80%
Extortion/Blackmail	35	2	3	5	14.29%
Fraud Offenses	7,953	777	174	951	11.96%
Larceny/Theft Offenses	61,305	15,179	558	15,737	25.67%
Motor Vehicle Theft	6,667	407	101	508	7.62%
Robbery	1,340	527	48	575	42.91%
Stolen Property Offenses	1,347	730	6	736	54.64%
Total	129,010	24,001	1,522	25,523	19.78%
Grand Total	178,321	48,775	3,451	52,226	29.29%

**ADULT**: An individual 18 years of age or older.

**AGGRAVATED ASSAULT**: The FBI's Uniform Crime Reporting Program defines Aggravated Assault as: "An unlawful attack by one person upon another wherein the offender uses a weapon or displays it in a threatening manner, or the victim suffers obvious severe or aggravated bodily injury involving apparent broken bones, loss of teeth, possible internal injury, severe laceration, or loss of consciousness." See also, Simple Assault

**ALL OTHER OFFENSES**: Agencies that submit Summary Based data record all arrests that cannot be categorized under any other Part II Category in "All Other Offenses." Such arrests can include, but are not limited to, the crimes of: Anarchism, Bigamy and Polygamy, Blackmail, Bribery, Contempt of Court, Contributing to Juvenile Delinquency, Kidnapping, Marriage within Prohibited Degrees, Perjury, Possession of Burglary Tools, Possession of Narcotic Paraphernalia, Riot, and Trespass.

**AMERICAN INDIAN OR ALASKAN NATIVE - RACE**: A person having origins in any of the original peoples of North America, and who maintains cultural identification through tribal affiliation or community recognition. The other three categories of race are White, Black, and Asian or Pacific Islander. *From the FBI's Uniform Crime Reporting Handbook* 

**ARSON**: The FBI's Uniform Crime Reporting Program defines Arson as: "Unlawfully and intentionally damaging, or attempting to damage, any real or personal property by fire or incendiary device."

**ASIAN OR PACIFIC ISLANDER - RACE**: A person having origins in any of the original peoples of the Far East, Southeast Asia, the Indian subcontinent, or the Pacific Islands. The other three categories of race are White, Black, and American Indian or Alaskan Native. *From the FBI's Uniform Crime Reporting Handbook* 

**BAD CHECKS**: Knowingly and intentionally writing and/or negotiating checks drawn against insufficient or nonexistent funds. Includes fraudulent checks and insufficient funds checks but not counterfeited checks or forged checks. *From the FBI's Uniform Crime Reporting Handbook, NIBRS Edition* 

**BLACK - RACE**: A person having origins in any of the black racial groups of Africa. The other three categories of race are White, American Indian or Alaskan Native, and Asian or Pacific Islander. *From the FBI's Uniform Crime Reporting Handbook* 

BLACKMAIL: see Extortion/Blackmail

**BRIBERY**: The offering, giving, receiving, or soliciting of any thing of value (i.e., a bribe, gratuity, or kickback) to sway the judgment or action of a person in a position of trust or influence. *From the FBI's Uniform Crime Reporting Handbook, NIBRS Edition* 

**BURGLARY**: The FBI's Uniform Crime Reporting Program defines Burglary as: "The unlawful entry into a building or other structure with the intent to commit a felony or a theft."

**CLEARANCE** - incidents may be cleared by arrest or by exceptional means.

Clearance by Arrest. The FBI's Uniform Crime Reporting Program states that "an offense is cleared by arrest or solved for crime reporting purposes when at least one person is: 1) arrested, 2) charged with the commission of the offense; and then turned over to the court for prosecution (whether following arrest, court summons, or police notice). Although no physical arrest is made, a clearance when the offender is a person under 18 years of age and is cited to appear in juvenile court or before other juvenile authorities."

Clearance by Exception: The FBI's Uniform Crime Reporting Program states that "In certain situations, law enforcement is not able to follow the three outlined steps under 'clearance by arrest' to clear offenses known to them." However, "if the following questions can be answered 'yes,' the offense is considered to be 'Cleared by Exception.'"

- 1. Has the investigation definitely established the identity of the offender?
- 2. Is there enough information to support an arrest, charge, and turning over to the court for prosecution?
- 3. Is the exact location of the offender known so that the subject could be taken into custody now?
- 4. Is there some reason outside law enforcement control that precludes arresting, charging, and prosecuting the offender?

Some examples of exceptional clearance situations:

- Death of the offender (suicide, killed by law enforcement, murder-suicide situation, natural causes)
- Deathbed confession by offender
- Offender already in custody or serving sentence for another offense
- Extradition denied
- Victim refuses to cooperate in prosecution
- The handling of a juvenile offender to his/her parents in instances involving minor offenses where no referral is made to juvenile court

The preceding from the "Uniform Crime Reporting Handbook," pages 41 and 42.

**COUNTERFEITING/FORGERY**: The altering, copying, or imitation of something, without authority or right, with the intent to deceive or defraud by passing the copy or thing altered or imitated as that which is original or genuine; or the selling, buying, or possession of an altered, copied, or imitated thing with the intent to deceive or defraud. *From the FBI's Uniform Crime Reporting Handbook, NIBRS Edition* 

**CRIME RATE PER 1,000**: Number of crimes committed for every 1,000 residents. Breaking down the number of crimes by size of population is one way to gauge how an agency's crime rates compare with those of other agencies. Crime Rate per 1,000 is calculated by dividing the agency's number of crimes by the agency's population, and multiplying the result by 1,000. ((Crimes/Population)\*1,000)

**CURFEW/LOITERING/VAGRANCY VIOLATIONS**: The violation of a court order, regulation, ordinance, or law requiring the withdrawal of persons from the streets or other specified areas; prohibiting persons from remaining in an area or place in an idle or aimless manner; or prohibiting persons from going from place to place without visible means of support. *From the FBI's Uniform Crime Reporting Handbook, NIBRS Edition* 

**DANGEROUS NONNARCOTIC DRUGS**: According to the Federal Bureau of Investigation's Uniform Crime Reporting Program, the drug category "Dangerous Nonnarcotic Drugs" includes drugs such as barbiturates, Benzedrine, etc.

**DESTRUCTION / DAMAGE / VANDALISM OF PROPERTY**: To willfully or maliciously destroy, damage, deface, or otherwise injure real or personal property without the consent of the owner or the person having custody or control of it. *From the FBI's Uniform Crime Reporting Handbook, NIBRS Edition* 

**DISORDERLY CONDUCT**: Any behavior that tends to disturb the public peace or decorum, scandalizes the community, or shock the public sense of morality. *From the FBI's Uniform Crime Reporting Handbook, NIBRS Edition* 

**DRIVING UNDER THE INFLUENCE**: Driving or operating a motor vehicle or common carrier while mentally or physically impaired as the result of consuming an alcoholic beverage or using a drug or narcotic. This offense includes driving while intoxicated and operating a bus, train, streetcar, boat, etc., while under the influence. *From the FBI's Uniform Crime Reporting Handbook, NIBRS Edition* 

**DRUG/NARCOTIC OFFENSES**: The violation of laws prohibiting the production, distribution, and/or use of certain controlled substances and the equipment or devices utilized in their preparation and/or use. *From the FBI's Uniform Crime Reporting Handbook, NIBRS Edition* 

**DRUNKENNESS**: To drink alcoholic beverages to the extent that one's mental faculties and physical coordination are substantially impaired. Included are drunk and disorderly, common drunkard, habitual drunkard, and intoxication. *From the FBI's Uniform Crime Reporting Handbook, NIBRS Edition* 

**EMBEZZLEMENT**: The unlawful misappropriation by an offender to his/her own use or purpose of money, property, or some other thing of value entrusted to his/her care, custody, or control. *From the FBI's Uniform Crime Reporting Handbook, NIBRS Edition* 

**EXTORTION/BLACKMAIL**: To unlawfully obtain money, property, or any other thing of value, either tangible or intangible, through the use or threat of force, misuse of authority, threat of criminal prosecution, threat of destruction of reputation or social standing, or through other coercive means. *From the FBI's Uniform Crime Reporting Handbook, NIBRS Edition* 

**FAMILY OFFENSES, NON-VIOLENT**: Unlawful, non-violent acts by a family member (or legal guardian) which threaten the physical, mental, or economic well-being or morals of another family member and which are not classifiable as other offenses, such as Assault, Incest, Statutory Rape, etc. This offense includes: abandonment, desertion, neglect, non-support, non-violent abuse, and non-violent cruelty to other family members. It also includes the non-payment of court-ordered alimony, as long as it is not considered to be "Contempt of Court" within the reporting jurisdiction. *From the FBI's Uniform Crime Reporting Handbook, NIBRS Edition* 

**FORCIBLE FONDLING**: The touching of the private body parts of another person for the purpose of sexual gratification, forcibly and/or against that person's will; or, not forcibly or against the person's will where the victim is incapable of giving consent because of his/her youth or because of his/her temporary or permanent mental incapacity. For Incident Based Reporting (IBR) purposes, this falls under the category of "Sex Offenses, Forcible." *From the FBI's Uniform Crime Reporting Handbook, NIBRS Edition* 

**FORCIBLE RAPE**: The carnal knowledge of a person, forcibly and/or against that person's will; or not forcibly or against the person's will where the victim is incapable of giving consent because of his/her temporary or permanent mental or physical incapacity (or because of his/her youth.) For Incident Based Reporting (IBR) purposes, this falls under the category of "Sex Offenses, Forcible." *From the FBI's Uniform Crime Reporting Handbook, NIBRS Edition* 

**FORCIBLE SODOMY**: Oral or anal sexual intercourse with another person, forcibly and/or against that person's will, or not forcibly or against the person's will where the victim is incapable of giving consent because of his/her youth or because of his/her temporary or permanent mental or physical incapacity. For Incident Based Reporting (IBR) purposes, this falls under the category of "Sex Offenses, Forcible." *From the FBI's Uniform Crime Reporting Handbook, NIBRS Edition* 

**FRAUD**: The intentional perversion of the truth for the purpose of inducing another person or other entity in reliance upon it to part with some thing of value or to surrender a legal right. *From the FBI's Uniform Crime Reporting Handbook, NIBRS Edition* 

**GAMBLING OFFENSES**: To unlawfully bet or wager money or something else of value; assist, promote, or operate a game of chance for money or some other stake; possess or transmit wagering information; manufacture, sell, purchase, possess, or transport gambling equipment, devices, or goods; or tamper with the outcome of a sporting event or contest to gain a gambling advantage. *From the FBI's Uniform Crime Reporting Handbook, NIBRS Edition* 

**GROUP A OFFENSES**: Agencies that submit data using the Incident Based Reporting (IBR) system submit detailed data on 22 "Group A" Offenses, which include: Arson, Assault Offenses, Bribery, Burglary, Counterfeiting/Forgery, Destruction/Damage/Vandalism of Property, Drug/Narcotic Offenses, Embezzlement, Extortion/Blackmail, Fraud Offenses, Gambling Offenses, Homicide Offenses, Kidnapping/Abduction, Larceny/Theft Offenses, Motor Vehicle Theft, Pornography/Obscene Material, Prostitution Offenses, Robbery, Sex Offenses (Forcible), Sex Offenses (Non-forcible), Stolen Property Offenses, and Weapon Law Violations. In contrast, agencies that submit data using the Summary Based Reporting system only submit detailed data on the eight "Index Crimes." (IBR agencies also submit arrest data on 10 "Group B Offenses.")

**GROUP B OFFENSES**: Agencies that submit data using the Incident Based Reporting (IBR) system submit arrest data on the 11 "Group B Offenses" of Bad Checks, Curfew/Loitering/Vagrancy Violations, Disorderly Conduct, DUI, Drunkenness, Family Offenses (Non-violent), Liquor Law Violations, Peeping Tom, Runaways, Trespass, and All Other Offenses. (IBR agencies also submit detailed data on 22 "Group A Offenses.")

**HATE CRIME**: The FBI's Uniform Crime Reporting Program defines Hate Crime as: "A criminal offense committed against a person or property which is motivated, in whole or in part, by the offender's bias against a race, religion, ethnic/national origin group, or sexual orientation group."

**HISPANIC - ETHNICITY**: All persons of Mexican, Puerto Rican, Cuban, Central or South American, or other Spanish culture or origin, regardless of race. The other category of ethnicity is Non-Hispanic. *From the FBI's Uniform Crime Reporting Handbook* 

**HOMICIDE**: The FBI's Uniform Crime Reporting Program defines Homicide as: "The willful (non-negligent) killing of one human being by another."

**INCEST**: Non-forcible sexual intercourse between persons who are related to each other within the degrees wherein marriage is prohibited by law. For Incident Based Reporting (IBR) purposes, this falls under the category of "Sex Offenses, Non-forcible." *From the FBI's Uniform Crime Reporting Handbook, NIBRS Edition* 

**INCIDENT BASED REPORTING**: Incident Based Reporting (IBR) uses computer technology and a more detailed data base to collect details about the offenses, victims, offenders, property, and arrests involved in each crime incident. Because it gathers more detailed data than the traditional Summary Based Reporting Program, it is possible to analyze various aspects of the crime which is occurring in our society, and provide law enforcement administrators, elected officials, and other planners and policy makers with the precise information they need.

**INDEX CRIMES**: According to the Federal Bureau of Investigation's Uniform Crime Reporting Program, "Index Crimes" (also referred to as "Part I Crimes") are the offenses of Homicide, Rape, Robbery, Aggravated Assault, Burglary, Larceny/Theft, Motor Vehicle Theft, and Arson.

**INTIMIDATION**: To unlawfully place another person in reasonable fear of bodily harm through the use of threatening words and/or other conduct, but without displaying a weapon or subjecting the victim to actual physical attack. *From the FBI's Uniform Crime Reporting Handbook, NIBRS Edition* 

JUVENILE: Any individual 17 years of age or younger.

**KIDNAPPING / ABDUCTION**: The unlawful seizure, transportation, and/or detention of a person against his/her will, or of a minor without the consent of his/her custodial parent(s) or legal guardian. *From the FBI's Uniform Crime Reporting Handbook, NIBRS Edition* 

**LARCENY/THEFT**: The FBI's Uniform Crime Reporting Program defines Larceny/Theft as: "The unlawful taking, carrying, leading, or riding away of property from the possession, or constructive possession, of another person."

**LIQUOR LAW VIOLATIONS**: The violation of laws or ordinances prohibiting the manufacture, sale, purchase, transportation, possession, or use of alcoholic beverages. Does not include the separate offenses of Driving Under the Influence and Drunkenness. *From the FBI's Uniform Crime Reporting Handbook, NIBRS Edition* 

**MANSLAUGHTER BY NEGLIGENCE**: The FBI's Uniform Crime Reporting Program defines Manslaughter by Negligence as: "The killing of another person through gross negligence."

MOTOR VEHICLE: A self-propelled vehicle that runs on land surface and not on rails.

**MOTOR VEHICLE THEFT**: The FBI's Uniform Crime Reporting Program defines Motor Vehicle Theft as: "The theft of a Motor Vehicle."

Theft is defined as: "The unlawful taking, carrying, leading, or riding away of property from the possession, or constructive possession, of another person." A Motor Vehicle is defined as: "A self-propelled vehicle that runs on land surface and not on rails."

MURDER: see Homicide

**NON-HISPANIC - ETHNICITY**: All persons, regardless of race, who do not fit the definition of the Hispanic ethnic group. *From the FBI's Uniform Crime Reporting Handbook* 

**OFFENSES AGAINST FAMILY AND CHILDREN**: Unlawful, non-violent acts by a family member (or legal guardian) which threaten the physical, mental, or economic well-being or morals of another family member and which are not classifiable as other offenses, such as Assault, Incest, Statutory Rape, etc. This offense includes: abandonment, desertion, neglect, non-support, non-violent abuse, and non-violent cruelty to other family members. It also includes the non-payment of court-ordered alimony, as long as it is not considered to be "Contempt of Court" within the reporting jurisdiction. *From the FBI's Uniform Crime Reporting Handbook, NIBRS Edition* 

**OPIUM OR COCAINE AND THEIR DERIVATIVES**: According to the Federal Bureau of Investigation's Uniform Crime Reporting Program, the drug category "Opium or Cocaine and Their Derivatives" includes the drugs of opium, cocaine, morphine, heroin, codeine, and other similar narcotics.

**PART I CRIMES**: According to the Federal Bureau of Investigation's Uniform Crime Reporting Program, "Part I Crimes" (also referred to as "Index Crimes") are the offenses of Homicide, Rape, Robbery, Aggravated Assault, Burglary, Larceny/Theft, Motor Vehicle Theft, and Arson. See also Part II Crimes.

PART II CRIMES: According to the Federal Bureau of Investigation's Uniform Crime Reporting Program, "Part II Crimes" encompass all other crime classifications outside those defined as Part I offenses. Agencies that submit Summary Based data collect only arrest data for Part II Crimes. Part II crimes include: Simple Assaults, Counterfeiting/Forgery, Fraud, Embezzlement, Stolen Property Offenses, Vandalism, Weapons Offenses, Prostitution and Commercialized Vice, Sex Offenses (except rape, prostitution), Drug Abuse Violations, Gambling, Offenses Against the Family and Children, DUI, Liquor Laws, Drunkenness, Disorderly Conduct, Vagrancy, Curfew and Loitering, Runaways (under 18 years of age) and All Other Offenses.

**PEEPING TOM**: To secretly look through a window, doorway, keyhole, or other aperture for the purpose of voyeurism. From the FBI's Uniform Crime Reporting Handbook, NIBRS Edition

**PERSONAL WEAPON**: Hands, fists, feet, teeth, etc.

**PORNOGRAPHY/OBSCENE MATERIAL**: The violation of laws or ordinances prohibiting the manufacture, publishing, sale, purchase, or possession of sexually explicit material, e.g., literature, photographs, etc. *From the FBI's Uniform Crime Reporting Handbook, NIBRS Edition* 

**PROPERTY CRIMES**: The offenses of Burglary, Larceny/Theft, Motor Vehicle Theft, and Arson. See also Violent Crimes.

**PROSTITUTION OFFENSES**: To unlawfully engage in or promote sexual activities for profit. *From the FBI's Uniform Crime Reporting Handbook, NIBRS Edition* 

**RAPE**: The FBI's Uniform Crime Reporting Program defines Rape as: "The carnal knowledge of a person forcibly and/or against that person's will; or not forcibly or against the person's will where the victim is incapable of giving consent because of his/her temporary or permanent mental or physical incapacity (or because of his/her youth)."

**ROBBERY**: The FBI's Uniform Crime Reporting Program defines Robbery as: "The taking, or attempting to take, anything of value under confrontational circumstances from the control, custody, or care of another person by force or threat of force or violence and/or by putting the victim in fear of immediate harm."

**RUNAWAY**: A person under 18 years of age who has left home without the permission of his/her parent(s) or legal guardian. From the FBI's Uniform Crime Reporting Handbook, NIBRS Edition

**SEX OFFENSES, FORCIBLE**: Any sexual act directed against another person, forcibly and/or against that person's will; or not forcibly or against the person's will where the victim is incapable of giving consent. In Incident Based Reporting (IBR) this includes the categories of Forcible Rape, Forcible Sodomy, Sexual Assault With an Object, and Forcible Fondling. *From the FBI's Uniform Crime Reporting Handbook, NIBRS Edition* 

**SEX OFFENSES, NON-FORCIBLE**: Unlawful, non-forcible sexual intercourse. In Incident Based Reporting (IBR) this includes the categories of Incest and Statutory Rape. *From the FBI's Uniform Crime Reporting Handbook, NIBRS Edition* 

**SEX OFFENSES (NOT RAPE, PROSTITUTION)**: (Except forcible rape, prostitution, and commercialized vice.) Include all offenses against chastity, common decency, morals, and the like, such as: Incest, Indecent Exposure, Indecent Liberties, Sodomy or Crime Against Nature, Statutory Rape (no force), etc. *From the FBI's Uniform Crime Reporting Handbook* 

**SEXUAL ASSAULT WITH AN OBJECT**: To use an object or instrument to unlawfully penetrate, however slightly, the genital or anal opening of the body of another person, forcibly and/or against that person's will; or not forcibly or against the person's will where the victim is incapable of giving consent because of his/her youth or because of his/her temporary or permanent mental or physical incapacity. For Incident Based Reporting (IBR) purposes, this falls under the category of "Sex Offenses, Forcible." *From the FBI's Uniform Crime Reporting Handbook, NIBRS Edition* 

**SIMPLE ASSAULT**: The FBI's Uniform Crime Reporting Program defines Simple Assault as: "All assaults which do not involve the use of a firearm, knife, cutting instrument, or other dangerous weapon and in which there were no serious or aggravated injuries to the victim."

Simple Assault IS NOT considered an "Index Crime," and simple assaults are not included in breakdowns of "Index Crimes," or analyses of aggravated assaults. See the definition of Aggravated Assault.

**STATUTORY RAPE**: Non-forcible sexual intercourse with a person who is under the statutory age of consent. For Incident Based Reporting (IBR) purposes, this falls under the category of "Sex Offenses, Non-forcible." *From the FBI's Uniform Crime Reporting Handbook, NIBRS Edition* 

**STOLEN PROPERTY OFFENSES**: Receiving, buying, selling, possessing, concealing, or transporting any property with the knowledge that it has been unlawfully taken, as by burglary, embezzlement, fraud, larceny, robbery, etc. *From the FBI's Uniform Crime Reporting Handbook, NIBRS Edition* 

**SYNTHETIC NARCOTICS**: According to the Federal Bureau of Investigation's Uniform Crime Reporting Program, the drug category "Synthetic Narcotics" includes all "manufactured narcotics which can cause true drug addiction (demerol, methadones, etc.)"

**THEFT**: (also referred to as Larceny, or Larceny/Theft) The FBI's Uniform Crime Reporting Program defines Larceny/Theft as: "The unlawful taking, carrying, leading, or riding away of property from the possession, or constructive possession, of another person."

TOTAL CRIME INDEX: Total number of "Index Crimes" or "Part I Crimes" reported by an agency.

**TRESPASS OF REAL PROPERTY**: To unlawfully enter land, a dwelling, or other real property. From the FBI's Uniform Crime Reporting Handbook, NIBRS Edition

**UNIFORM CRIME REPORTING (UCR)**: A city, county, and state law enforcement program that provides a nationwide view of crime based on the submission of statistics by law enforcement agencies throughout the country. Data submitted in the Summary Based program is mostly limited to the reporting of known "Index Crimes" and criminal arrest data. Data submitted in the Incident Based Reporting (IBR) program gathers more detailed data than does the Summary Based program.

**VAGRANCY**: see Curfew/Loitering/Vagrancy Violations

**VANDALISM**: see Destruction/Damage/Vandalism of Property

**VIOLENT CRIMES**: The offenses of Homicide, Rape, Robbery, and Aggravated Assault. See also Property Crimes.

**WEAPON LAW VIOLATIONS**: The violation of laws or ordinances prohibiting the manufacture, sale, purchase, transportation, possession, concealment, or use of firearms, cutting instruments, explosives, incendiary devices, or other deadly weapons. *From the FBI's Uniform Crime Reporting Handbook, NIBRS Edition* 

**WHITE - RACE**: A person having origins in any of the original peoples of Europe, North Africa, or the Middle East. The other three categories of race are Black, American Indian or Alaskan Native, and Asian or Pacific Islander. *From the FBI's Uniform Crime Reporting Handbook*