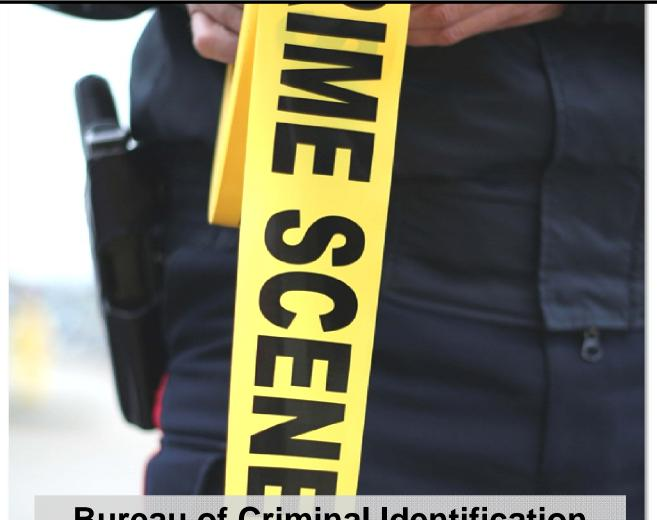
# **Utah Department of Public Safety**

# 2010 Crime in Utah Report



**Bureau of Criminal Identification** 

An Annual Report of Crime Statistics in Utah

**Department of Public Safety** D. Lance Davenport, Commissioner

**Bureau of Criminal Identification** Alice Moffat, Bureau Chief

# **Table of Contents**

| Introduction                           | 3  |
|--|----|
| Acknowledgements                       | 4  |
| Summary Analysis                       | 6  |
| Crime Factors                          | 7  |
| Crime Clock                            | 8  |
| Crime Cycle                            | 9  |
| Officers Assaulted                     | 10 |
| Law Enforcement Employees per Agency   | 12 |
| Local Agency Overview                  | 18 |
| Estimated Agency Crime Totals          | 24 |
| Arrest Data by Agency                  | 30 |
| Arrest Data by Offense                 | 33 |
| Crime Trends                           | 34 |
| Homicide                               | 35 |
| Rape                                   | 39 |
| Robbery                                | 41 |
| Aggravated Assault                     | 43 |
| Burglary                               | 45 |
| Larceny                                | 47 |
| Motor Vehicle Theft                    | 49 |
| Property Stolen and Recovered          | 51 |
| Ten Year Trends                        | 52 |
| Hate Crimes                            | 60 |
| Incident Based Reporting (NIBRS)       | 62 |
| Agencies Submitting NIBRS to BCI       | 63 |
| NIBRS Reporting by County (Percentage) | 64 |
| Crimes Against Persons                 | 65 |
| Crimes Against Property                | 67 |
| Crimes Against Society                 | 69 |
| Domestic Violence Analysis             | 71 |
| Group B Arrests by Agency              | 73 |
| Group B Arrest Breakdown               | 75 |
| Clearance Rates                        | 76 |
| Glossary                               | 77 |

#### Introduction

This 2010 Crime in Utah report is published by the Bureau of Criminal Identification to give governmental leaders and citizens a better understanding of criminal activity in the state. The report is a compilation of crime data reported by local law enforcement agencies throughout the state. The data is reported under the guidelines of the Uniform Crime Reporting (UCR) program, a national program which uses generic crime definitions to ensure that crime data is comparable across political boundaries. BCI forwards data collected from Utah law enforcement agencies to the FBI, who in turn combines it with data from other states to compile and publish an annual report called *Crime in the United States*.

UCR data is collected in two formats: "summary based reporting" which has undergone only minor changes since the 1930's, and "incident based reporting" (IBR) which uses computer technology to collect more detailed information. The summary based system is still used by about half of Utah law enforcement agencies. Therefore, the data from agencies participating in the IBR system is also presented in the summary format to ensure comparable numbers. IBR data is also presented in more detail in a separate section of this report.

In the summary based system, crimes are divided into two categories: *Part I Crimes*, which include criminal homicide (murder, non-negligent manslaughter, and manslaughter by negligence), forcible rape (which is defined by the UCR program as the carnal knowledge of a female forcibly and against her will), robbery, aggravated assault, burglary, larceny-theft, motor vehicle theft, and arson; and *Part II Crimes*, which include all other non-traffic crimes. The Part I crimes, except manslaughter by negligence, make up the "crime index" used by the FBI to track our nation's crime situation. Therefore, these crimes are often referred to as index crimes. The number of known offenses and arrests are reported on Part I Crimes, while only arrests are reported on Part II Crimes. If multiple Part I offenses are committed in the same criminal episode, only the most serious offense is reported.

The Part I Crimes are also categorized as *violent crimes* (murder and non-negligent manslaughter, forcible rape, robbery, and aggravated assault) and *property crimes* (burglary, larceny-theft, motor vehicle theft, and arson) for analysis purposes.

The statistics presented in this report are only as accurate as the data provided by the local law enforcement agencies. Seventeen out of one hundred forty-five law enforcement agencies did not submit data for this report.

## Acknowledgements

The Department of Public Safety would like to acknowledge and recognize the following law enforcement agencies for their dedication to the UCR/IBR programs. Without their efforts to provide BCI with their crime data, this report would not be possible.

#### **BEAVER COUNTY AGENCIES**

Beaver County Sheriff's Office

#### **BOX ELDER COUNTY AGENCIES**

Box Elder County Sheriff's Office Brigham City PD Perry PD Tremonton PD

#### **CACHE COUNTY AGENCIES**

Cache County Sheriff's Office Cache-Rich Drug Task Force Logan PD North Park PD Smithfield PD Utah State University PD

#### **CARBON COUNTY AGENCIES**

Carbon County Sheriff's Office College Of Eastern Utah PD Helper PD Price PD Wellington PD

#### **DAGGETT COUNTY AGENCIES**

Daggett County Sheriff's Office

#### **DAVIS COUNTY AGENCIES**

Davis County Sheriff's Office Bountiful PD Centerville PD Clearfield PD Clinton PD Davis Metro Narcotics Strike Force Farmington PD Kaysville PD Layton PD North Salt Lake PD Sunset PD Svracuse PD West Bountiful PD Woods Cross PD

#### **DUCHESNE COUNTY AGENCIES**

Duchesne County Sheriff's Office Roosevelt PD

#### **EMERY COUNTY AGENCIES**

Emery County Sheriff's Office

#### **GARFIELD COUNTY AGENCIES**

None Submitted

#### **GRAND COUNTY AGENCIES**

Grand County Sheriff's Office Moab PD

#### **IRON COUNTY AGENCIES**

Iron County Sheriff's Office Brian Head Marshal Cedar City PD Enoch PD Southern Utah University PD

#### JUAB COUNTY AGENCIES

Juab County Sheriff's Office Nephi PD

#### KANE COUNTY AGENCIES

Kane County Sheriff's Office Big Water Marshals Office Kanab PD

#### **MILLARD COUNTY AGENCIES**

Millard County Sheriff's Office

#### **MORGAN COUNTY AGENCIES**

Morgan County Sheriff's Office

#### **PIUTE COUNTY AGENCIES**

None Submitted

#### **RICH COUNTY AGENCIES**

Rich County Sheriff's Office

#### SALT LAKE COUNTY AGENCIES

Unified Police Dept of Greater Salt Lake Bluffdale PD Cottonwood Heights PD Draper PD Granite School District PD Midvale PD Murray PD Salt Lake City PD Sandy PD

South Jordan PD South Salt Lake PD Taylorsville PD University Of Utah PD Utah Transit Authority DPS West Jordan PD

West Valley PD

#### SAN JUAN COUNTY AGENCIES

San Juan County Sheriff's Office Blanding PD Monticello PD

#### SANPETE COUNTY AGENCIES

Centerfield PD Fairview PD Moroni PD Mt. Pleasant PD

#### SEVIER COUNTY AGENCIES

Sevier County Sheriff's Office Richfield PD Salina PD

#### **SUMMIT COUNTY AGENCIES**

Summit County Sheriff's Office Kamas PD Park City PD

#### **TOOELE COUNTY AGENCIES**

Tooele County Sheriff's Office Grantsville PD Stockton PD Tooele PD

#### **UINTAH COUNTY AGENCIES**

Uintah County Sheriff's Office Naples PD Vernal PD

#### **UTAH COUNTY AGENCIES**

Utah County Sheriff's Office American Fork/Cedar Hills PD BYU PD Lehi PD Lindon PD Lone Peak PD Mapleton PD Orem DPS

Payson PD Pleasant Grove PD Provo PD Salem PD

Santaquin/Genola PD Saratoga Springs PD Spanish Fork PD Springville PD Utah County Major Crimes Task Force

Utah County Prosecutor-Inv Div Utah Valley University PD

#### **WASATCH COUNTY AGENCIES**

Wasatch County Sheriff's Office Heber City PD

#### **WASHINGTON COUNTY AGENCIES**

Washington County Sheriff's Office Hildale PD Hurricane PD Ivins City Public Safety La Verkin PD Santa Clara PD Springdale PD St. George PD Washington City PD

Continued on Page 5

#### **WAYNE COUNTY AGENCIES**

Wayne County Sheriff's Office

#### **WEBER COUNTY AGENCIES**

Weber County Sheriff's Office Harrisville PD North Ogden PD Ogden PD Pleasant View PD Riverdale PD Roy PD South Ogden PD Weber State University PD

#### **UTAH STATE AGENCIES**

Parks and Recreation Utah Highway Patrol Wildlife Resources

The population represented by the participating agencies listed above constitutes 98.61% of the state. The population covered by the non-participating agencies represents 1.39% of the state.

#### **Non-Participating Agencies:**

| County            | Agency                     |
|-------------------|----------------------------|
| Beaver County     | Minersville PD             |
| Box Elder County  | Garland PD                 |
| Box Elder County  | Mantua PD                  |
| Box Elder County  | Willard PD                 |
| Carbon County     | East Carbon PD             |
| Garfield County   | Garfield County Sheriff    |
| Iron County       | Parowan PD                 |
| Piute County      | Piute County Sheriff       |
| Salt Lake County  | Alta Marshal               |
| Sanpete County    | Sanpete County Sheriff     |
| Sanpete County    | Ephraim PD                 |
| Sanpete County    | Fountain Green PD          |
| Sanpete County    | Gunnison PD                |
| Sanpete County    | Snow College Public Safety |
| Sanpete County    | Spring City PD             |
| Washington County | Dixie College PD           |
| Washington County | Leeds PD                   |

#### **County Population Coverage:**

| County     | Population | % of Population Covered |
|------------|------------|-------------------------|
| Beaver     | 6,629      | 86.32%                  |
| Box Elder  | 49,975     | 90.28%                  |
| Cache      | 112,656    | 100.00%                 |
| Carbon     | 21,403     | 93.92%                  |
| Daggett    | 1,059      | 100.00%                 |
| Davis      | 306,479    | 100.00%                 |
| Duchesne   | 18,607     | 100.00%                 |
| Emery      | 10,976     | 100.00%                 |
| Garfield   | 5,172      | 0.00%                   |
| Grand      | 9,225      | 100.00%                 |
| Iron       | 46,163     | 93.96%                  |
| Juab       | 10,246     | 100.00%                 |
| Kane       | 7,125      | 100.00%                 |
| Millard    | 12,503     | 100.00%                 |
| Morgan     | 9,469      | 100.00%                 |
| Piute      | 1,556      | 0.00%                   |
| Rich       | 2,264      | 100.00%                 |
| Salt Lake  | 1,029,655  | 99.96%                  |
| San Juan   | 14,746     | 100.00%                 |
| Sanpete    | 27,822     | 26.23%                  |
| Sevier     | 20,802     | 100.00%                 |
| Summit     | 36,324     | 100.00%                 |
| Tooele     | 58,218     | 100.00%                 |
| Uintah     | 32,588     | 100.00%                 |
| Utah       | 516,564    | 100.00%                 |
| Wasatch    | 23,530     | 100.00%                 |
| Washington | 138,115    | 99.41%                  |
| Wayne      | 2,778      | 100.00%                 |
| Weber      | 231,236    | 100.00%                 |

## **2010 Summary Analysis**

The population figures used in this book are based on data received from the U.S. Census Bureau. The U.S. Census Bureau's web site for population totals and the methodology used is located here: http://www2.census.gov/census\_2010/04-Summary\_File\_1/

- In 2010, a total of 92,776 index crimes were committed, which indicates a **4.12% decrease in** the overall total of index crimes from 2009.
- The number of violent crimes **decreased 2.57%** from the previous year; with an increase in the number of homicides (12.2%) and decreases in the numbers of rapes (1.08%), robberies (3.73%), and aggravated assaults (2.69%).
- Property crime **decreased 4.22%**. Larceny decreased 3.5%, motor vehicle theft decreased 14.15%, and arson decreased 15.18%; burglary also decreased 3.14%.
- Firearms were used in 43.48% of the homicides reported.
- 41.18% of the homicides reported involved family relationships, 49.02% did not, and in 9.8% of the homicides the victim/offender relationship was unknown.
- The value of property stolen in 2010 amounted to \$84,612,581. Of that amount, \$18,276,969 was recovered, indicating a 21.6% recovery rate.
- The dollar value of property stolen during 2010 was \$84,612,581, down by 7.4% from last year. Reported recoveries totaled \$18,276,969, a 10.59% decrease from last year.
- Residential burglaries accounted for 68.28% of all burglaries. Of all residential burglaries, 58.20% were known to be committed during daytime hours (6:00 am to 6:00 pm), 36.69% were known to be committed during nighttime hours (6:00 pm to 6:00 am), and the time of day could not be established for 5.11% of reported residential burglaries.
- Reported hate crimes increased from 55 in 2009 to 71 in 2010, a 29.09% increase.
- There were 144,433 arrests reported in 2010. This is up 0.98% from 2009.
- Adult arrests decreased 6.37%. Juvenile arrests decreased 7.89%. (This adult and juvenile
  arrest data does not include arrests made by the Utah Highway Patrol, as they do not separate
  arrests into juvenile and adult categories.)

#### **Crime Factors**

In order to produce a meaningful statistical profile of crime within the State of Utah, each law enforcement agency is asked to participate in the Uniform Crime Reporting (UCR) program, reporting data on crimes that became known to law enforcement within their jurisdiction. Utah uses the same offense classifications used in the national UCR program so that the resulting crime statistics are comparable to those compiled across the nation.

In the UCR program, crimes are divided into two categories: Part I Crimes (or "Index Crimes"), which include homicide and non-negligent manslaughter, forcible rape, robbery, aggravated assault, burglary, larceny, motor vehicle theft, and arson; and Part II crimes, which include all other non-traffic offenses. If more than one Part I offense is committed in the same criminal episode, only the most serious offense is reported. Only arrest data is collected on the Part II crimes.

Crime rates in this publication are based on the stable population of the municipality. Although transient populations definitely impact the volume and nature of crime, it is impractical to base crime rate calculations on these fluctuating populations. Therefore, a municipality with high transient populations may have a higher crime rate than another municipality of similar size.

Characteristics of the community influence criminal activity and should be considered when attempting to interpret crime statistics presented herein. Seventeen Utah law enforcement agencies did not report crime statistics to the state.

Below are some factors which will affect the type and volume of crime that occurs and is subsequently reported in a given location.

- Density and size of the population of the community and of the surrounding area.
- Relative stability of the population, including seasonal, commuter, and other transient populations.
- Composition of the population, particularly with reference to age, sex, and socioeconomic status.
- Economic status, including job availability and mores of the population.
- Climate, including seasonal weather conditions.
- Cultural conditions such as educational levels, recreational opportunities, and religious characteristics.
- Effective strength of law enforcement, including cooperation of neighboring agencies, reservations and federal law enforcement agencies.
- Administrative and investigative emphasis and efficiency of the local law enforcement agency, including the degree of adherence to crime reporting standards.
- Policies of other components of the criminal justice system (i.e., prosecutorial, judicial, correctional, and probational).
- Attitudes of the public toward law enforcement and their crime reporting practices.

This report reflects crime in Utah as far as it is completely and accurately reported by local law enforcement agencies to the Utah Bureau of Criminal Identification.

#### **Crime Clock**

# On the average, one INDEX CRIME is reported every 5.67 minutes in the State of Utah.

One **homicide** every **7.93** days

One rape every 9.57 hours

One **robbery** every **6.93** hours



One aggravated assault every 2.47 hours

One **burglary** every **36.72** minutes

One **larceny** every **7.84** minutes

One motor vehicle theft every 1.63 hours

One arson every 1.28 days

The Crime Clock should be viewed with care. Being an aggregate representation of UCR data, it is designed to convey the annual reported crime experience by showing the relative frequency in occurrence of the Index Offenses. This mode of display should not be taken to imply regularity in the commission of the Part I Offenses; rather, it represents the annual ratio of crime to fixed time intervals.

## **Crime Cycle**

Average number of index crimes reported in a 24 hour period in Utah.

**Homicides** 

0.13

Rapes

2.51

## **Total Index Crimes**

**Robberies** 

3.46

254.18

**Aggravated Assaults** 

9.7

**Burglaries** 

39.22

C'S

Larcenies

183.69

**Motor Vehicle Thefts** 

14.7

**Arsons** 

0.78

The Crime Cycle should be viewed with care. Being an aggregate representation of UCR data, it is designed to convey the annual reported crime experience by showing the relative frequency in occurrence of the Index Offenses. This mode of display should not be taken to imply regularity in the commission of the Part I Offenses; rather, it represents the annual ratio of crime to fixed time intervals.

#### Officers Assaulted

When reviewing the information on Law Enforcement Officers Killed and Assaulted in this publication the following needs to be considered:

- The data in the tables and charts reflect the number of victim officers, not the number of incidents or weapons used.
- The UCR Program considers any part of the body that can be used as weapons (such as hands, fists, or feet) to be personal weapons and designates them as such in its data.

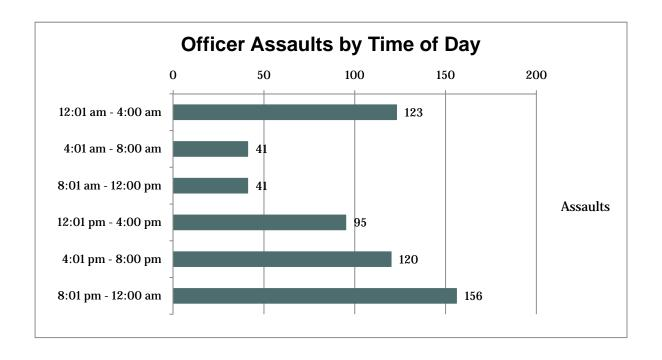
As of October 31, 2010 there were 4,910 sworn law enforcement officers in Utah. Female officers made up 7.9% with male officers making up 92.1% of the sworn law enforcement officers employed full-time in Utah.

| Type of Assignment             |          |
|--------------------------------|----------|
| Assignment                     | Assaults |
| Two Officer Vehicle            | 8        |
|                                |          |
| One Officer Vehicle – Alone    | 72       |
| One Officer Vehicle – Assisted | 424      |
|                                |          |
| Special Assignment – Alone     | 13       |
| Special Assignment – Assisted  | 19       |
|                                |          |
| Other – Alone                  | 6        |
| Other – Assisted               | 34       |
| TOTAL                          | 576      |

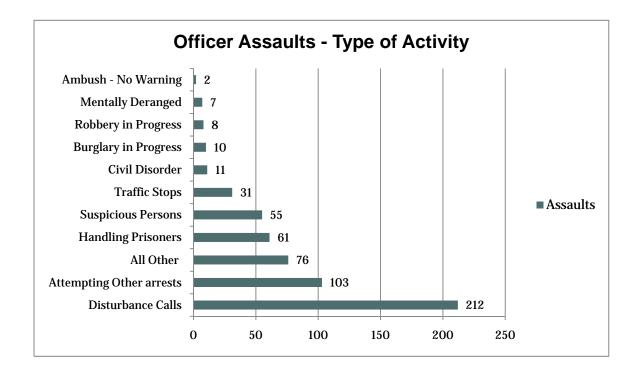
| Assaults with Injury |     |         |  |  |  |  |
|----------------------|-----|---------|--|--|--|--|
| With Injury          | 46  | 7.99%   |  |  |  |  |
| Without Injury       | 530 | 92.01%  |  |  |  |  |
| TOTAL                | 576 | 100.00% |  |  |  |  |

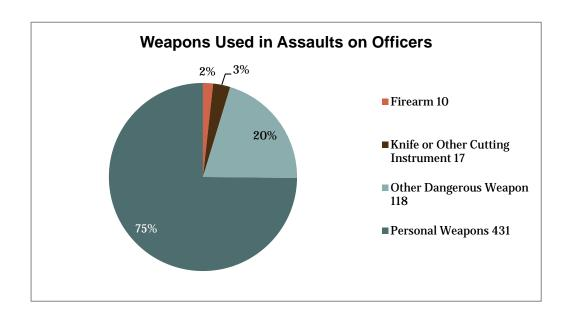
| Assaults on Officers Cleared - 2010 |        |  |  |  |  |  |
|-------------------------------------|--------|--|--|--|--|--|
| Offenses                            | 576    |  |  |  |  |  |
| Cleared                             | 509    |  |  |  |  |  |
| Clearance Rate                      | 88.37% |  |  |  |  |  |
| NOTE A "                            | 0040   |  |  |  |  |  |

NOTE: An offense cleared in 2010 may have occurred in a previous year.



#### Officers Assaulted





NOTE: Personal weapons consist of hands, feet, teeth, etc.

Because of law enforcement's varying service requirements and functions as well as the diverse demographic traits and characteristics of jurisdictions, use caution when drawing comparisons between agency staffing levels based upon police employment data from the Uniform Crime Reporting (UCR) Program. It must be remembered that the totals given for sworn officers for any particular agency reflect not only the patrol officers on the street but also officers assigned to various other duties such as those in administrative and investigative positions as well as those assigned to special teams.

#### **Data Collection:**

- Each year, law enforcement agencies in Utah report the total number of sworn law enforcement officers and civilians in their agency as of October 31 to the UCR Program.
- The UCR Program defines law enforcement officers as full-time, sworn personnel that possess full arrest powers, and carry a weapon. Their primary duties include responding to routine calls for police service, emergency situations, or crime scenes; performing routine patrol; rendering emergency services, enforcing criminal laws and traffic regulations; and investigating violations of criminal laws and traffic accidents. These employees' salaries are paid from law enforcement funds. In addition, correctional officers and police cadets are included in the officer counts only if they are sworn and possess full arrest powers.
- Civilian counts are inclusive of all full-time employees of the agency, i.e., dispatchers, clerks, and meter attendants. These employees' salaries are paid from law enforcement funds.
   Furthermore, correctional officers or jailers that have no police or arrest powers outside the jail are counted as civilians as long as their salaries are paid from the funds of the law enforcement agency.

#### Overview:

- In 2010, sworn officers accounted for 69.8% of all law enforcement personnel in Utah.
- The rate of full-time law enforcement employees (civilian and sworn) per 1,000 inhabitants in Utah for 2010 was 2.54; the rate of sworn officers was 1.78 per 1,000. The UCR Program computes these rates by taking the number of employees, dividing by the population of agency's jurisdiction, and multiplying by 1,000.
- Female employees accounted for 58.8% of all full-time civilian law enforcement employees in 2010.
- Males accounted for 92.1% of all full-time sworn law enforcement officers in 2010.

|                                    |            | Full Time              |                        |                             |       |
|------------------------------------|------------|------------------------|------------------------|-----------------------------|-------|
| AGENCY                             | Population | Employees<br>per 1,000 | Total Full Time<br>LEO | Total Full Time<br>Civilian | TOTAL |
| Beaver County Sheriff              | 5,722      | 13.63                  | 23                     | 55                          | 78    |
| Minersville PD                     | 907        | 1.10                   | 1                      | 0                           | 1     |
| TOTAL BEAVER COUNTY                | 6,629      | 11.92                  | 24                     | 55                          | 79    |
| Box Elder County Sheriff           | 15,058     | 5.58                   | 74                     | 10                          | 84    |
| Brigham City PD                    | 17,899     | 1.56                   | 24                     | 4                           | 28    |
| Garland PD                         | 2,400      | 1.67                   | 4                      | 0                           | 4     |
| Mantua PD                          | 687        | 1.46                   | 1                      | 0                           | 1     |
| Perry PD                           | 4,512      | 1.11                   | 5                      | 0                           | 5     |
| Tremonton PD                       | 7,647      | 1.44                   | 10                     | 1                           | 11    |
| Willard PD                         | 1,772      | 1.13                   | 2                      | 0                           | 2     |
| TOTAL BOX ELDER COUNTY             | 49,975     | 2.70                   | 120                    | 15                          | 135   |
| Cache County Sheriff               | 42,885     | 3.45                   | 113                    | 35                          | 148   |
| Cache Rich Drug Task Force         | 0          | 0.10                   | 0                      | 0                           | 0     |
| Logan PD                           | 48,174     | 1.95                   | 61                     | 33                          | 94    |
| North Park PD                      | 12,102     | 0.83                   | 9                      | 1                           | 10    |
| Smithfield PD                      | 9,495      | 0.95                   | 8                      | 1                           | 9     |
| Utah State University PD           | 0          | 0.00                   | 11                     | 6                           | 17    |
| TOTAL CACHE COUNTY                 | 112,656    | 2.47                   | 202                    | 76                          | 278   |
|                                    |            |                        |                        |                             |       |
| Carbon County Sheriff              | 7,510      | 6.13                   | 39                     | 7                           | 46    |
| College of Eastern Utah PD         | 0          |                        | 1                      | 0                           | 1     |
| East Carbon PD                     | 1,301      | 3.07                   | 4                      | 0                           | 4     |
| Helper PD                          | 2,201      | 2.73                   | 6                      | 0                           | 6     |
| Price PD                           | 8,715      | 2.29                   | 17                     | 3                           | 20    |
| Wellington PD                      | 1,676      | 1.79                   | 3                      | 0                           | 3     |
| TOTAL CARBON COUNTY                | 21,403     | 3.74                   | 70                     | 10                          | 80    |
| DAGGETT COUNTY SHERIFF'S OFFICE    | 1,059      | 21.72                  | 8                      | 15                          | 23    |
| Davis County Sheriff               | 24,367     | 14.53                  | 142                    | 212                         | 354   |
| Bountiful PD                       | 42,552     | 1.20                   | 36                     | 15                          | 51    |
| Centerville PD                     | 15,335     | 1.30                   | 17                     | 3                           | 20    |
| Clearfield PD                      | 30,112     | 1.39                   | 29                     | 13                          | 42    |
| Clinton PD                         | 20,426     | 0.83                   | 16                     | 1                           | 17    |
| Davis Metro Narcotics Strike Force | 0          |                        | 0                      | 1                           | 1     |
| Farmington PD                      | 18,275     | 0.88                   | 13                     | 3                           | 16    |
| Kaysville PD                       | 27,300     | 0.81                   | 20                     | 2                           | 22    |
| Layton PD                          | 67,311     | 1.56                   | 76                     | 29                          | 105   |
| North Salt Lake PD                 | 16,322     | 1.10                   | 16                     | 2                           | 18    |
| Sunset PD                          | 5,122      | 1.56                   | 8                      | 0                           | 8     |
| Syracuse PD                        | 24,331     | 0.86                   | 19                     | 2                           | 21    |
| West Bountiful PD                  | 5,265      | 1.90                   | 9                      | 1                           | 10    |
| Woods Cross PD                     | 9,761      | 1.43                   | 12                     | 2                           | 14    |
| TOTAL DAVIS COUNTY                 | 306,479    | 2.28                   | 413                    | 286                         | 699   |
| Duchesne County Sheriff            | 12,561     | 4.14                   | 22                     | 30                          | 52    |
| Roosevelt PD                       | 6,046      | 2.15                   | 11                     | 2                           | 13    |
|                                    |            |                        |                        |                             |       |
| TOTAL DUCHESNE COUNTY              | 18,607     | 3.49                   | 33                     | 32                          | 65    |

| GARFIELD CO SHERIFF'S OFFICE 5.172 5.22 7 20 2 Grand County Sheriff 4.179 12.68 38 15 5 Moab PD 5.046 3.57 13 5 5 1  TOTAL GRAND COUNTY 9.225 7.70 51 20 7  Iron County Sheriff 8.630 9.04 39 39 7 Brian Head Marshal 83 60.24 5 0 0 Enach PD 5.803 0.69 3 1 1 Parowan PD 5.803 0.69 3 1 1 Parowan PD 2.790 1.43 4 0 0 Southen Utah University PD 0 5.803 0.69 3 1 1  Juab County Sheriff 46.653 2.99 90 48 137  Juab County Sheriff 4.867 4.32 9 12 2 Nephi PD 5.389 1.86 8 2 1 1  TOTAL IRON COUNTY 10,246 3.03 17 14 3  Kane County Sheriff 2.338 12.63 15 15 36 88 Water Marshal 475 2.11 1 0 0  Kanab PD 4.312 1.86 6 2 2  TOTAL IRON COUNTY 7.125 5.47 22 17 3  MILLARD COUNTY SHERIFF'S OFFICE 1.556 1.93 3 0  MILLARD | AGENCY                          | Population | Full Time<br>Employees<br>per 1,000 | Total Full Time<br>LEO | Total Full Time<br>Civilian | TOTAL |
|---|---------------------------------|------------|-------------------------------------|------------------------|-----------------------------|-------|
| Carand County Sheriff   | EMERY COUNTY SHERIFF'S OFFICE   | 10,976     | 3.83                                | 33                     | 9                           | 42    |
| Moab PD   | GARFIELD CO SHERIFF'S OFFICE    | 5,172      | 5.22                                | 7                      | 20                          | 27    |
| TOTAL GRAND COUNTY  | Grand County Sheriff            | 4,179      | 12.68                               | 38                     | 15                          | 53    |
| Recounty Sheriff  | Moab PD                         | 5,046      | 3.57                                | 13                     | 5                           | 18    |
| Brian Head Marshal  | TOTAL GRAND COUNTY              | 9,225      | 7.70                                | 51                     | 20                          | 71    |
| Brian Head Marshal  | Iron County Sheriff             | 8 630      | 9 04                                | 39                     | 39                          | 78    |
| Cedar City PD   |                                 | ,          |                                     |                        |                             | 5     |
| Enoch PD  |                                 |            |                                     |                        |                             | 41    |
| Parowan PD   2,790  | ·                               |            |                                     | 3                      | 1                           | 4     |
| Description   | Parowan PD                      |            | 1.43                                | 4                      | 0                           | 4     |
| Nephi PD  | Southern Utah University PD     | 0          |                                     | 5                      | 1                           | 6     |
| Nephi PD  | TOTAL IRON COUNTY               | 46,163     | 2.99                                | 90                     | 48                          | 138   |
| Nephi PD  | luch County Shoriff             | 4 9E7      | 4 22                                | 0                      | 12                          | 21    |
| TOTAL JUAB COUNTY   |                                 |            |                                     |                        |                             | 10    |
| Rane County Sheriff   2,338   12.83   15   15   3   |                                 |            |                                     |                        |                             | 31    |
| Big Water Marshal   | TOTAL GOAD GOOK! I              | 10,240     | 3.03                                | 17                     | 17                          | 31    |
| Millard County   Mill  | Kane County Sheriff             | ,          |                                     | 15                     | 15                          | 30    |
| TOTAL KANE COUNTY   T,125   5.47   22   17   3   MILLARD COUNTY SHERIFF'S OFFICE   12,503   3.76   24   23   4   23   4   4   4   6   1   1   2   1   1   2   1   1   2   1   1   |                                 |            |                                     |                        |                             | 1     |
| MILLARD COUNTY SHERIFF'S OFFICE         12,503         3.76         24         23         4           MORGAN COUNTY SHERIFF'S OFFICE         9,469         1.37         11         2         1           PIUTE COUNTY SHERIFF'S OFFICE         1,556         1.93         3         0           RICH COUNTY SHERIFF'S OFFICE         2,264         4.42         4         6         1           Unified PD of Greater Salt Lake         231,477         1.88         305         130         43           Alta Marshal         383         20.89         4         4         4           Bluffdale PD         7,598         0.66         5         0         0           Cottonwood Heights PD         33,433         1.20         34         6         4           Draper PD         42,274         0.97         34         7         4         4           Granite School Dist PD         0         15         19         3         19         3         4         7         4         4         4         7         4         4         4         6         4         4         7         15         19         3         1         13         4         6   |                                 |            |                                     |                        |                             | 8     |
| MORGAN COUNTY SHERIFF'S OFFICE         9,469         1.37         11         2         1           PIUTE COUNTY SHERIFF'S OFFICE         1,556         1.93         3         0           RICH COUNTY SHERIFF'S OFFICE         2,264         4.42         4         6         1           Unified PD of Greater Salt Lake         231,477         1.88         305         130         43           Alta Marshal         383         20.89         4         4         4           Bluffdale PD         7,598         0.66         5         0           Cottonwood Heights PD         33,433         1.20         34         6         4           Draper PD         42,274         0.97         34         7         4           Granite School Dist PD         0         15         19         3           Midvale PD         27,964         2.04         47         10         5           Murray PD         46,746         2.01         79         15         9           Salt Lake City PD         186,440         3.11         426         153         57           Sandy PD         87,461         1.69         112         36         14           South Salt  | TOTAL KANE COUNTY               | 7,125      | 5.47                                | 22                     | 17                          | 39    |
| PIUTE COUNTY SHERIFF'S OFFICE         1,556         1.93         3         0           RICH COUNTY SHERIFF'S OFFICE         2,264         4.42         4         6         1           Unified PD of Greater Salt Lake         231,477         1.88         305         130         43           Alta Marshal         383         20.89         4         4         4           Bluffdale PD         7,598         0.66         5         0           Cottonwood Heights PD         33,433         1.20         34         6         4           Draper PD         42,274         0.97         34         7         4           Granite School Dist PD         0         15         19         3           Midvale PD         27,964         2.04         47         10         5           Murray PD         46,746         2.01         79         15         9           Salt Lake City PD         186,440         3.11         426         153         57           Sandy PD         87,461         1.69         112         36         14           South Jordan PD         50,418         1.13         49         8         5           South Salt Lake PD  | MILLARD COUNTY SHERIFF'S OFFICE | 12,503     | 3.76                                | 24                     | 23                          | 47    |
| RICH COUNTY SHERIFF'S OFFICE         2,264         4.42         4         6         1           Unified PD of Greater Salt Lake         231,477         1.88         305         130         43           Alta Marshal         383         20.89         4         4         4           Bluffdale PD         7,598         0.66         5         0           Cottonwood Heights PD         33,433         1.20         34         6         4           Draper PD         42,274         0.97         34         7         4           Granite School Dist PD         0         15         19         3           Midvale PD         27,964         2.04         47         10         5           Murray PD         46,746         2.01         79         15         9           Salt Lake City PD         186,440         3.11         426         153         57           Sandy PD         87,461         1.69         112         36         14           South Jordan PD         50,418         1.13         49         8         5           South Salt Lake PD         23,617         3.05         62         10         7           Taylorsville P  | MORGAN COUNTY SHERIFF'S OFFICE  | 9,469      | 1.37                                | 11                     | 2                           | 13    |
| Unified PD of Greater Salt Lake         231,477         1.88         305         130         43           Alta Marshal         383         20.89         4         4           Bluffdale PD         7,598         0.66         5         0           Cottonwood Heights PD         33,433         1.20         34         6         4           Draper PD         42,274         0.97         34         7         4           Granite School Dist PD         0         15         19         3           Midvale PD         27,964         2.04         47         10         5           Murray PD         46,746         2.01         79         15         9           Salt Lake City PD         186,440         3.11         426         153         57           Sandy PD         87,461         1.69         112         36         14           South Jordan PD         50,418         1.13         49         8         5           South Salt Lake PD         23,617         3.05         62         10         7           Taylorsville PD         58,652         1.09         59         5         6           U of U PD         0 <t< th=""><th>PIUTE COUNTY SHERIFF'S OFFICE</th><th>1,556</th><th>1.93</th><th>3</th><th>0</th><th>3</th></t<>   | PIUTE COUNTY SHERIFF'S OFFICE   | 1,556      | 1.93                                | 3                      | 0                           | 3     |
| Alta Marshal       383       20.89       4       4         Bluffdale PD       7,598       0.66       5       0         Cottonwood Heights PD       33,433       1.20       34       6       4         Draper PD       42,274       0.97       34       7       4         Granite School Dist PD       0       15       19       3         Midvale PD       27,964       2.04       47       10       5         Murray PD       46,746       2.01       79       15       9         Salt Lake City PD       186,440       3.11       426       153       57         Sandy PD       87,461       1.69       112       36       14         South Jordan PD       50,418       1.13       49       8       5         South Salt Lake PD       23,617       3.05       62       10       7         Taylorsville PD       0       31       61       9         U of U PD       0       31       61       9         West Jordan PD       103,712       1.34       98       41       13  | RICH COUNTY SHERIFF'S OFFICE    | 2,264      | 4.42                                | 4                      | 6                           | 10    |
| Alta Marshal       383       20.89       4       4         Bluffdale PD       7,598       0.66       5       0         Cottonwood Heights PD       33,433       1.20       34       6       4         Draper PD       42,274       0.97       34       7       4         Granite School Dist PD       0       15       19       3         Midvale PD       27,964       2.04       47       10       5         Murray PD       46,746       2.01       79       15       9         Salt Lake City PD       186,440       3.11       426       153       57         Sandy PD       87,461       1.69       112       36       14         South Jordan PD       50,418       1.13       49       8       5         South Salt Lake PD       23,617       3.05       62       10       7         Taylorsville PD       0       31       61       9         U of U PD       0       34       2       3         West Jordan PD       103,712       1.34       98       41       13   | Unified PD of Greater Salt Lake | 231,477    | 1.88                                | 305                    | 130                         | 435   |
| Cottonwood Heights PD         33,433         1.20         34         6         4           Draper PD         42,274         0.97         34         7         4           Granite School Dist PD         0         15         19         3           Midvale PD         27,964         2.04         47         10         5           Murray PD         46,746         2.01         79         15         9           Salt Lake City PD         186,440         3.11         426         153         57           Sandy PD         87,461         1.69         112         36         14           South Jordan PD         50,418         1.13         49         8         5           South Salt Lake PD         23,617         3.05         62         10         7           Taylorsville PD         58,652         1.09         59         5         6           U of U PD         0         31         61         9           UTA PD         0         34         2         3           West Jordan PD         103,712         1.34         98         41         13  | Alta Marshal                    | 383        | 20.89                               | 4                      | 4                           | 8     |
| Draper PD         42,274         0.97         34         7         4           Granite School Dist PD         0         15         19         3           Midvale PD         27,964         2.04         47         10         5           Murray PD         46,746         2.01         79         15         9           Salt Lake City PD         186,440         3.11         426         153         57           Sandy PD         87,461         1.69         112         36         14           South Jordan PD         50,418         1.13         49         8         5           South Salt Lake PD         23,617         3.05         62         10         7           Taylorsville PD         58,652         1.09         59         5         6           U of U PD         0         31         61         9           UTA PD         0         34         2         3           West Jordan PD         103,712         1.34         98         41         13   | Bluffdale PD                    | 7,598      | 0.66                                | 5                      | 0                           | 5     |
| Granite School Dist PD         0         15         19         3           Midvale PD         27,964         2.04         47         10         5           Murray PD         46,746         2.01         79         15         9           Salt Lake City PD         186,440         3.11         426         153         57           Sandy PD         87,461         1.69         112         36         14           South Jordan PD         50,418         1.13         49         8         5           South Salt Lake PD         23,617         3.05         62         10         7           Taylorsville PD         58,652         1.09         59         5         6           U of U PD         0         31         61         9           UTA PD         0         34         2         3           West Jordan PD         103,712         1.34         98         41         13  | Cottonwood Heights PD           | 33,433     | 1.20                                | 34                     | 6                           | 40    |
| Midvale PD       27,964       2.04       47       10       5         Murray PD       46,746       2.01       79       15       9         Salt Lake City PD       186,440       3.11       426       153       57         Sandy PD       87,461       1.69       112       36       14         South Jordan PD       50,418       1.13       49       8       5         South Salt Lake PD       23,617       3.05       62       10       7         Taylorsville PD       58,652       1.09       59       5       6         U of U PD       0       31       61       9         UTA PD       0       34       2       3         West Jordan PD       103,712       1.34       98       41       13   | Draper PD                       | 42,274     | 0.97                                | 34                     | 7                           | 41    |
| Murray PD         46,746         2.01         79         15         9           Salt Lake City PD         186,440         3.11         426         153         57           Sandy PD         87,461         1.69         112         36         14           South Jordan PD         50,418         1.13         49         8         5           South Salt Lake PD         23,617         3.05         62         10         7           Taylorsville PD         58,652         1.09         59         5         6           U of U PD         0         31         61         9           UTA PD         0         34         2         3           West Jordan PD         103,712         1.34         98         41         13  | Granite School Dist PD          | 0          |                                     | 15                     | 19                          | 34    |
| Salt Lake City PD       186,440       3.11       426       153       57         Sandy PD       87,461       1.69       112       36       14         South Jordan PD       50,418       1.13       49       8       5         South Salt Lake PD       23,617       3.05       62       10       7         Taylorsville PD       58,652       1.09       59       5       6         U of U PD       0       31       61       9         UTA PD       0       34       2       3         West Jordan PD       103,712       1.34       98       41       13  | Midvale PD                      | 27,964     | 2.04                                | 47                     | 10                          | 57    |
| Sandy PD       87,461       1.69       112       36       14         South Jordan PD       50,418       1.13       49       8       5         South Salt Lake PD       23,617       3.05       62       10       7         Taylorsville PD       58,652       1.09       59       5       6         U of U PD       0       31       61       9         UTA PD       0       34       2       3         West Jordan PD       103,712       1.34       98       41       13  | Murray PD                       | 46,746     | 2.01                                | 79                     | 15                          | 94    |
| South Jordan PD         50,418         1.13         49         8         5           South Salt Lake PD         23,617         3.05         62         10         7           Taylorsville PD         58,652         1.09         59         5         6           U of U PD         0         31         61         9           UTA PD         0         34         2         3           West Jordan PD         103,712         1.34         98         41         13   | Salt Lake City PD               | 186,440    | 3.11                                |                        |                             | 579   |
| South Salt Lake PD     23,617     3.05     62     10     7       Taylorsville PD     58,652     1.09     59     5     6       U of U PD     0     31     61     9       UTA PD     0     34     2     3       West Jordan PD     103,712     1.34     98     41     13  | •                               |            |                                     |                        |                             | 148   |
| Taylorsville PD       58,652       1.09       59       5       6         U of U PD       0       31       61       9         UTA PD       0       34       2       3         West Jordan PD       103,712       1.34       98       41       13   |                                 |            |                                     |                        |                             | 57    |
| U of U PD     0     31     61     9       UTA PD     0     34     2     3       West Jordan PD     103,712     1.34     98     41     13  |                                 |            |                                     |                        |                             | 72    |
| UTA PD         0         34         2         3           West Jordan PD         103,712         1.34         98         41         13  |                                 |            | 1.09                                |                        |                             | 64    |
| West Jordan PD         103,712         1.34         98         41         13  |                                 |            |                                     |                        |                             | 92    |
|   |                                 |            | 4.04                                |                        |                             | 36    |
| . VEGLY GUEV GUVEL   179.400   179   190   47   73  |                                 |            |                                     |                        |                             | 232   |
|   |                                 |            |                                     |                        |                             | 2,133 |

| AGENCY                  | Population | Full Time<br>Employees<br>per 1,000 | Total Full Time<br>LEO | Total Full Time<br>Civilian | TOTAL |
|-------------------------|------------|-------------------------------------|------------------------|-----------------------------|-------|
| San Juan County Sheriff | 9,399      | 4.04                                | 28                     | 10                          | 38    |
| Blanding PD             | 3,375      | 1.78                                | 5                      | 1                           | 6     |
| Monticello PD           | 1,972      | 1.52                                | 3                      | 0                           | 3     |
| TOTAL SAN JUAN COUNTY   | 14,746     | 3.19                                | 36                     | 11                          | 47    |
| Sanpete County Sheriff  | 9,046      | 6.08                                | 39                     | 16                          | 55    |
| Centerfield PD          | 1,367      | 0.73                                | 1                      | 0                           | 1     |
| Ephraim PD              | 6,135      | 0.81                                | 5                      | 0                           | 5     |
| Fairview PD             | 1,247      | 0.80                                | 1                      | 0                           | 1     |
| Fountain Green PD       | 1,071      | 0.93                                | 1                      | 0                           | 1     |
| Gunnison PD             | 3,285      | 0.91                                | 3                      | 0                           | 3     |
| Moroni PD               | 1,423      | 1.41                                | 2                      | 0                           | 2     |
| Mt. Pleasant PD         | 3,260      | 1.23                                | 4                      | 0                           | 4     |
| Snow College PD         | 0          |                                     | 2                      | 0                           | 2     |
| Spring City PD          | 988        | 0.00                                | 0                      | 0                           | 0     |
| TOTAL SANPETE COUNTY    | 27,822     | 2.66                                | 58                     | 16                          | 74    |
| Sevier County Sheriff   | 10,762     | 6.04                                | 53                     | 12                          | 65    |
| Richfield PD            | 7,551      | 1.72                                | 11                     | 2                           | 13    |
| Salina PD               | 2,489      | 2.01                                | 4                      | 1                           | 5     |
| TOTAL SEVIER COUNTY     | 20,802     | 3.99                                | 68                     | 15                          | 83    |
| Summit County Sheriff   | 26,955     | 3.93                                | 77                     | 29                          | 106   |
| Kamas PD                | 1,811      | 1.10                                | 2                      | 0                           | 2     |
| Park City PD            | 7,558      | 5.42                                | 30                     | 11                          | 41    |
| TOTAL SUMMIT COUNTY     | 36,324     | 4.10                                | 109                    | 40                          | 149   |
| Tooele County Sheriff   | 17,104     | 6.14                                | 35                     | 70                          | 105   |
| Grantsville PD          | 8,893      | 1.46                                | 10                     | 3                           | 13    |
| Stockton PD             | 616        | 1.62                                | 1                      | 0                           | 1     |
| Tooele PD               | 31,605     | 1.14                                | 32                     | 4                           | 36    |
| TOTAL TOOELE COUNTY     | 58,218     | 2.66                                | 78                     | 77                          | 155   |
| Uintah County Sheriff   | 21,744     | 3.13                                | 21                     | 47                          | 68    |
| Naples PD               | 1,755      | 3.99                                | 6                      | 1                           | 7     |
| Vernal PD               | 9,089      | 2.64                                | 21                     | 3                           | 24    |
| TOTAL UINTAH COUNTY     | 32,588     | 3.04                                | 48                     | 51                          | 99    |

|                                     |            | Full Time              | Total Full Time        | Total Full Time             |       |
|-------------------------------------|------------|------------------------|------------------------|-----------------------------|-------|
| AGENCY                              | Population | Employees<br>per 1,000 | Total Full Time<br>LEO | Total Full Time<br>Civilian | TOTAL |
| Utah County Sheriff                 | 38,493     | 9.33                   | 144                    | 215                         | 359   |
| American Fork/Cedar Hills PD        | 36,059     | 1.08                   | 32                     | 7                           | 39    |
| BYU PD                              | 0          |                        | 27                     | 11                          | 38    |
| Lehi PD                             | 47,407     | 0.86                   | 37                     | 4                           | 41    |
| Lindon PD                           | 10,070     | 1.49                   | 14                     | 1                           | 15    |
| Lone Peak PD                        | 25,078     | 0.80                   | 18                     | 2                           | 20    |
| Mapleton PD                         | 7,979      | 1.13                   | 8                      | 1                           | 9     |
| Orem DPS                            | 88,328     | 1.38                   | 88                     | 34                          | 122   |
| Payson PD                           | 18,294     | 1.04                   | 17                     | 2                           | 19    |
| Pleasant Grove PD                   | 33,509     | 0.98                   | 25                     | 8                           | 33    |
| Provo PD                            | 112,488    | 1.24                   | 91                     | 49                          | 140   |
| Salem PD                            | 6,423      | 1.56                   | 9                      | 1                           | 10    |
| Santaquin/Genola PD                 | 10,498     | 0.95                   | 10                     | 0                           | 10    |
| Saratoga Springs PD                 | 17,781     | 1.24                   | 18                     | 4                           | 22    |
| Spanish Fork PD                     | 34,691     | 0.92                   | 29                     | 3                           | 32    |
| Springville PD                      | 29,466     | 1.29                   | 27                     | 11                          | 38    |
| Utah County Major Crimes Task Force | 0          |                        | 0                      | 1                           | 1     |
| Utah County Prosecutor-Inv Div      | 0          |                        | 5                      | 2                           | 7     |
| Utah Valley University PD           | 0          |                        | 8                      | 2                           | 10    |
| TOTAL UTAH COUNTY                   | 516,564    | 1.87                   | 607                    | 358                         | 965   |
| Wasatch County Sheriff              | 12,168     | 3.78                   | 38                     | 8                           | 46    |
| Heber City PD                       | 11,362     | 1.14                   | 11                     | 2                           | 13    |
| TOTAL WASATCH COUNTY                | 23,530     | 2.51                   | 49                     | 10                          | 59    |
| Washington County Sheriff           | 11,818     | 12.86                  | 43                     | 109                         | 152   |
| Dixie College PD                    | 0          |                        | 5                      | 0                           | 5     |
| Hildale PD                          | 2,726      | 4.04                   | 7                      | 4                           | 11    |
| Hurricane PD                        | 13,748     | 1.45                   | 18                     | 2                           | 20    |
| Ivins City Public Safety Department | 6,753      | 1.78                   | 10                     | 2                           | 12    |
| LaVerkin PD                         | 4,060      | 0.99                   | 4                      | 0                           | 4     |
| Leeds PD                            | 820        | 0.00                   | 0                      | 0                           | 0     |
| Santa Clara PD                      | 6,003      | 1.67                   | 9                      | 1                           | 10    |
| Springdale PD                       | 529        | 7.56                   | 3                      | 1                           | 4     |
| St George PD                        | 72,897     | 1.93                   | 102                    | 39                          | 141   |
| Washington City PD                  | 18,761     | 1.23                   | 19                     | 4                           | 23    |
| TOTAL WASHINGTON COUNTY             | 138,115    | 2.77                   | 220                    | 162                         | 382   |

| AGENCY                    | Population | Full Time<br>Employees<br>per 1,000 | Total Full Time<br>LEO | Total Full Time<br>Civilian | TOTAL    |
|---------------------------|------------|-------------------------------------|------------------------|-----------------------------|----------|
| WAYNE COUNTY SHERIFF      | 2,778      | 2.16                                | 5                      | 1                           | 6        |
| Weber County Sheriff      | 55,666     | 1.65                                | 90                     | 2                           | 92       |
| Harrisville PD            | 5,567      | 1.80                                | 9                      | 1                           | 10       |
| North Ogden PD            | 17,357     | 1.15                                | 17                     | 3                           | 20       |
| Ogden PD                  | 82,825     | 1.96                                | 131                    | 31                          | 162      |
| Pleasant View PD          | 7,979      | 1.13                                | 8                      | 1                           | 9        |
| Riverdale PD              | 8,426      | 2.61                                | 18                     | 4                           | 22<br>47 |
| Roy PD                    | 36,884     | 1.27                                | 40                     | 7                           |          |
| South Ogden PD            | 16,532     | 1.63                                | 23                     | 4                           | 27       |
| Weber State University PD | 0          |                                     | 9                      | 1                           | 10       |
| TOTAL WEBER COUNTY        | 231,236    | 231,236 1.73 345 54                 |                        | 399                         |          |
| Highway Patrol            | 0          |                                     | 423                    | 121                         | 544      |
| Parks & Recreation        | 0          |                                     | 75                     | 1                           | 76       |
| Wildlife Resources        | 0          |                                     | 73                     | 9                           | 82       |
| STATE AGENCY TOTAL        | 0          |                                     | 571                    | 131                         | 702      |
| STATE TOTAL               | 2,763,885  | 2.54                                | 4,910                  | 2,123                       | 7,033    |

Full-time Law Enforcement Officers – All full-time sworn law enforcement officers who were on the department's payroll as of October 31, 2010 and who work a full-time workweek. This includes the Chief, Sheriff, Commissioner, Superintendent or other sworn department head. This does not include special officers, merchant police or others who are not paid from law enforcement funds.

Full-time Civilian Employees – All full-time civilian employees who were on the department's payroll as of October 31, 2010 and who worked a normal full-time workweek. This includes clerks, records personnel, mechanics, etc. who do not have police powers. It does not include school crossing guards or employees not paid from law enforcement funds.

## **Local Agency Overview**

Data for the Local Agency Overview is compiled from information that the local agencies submit to BCI. Refer to the Glossary section for definitions of the offenses listed below. Offenses are defined according to the FBI Uniform Crime Reporting definitions, which may vary from the state crime statutes.

| Agency                      | Population | Homicide | Rape             | Robbery | Aggravated<br>Assault | Burglary | Larceny | Motor Vehicle<br>Theft | Arson | Total Crime<br>Index | Crime Rate<br>per 1,000 |
|-----------------------------|------------|----------|------------------|---------|-----------------------|----------|---------|------------------------|-------|----------------------|-------------------------|
| Beaver County Sheriff       | 5,722      | 0        | 2                | 0       | 2                     | 7        | 24      | 1                      | 0     | 36                   | 6.29                    |
| Minersville PD              | 907        |          |                  |         | No Data               | Received |         |                        |       |                      |                         |
| TOTAL BEAVER COUNTY         | 6,629      | 0        | 2                | 0       | 2                     | 7        | 24      | 1                      | 0     | 36                   | 5.43                    |
|                             |            |          |                  |         | ı                     | 1        |         |                        |       | 1                    |                         |
| Box Elder County Sheriff    | 15,058     | 0        | 3                | 0       | 7                     | 36       | 142     | 6                      | 0     | 194                  | 12.88                   |
| Brigham City PD             | 17,899     | 0        | 10               | 3       | 24                    | 54       | 349     | 24                     | 0     | 464                  | 25.92                   |
| Garland PD                  | 2,400      |          | No Data Received |         |                       |          |         |                        |       |                      |                         |
| Mantua PD                   | 687        |          | Ţ                |         | No Data               | Received |         |                        |       |                      |                         |
| Perry PD                    | 4,512      | 0        | 1                | 1       | 3                     | 16       | 44      | 2                      | 0     | 67                   | 14.85                   |
| Tremonton PD                | 7,647      | 0        | 2                | 0       | 7                     | 38       | 130     | 5                      | 0     | 182                  | 23.80                   |
| Willard PD                  | 1,772      |          |                  |         | No Data               | Received |         |                        |       |                      |                         |
| TOTAL BOX ELDER CO          | 49,975     | 0        | 16               | 4       | 41                    | 144      | 665     | 37                     | 0     | 907                  | 18.15                   |
|                             |            | 1        | T                |         | 1                     | Т        |         |                        |       | Т                    |                         |
| Cache County Sheriff        | 42,885     | 0        | 10               | 3       | 8                     | 61       | 314     | 13                     | 4     | 413                  | 9.63                    |
| Cache-Rich Drug Task Force* |            | 0        | 0                | 0       | 1                     | 3        | 2       | 0                      | 0     | 6                    |                         |
| Logan PD                    | 48,174     | 0        | 5                | 2       | 15                    | 116      | 505     | 18                     | 0     | 661                  | 13.72                   |
| North Park PD               | 12,102     | 0        | 9                | 0       | 10                    | 21       | 200     | 9                      | 0     | 249                  | 20.58                   |
| Smithfield PD               | 9,495      | 0        | 2                | 0       | 3                     | 15       | 43      | 1                      | 0     | 64                   | 6.74                    |
| Utah State University PD    |            | 0        | 1                | 0       | 1                     | 3        | 82      | 0                      | 0     | 87                   |                         |
| TOTAL CACHE COUNTY          | 112,656    | 0        | 27               | 5       | 38                    | 219      | 1,146   | 41                     | 4     | 1,480                | 13.14                   |
|                             |            |          |                  |         | ı                     | ı        |         |                        |       | ı                    |                         |
| Carbon County Sheriff       | 7,510      | 0        | 2                | 0       | 4                     | 45       | 84      | 1                      | 1     | 137                  | 18.24                   |
| College of Eastern Utah PD  |            | 0        | 0                | 0       | 0                     | 0        | 9       | 0                      | 0     | 9                    |                         |
| East Carbon PD              | 1,301      |          | Ţ                |         | No Data               | Received |         |                        |       |                      |                         |
| Helper PD                   | 2,201      | 0        | 0                | 0       | 1                     | 20       | 41      | 3                      | 1     | 66                   | 29.99                   |
| Price PD                    | 8,715      | 0        | 5                | 1       | 16                    | 79       | 286     | 2                      | 2     | 391                  | 44.87                   |
| Wellington PD               | 1,676      | 0        | 0                | 1       | 3                     | 7        | 24      | 0                      | 0     | 35                   | 20.88                   |
| TOTAL CARBON COUNTY         | 21,403     | 0        | 7                | 2       | 24                    | 151      | 444     | 6                      | 4     | 638                  | 29.81                   |
| DAGGETT CO SHERIFF          | 1.059      | 0        | 0                | 0       | 0                     | 16       | 12      | 1                      | 0     | 29                   | 27.38                   |

<sup>\*</sup>This agency covers both Cache and Rich counties. Crimes reported by this agency could have occurred in either one of the two counties.

| Agency                      | Population | Homicide | Rape | Robbery | Aggravated<br>Assault | Burglary | Larceny | Motor Vehicle<br>Theft | Arson | Total Crime<br>Index | Crime Rate<br>per 1,000 |
|-----------------------------|------------|----------|------|---------|-----------------------|----------|---------|------------------------|-------|----------------------|-------------------------|
| Davis County Sheriff        | 24,367     | 0        | 7    | 1       | 13                    | 62       | 207     | 16                     | 0     | 306                  | 12.56                   |
| Bountiful PD                | 42,552     | 1        | 29   | 12      | 19                    | 95       | 761     | 59                     | 1     | 977                  | 22.96                   |
| Centerville PD              | 15,335     | 0        | 2    | 1       | 5                     | 54       | 316     | 7                      | 0     | 385                  | 25.11                   |
| Clearfield PD               | 30,112     | 0        | 12   | 14      | 15                    | 122      | 683     | 24                     | 1     | 871                  | 28.93                   |
| Clinton PD                  | 20,426     | 0        | 7    | 3       | 11                    | 50       | 315     | 11                     | 1     | 398                  | 19.48                   |
| Farmington PD               | 18,275     | 0        | 1    | 1       | 3                     | 27       | 138     | 7                      | 0     | 177                  | 9.69                    |
| Kaysville PD                | 27,300     | 0        | 10   | 0       | 4                     | 94       | 357     | 15                     | 0     | 480                  | 17.58                   |
| Layton PD                   | 67,311     | 3        | 29   | 12      | 63                    | 338      | 1,872   | 53                     | 2     | 2,372                | 35.24                   |
| North Salt Lake PD          | 16,322     | 0        | 1    | 4       | 17                    | 61       | 356     | 41                     | 1     | 481                  | 29.47                   |
| Sunset PD                   | 5,122      | 0        | 1    | 1       | 1                     | 10       | 116     | 6                      | 0     | 135                  | 26.36                   |
| Syracuse PD                 | 24,331     | 0        | 5    | 0       | 11                    | 37       | 278     | 6                      | 0     | 337                  | 13.85                   |
| West Bountiful PD           | 5,265      | 0        | 4    | 1       | 3                     | 11       | 188     | 13                     | 0     | 220                  | 41.79                   |
| Woods Cross PD              | 9,761      | 0        | 4    | 1       | 3                     | 37       | 186     | 17                     | 1     | 249                  | 25.51                   |
| TOTAL DAVIS COUNTY          | 306,479    | 4        | 112  | 51      | 168                   | 998      | 5,773   | 275                    | 7     | 7,388                | 24.11                   |
|                             |            |          |      |         |                       |          |         |                        |       |                      |                         |
| Duchesne County Sheriff     | 12,561     | 0        | 1    | 1       | 13                    | 42       | 118     | 14                     | 1     | 190                  | 15.13                   |
| Roosevelt PD                | 6,046      | 0        | 3    | 0       | 10                    | 22       | 105     | 2                      | 0     | 142                  | 23.49                   |
| TOTAL DUCHESNE CO           | 18,607     | 0        | 4    | 1       | 23                    | 64       | 223     | 16                     | 1     | 332                  | 17.84                   |
| EMERY COUNTY SHERIFF        | 10,976     | 0        | 1    | 0       | 0                     | 26       | 60      | 1                      | 0     | 88                   | 8.02                    |
| GARFIELD CO SHERIFF         | 5,172      |          |      | ı       | No Data I             | Received |         |                        |       |                      |                         |
| Grand County Sheriff        | 4,179      | 0        | 0    | 0       | 2                     | 18       | 52      | 2                      | 0     | 74                   | 17.71                   |
| Moab PD                     | 5,046      | 1        | 4    | 2       | 13                    | 31       | 235     | 15                     | 0     | 301                  | 59.65                   |
| TOTAL GRAND COUNTY          | 9,225      | 1        | 4    | 2       | 15                    | 49       | 287     | 17                     | 0     | 375                  | 40.65                   |
|                             |            |          |      |         |                       |          |         |                        |       |                      |                         |
| Iron County Sheriff         | 8,630      | 0        | 4    | 1       | 19                    | 52       | 116     | 20                     | 5     | 217                  | 25.14                   |
| Brian Head Marshal          | 83         | 0        | 0    | 0       | 0                     | 3        | 23      | 0                      | 0     | 26                   | 313.25                  |
| Cedar City PD               | 28,857     | 2        | 14   | 5       | 24                    | 161      | 622     | 33                     | 3     | 864                  | 29.94                   |
| Enoch PD                    | 5,803      | 0        | 0    | 0       | 1                     | 15       | 29      | 0                      | 0     | 45                   | 7.75                    |
| Parowan PD                  | 2,790      |          |      |         | No Data               | Received |         |                        |       |                      |                         |
| Southern Utah University PD |            | 0        | 0    | 0       | 1                     | 7        | 31      | 0                      | 0     | 39                   |                         |
| TOTAL IRON COUNTY           | 46,163     | 2        | 18   | 6       | 45                    | 238      | 821     | 53                     | 8     | 1,191                | 25.80                   |
|                             | <u> </u>   | - I      | 1    |         |                       |          |         |                        |       |                      |                         |
| Juab County Sheriff         | 4,857      | 0        | 1    | 0       | 4                     | 13       | 56      | 9                      | 1     | 84                   | 17.29                   |
| Nephi PD                    | 5,389      | 0        | 1    | 0       | 1                     | 60       | 98      | 7                      | 0     | 167                  | 30.99                   |
| TOTAL JUAB COUNTY           | 10,246     | 0        | 2    | 0       | 5                     | 73       | 154     | 16                     | 1     | 251                  | 24.50                   |

| Agency                                  | Population             | Homicide | Rape   | Robbery | Aggravated<br>Assault | Burglary | Larceny         | Motor Vehicle<br>Theft | Arson         | Total Crime<br>Index | Crime Rate<br>per 1,000 |
|---|------------------------|----------|--------|---------|-----------------------|----------|-----------------|------------------------|---------------|----------------------|-------------------------|
| Kane County Sheriff*                    | 2,338                  | 0        | 0      | 0       | 1                     | 10       | 0               | 0                      | 0             | 11                   | 4.70                    |
| Big Water Marshals Office               | 475                    | 0        | 0      | 0       | 0                     | 0        | 1               | 0                      | 0             | 1                    | 2.11                    |
| Kanab PD*                               | 4,312                  | 0        | 0      | 1       | 0                     | 2        | 44              | 0                      | 0             | 47                   | 10.90                   |
| TOTAL KANE COUNTY                       | 7,125                  | 0        | 0      | 1       | 1                     | 12       | 45              | 0                      | 0             | 59                   | 8.28                    |
| MILLARD CO SHERIFF                      | 12,503                 | 1        | 1      | 0       | 14                    | 42       | 184             | 8                      | 1             | 251                  | 20.08                   |
| MORGAN CO SHERIFF                       | 9,469                  | 0        | 3      | 0       | 4                     | 13       | 45              | 3                      | 0             | 68                   | 7.18                    |
| PIUTE COUNTY SHERIFF                    | 1,556                  |          |        | ı       | No Data               | Received |                 |                        |               |                      |                         |
| RICH COUNTY SHERIFF                     | 2,264                  | 0        | 0      | 0       | 2                     | 17       | 29              | 0                      | 0             | 48                   | 21.20                   |
| Unified PD of Greater Salt Lake**       | 231,477                | 4        | 63     | 109     | 365                   | 1,528    | 5,317           | 642                    | 27            | 8,055                | 34.80                   |
| Alta Marshal                            | 383                    |          |        |         |                       | Received | 2,2             |                        |               | 5,555                |                         |
| Bluffdale PD***                         | 7,598                  | 0        | 0      | 2       | 1                     | 13       | 62              | 6                      | 1             | 85                   | 11.19                   |
| Cottonwood Heights PD                   | 33,433                 | 0        | 17     | 15      | 21                    | 239      | 718             | 42                     | 1             | 1,053                | 31.50                   |
| Draper PD                               | 42,274                 | 0        | 6      | 12      | 44                    | 166      | 583             | 48                     | 6             | 865                  | 20.46                   |
| Granite School District PD              |                        | 0        | 1      | 0       | 9                     | 23       | 127             | 2                      | 11            | 173                  |                         |
| Midvale PD                              | 27,964                 | 1        | 30     | 29      | 78                    | 366      | 1,193           | 135                    | 2             | 1,834                | 65.58                   |
| Murray PD                               | 46,746                 | 0        | 37     | 47      | 132                   | 494      | 2,429           | 158                    | 8             | 3,305                | 70.70                   |
| Salt Lake City PD                       | 186,440                | 8        | 111    | 359     | 769                   | 2,096    | 10,214          | 1,369                  | 52            | 14,978               | 80.34                   |
| Sandy PD                                | 87,461                 | 1        | 21     | 34      | 104                   | 532      | 2,146           | 131                    | 7             | 2,976                | 34.03                   |
| South Jordan PD                         | 50,418                 | 0        | 7      | 7       | 14                    | 212      | 807             | 32                     | 1             | 1,080                | 21.42                   |
| South Salt Lake PD                      | 23,617                 | 5        | 33     | 62      | 112                   | 237      | 1,186           | 226                    | 4             | 1,865                | 78.97                   |
| Taylorsville PD                         | 58,652                 | 2        | 24     | 66      | 129                   | 348      | 1,938           | 219                    | 10            | 2,736                | 46.65                   |
| University of Utah PD                   |                        | 0        | 0      | 1       | 7                     | 37       | 556             | 20                     | 0             | 621                  |                         |
| Utah Transit Authority DPS              |                        | 0        | 0      | 4       | 9                     | 1        | 1,445           | 10                     | 0             | 1,469                |                         |
| West Jordan PD                          | 103,712                | 1        | 39     | 54      | 165                   | 460      | 2,423           | 195                    | 15            | 3,352                | 32.32                   |
| West Valley PD                          | 129,480                | 6        | 74     | 131     | 390                   | 997      | 4,180           | 506                    | 13            | 6,297                | 48.63                   |
| TOTAL SALT LAKE CO                      | 1,029,655              | 28       | 463    | 932     | 2,349                 | 7,749    | 35,324          | 3,741                  | 158           | 50,744               | 49.28                   |
| Con Juan Court Charitt                  | 0.000                  |          | 2      |         | 4                     | 4.5      | 200             | 0                      |               | 47                   | F 00                    |
| San Juan County Sheriff                 | 9,399                  | 0        | 3      | 0       | 4                     | 15       | 22              | 3                      | 0             | 47                   | 5.00                    |
| Blanding PD  Monticello PD <sup>‡</sup> | 3,375                  | 0        | 1      | 0       | -1                    | 19<br>5  | 53              | 3                      | 0             | 79                   | 23.41                   |
| TOTAL SAN JUAN CO                       | 1,972<br><b>14,746</b> | 0        | 0<br>4 | 0       | 6                     | 39       | 19<br><b>94</b> | 0<br><b>6</b>          | 0<br><b>0</b> | 23<br>149            | 11.66<br><b>10.10</b>   |

 $<sup>^{\</sup>ast}$  This agency submitted five months of data

<sup>\*\*</sup> The Unified Police Department of Greater Salt Lake is the former Salt Lake County Sheriff's Office. Their jurisdiction includes the unincorporated area of Salt Lake County and the communities of Copperton Township, Herriman, Holladay, Kearns, Magna, Millcreek Township, and Riverton City.

<sup>\*\*\*</sup>Bluffdale PD was formerly with the Unified Police Department of Greater Salt Lake. After July 2010 Bluffdale PD began reporting statistics for their own jurisdiction.

<sup>&</sup>lt;sup>‡</sup> This agency had no aggravated assaults for the year 2010. An aggravated assault reported in a previous year was proven to be unfounded in 2010.

| Agency                     | Population | Homicide | Rape | Robbery | Aggravated<br>Assault | Burglary | Larceny | Motor Vehicle<br>Theft | Arson | Total Crime<br>Index | Crime Rate<br>per 1,000 |
|----------------------------|------------|----------|------|---------|-----------------------|----------|---------|------------------------|-------|----------------------|-------------------------|
| Sanpete County Sheriff     | 9,046      |          |      |         | No Data               | Received |         |                        |       |                      |                         |
| Centerfield PD             | 1,367      | 0        | 0    | 0       | 0                     | 1        | 4       | 0                      | 0     | 5                    | 3.66                    |
| Ephraim PD                 | 6,135      |          |      |         | No Data               | Received |         |                        |       |                      |                         |
| Fairview PD                | 1,247      | 0        | 0    | 0       | 1                     | 5        | 12      | 2                      | 0     | 20                   | 16.04                   |
| Fountain Green PD          | 1,071      |          |      |         | No Data               | Received |         |                        |       |                      |                         |
| Gunnison PD                | 3,285      |          |      |         | No Data               | Received |         |                        |       |                      |                         |
| Moroni PD                  | 1,423      | 0        | 2    | 0       | 0                     | 4        | 1       | 1                      | 0     | 8                    | 5.62                    |
| Mt. Pleasant PD*           | 3,260      | 0        | 0    | 0       | 3                     | 7        | 17      | 3                      | 0     | 30                   | 9.20                    |
| Snow College Public Safety |            |          |      |         | No Data               | Received |         |                        |       |                      |                         |
| Spring City PD             | 988        |          |      |         | No Data               | Received |         |                        |       |                      |                         |
| TOTAL SANPETE COUNTY       | 27,822     | 0        | 2    | 0       | 4                     | 17       | 34      | 6                      | 0     | 63                   | 2.26                    |
|                            |            |          |      |         |                       | Ι        |         |                        |       |                      |                         |
| Sevier County Sheriff      | 10,762     | 0        | 4    | 1       | 9                     | 47       | 100     | 4                      | 1     | 166                  | 15.42                   |
| Richfield PD               | 7,551      | 1        | 2    | 0       | 7                     | 30       | 236     | 6                      | 0     | 282                  | 37.35                   |
| Salina PD                  | 2,489      | 0        | 7    | 0       | 3                     | 24       | 63      | 4                      | 0     | 101                  | 40.58                   |
| TOTAL SEVIER COUNTY        | 20,802     | 1        | 13   | 1       | 19                    | 101      | 399     | 14                     | 1     | 549                  | 26.39                   |
| Summit County Sheriff      | 26,955     | 0        | 5    | 2       | 9                     | 99       | 390     | 41                     | 0     | 546                  | 20.26                   |
| Kamas PD                   | 1,811      | 0        | 0    | 1       | 0                     | 6        | 27      | 1                      | 0     | 35                   | 19.33                   |
| Park City PD               | 7,558      | 0        | 1    | 3       | 11                    | 34       | 299     | 18                     | 0     | 366                  | 48.43                   |
| TOTAL SUMMIT COUNTY        | 36,324     | 0        | 6    | 6       | 20                    | 139      | 716     | 60                     | 0     | 947                  | 26.07                   |
|                            | 00,021     |          |      |         |                       |          |         |                        |       | <u> </u>             |                         |
| Tooele County Sheriff      | 17,104     | 0        | 7    | 2       | 17                    | 58       | 64      | 21                     | 5     | 174                  | 10.17                   |
| Grantsville PD             | 8,893      | 0        | 2    | 1       | 5                     | 32       | 115     | 14                     | 1     | 170                  | 19.12                   |
| Stockton PD                | 616        | 0        | 0    | 0       | 0                     | 2        | 6       | 1                      | 0     | 9                    | 14.61                   |
| Tooele PD                  | 31,605     | 0        | 8    | 13      | 56                    | 169      | 1,024   | 61                     | 13    | 1,344                | 42.52                   |
| TOTAL TOOELE COUNTY        | 58,218     | 0        | 17   | 16      | 78                    | 261      | 1,209   | 97                     | 19    | 1,697                | 29.15                   |
|                            | I I        |          |      |         |                       |          |         |                        |       | 1                    |                         |
| Uintah County Sheriff      | 21,744     | 0        | 4    | 0       | 26                    | 88       | 175     | 18                     | 1     | 312                  | 14.35                   |
| Naples PD                  | 1,755      | 0        | 0    | 0       | 0                     | 3        | 57      | 2                      | 0     | 62                   | 35.33                   |
| Vernal PD                  | 9,089      | 0        | 4    | 2       | 22                    | 45       | 329     | 11                     | 2     | 415                  | 45.66                   |
| TOTAL UINTAH COUNTY        | 32,588     | 0        | 8    | 2       | 48                    | 136      | 561     | 31                     | 3     | 789                  | 24.21                   |

 $<sup>{}^{*}\</sup>mathrm{This}$  agency submitted six months of data.

| Agency                                 | Population | Homicide | Rape | Robbery | Aggravated<br>Assault | Burglary | Larceny | Motor Vehicle<br>Theft | Arson | Total Crime<br>Index | Crime Rate<br>per 1,000 |
|--|------------|----------|------|---------|-----------------------|----------|---------|------------------------|-------|----------------------|-------------------------|
| American Fork/Cedar Hills PD           | 36,059     | 1        | 7    | 15      | 18                    | 186      | 795     | 27                     | 1     | 1,050                | 29.12                   |
| BYU PD                                 |            | 0        | 0    | 0       | 2                     | 20       | 268     | 1                      | 1     | 292                  |                         |
| Lehi PD                                | 47,407     | 0        | 9    | 1       | 7                     | 161      | 545     | 29                     | 0     | 752                  | 15.86                   |
| Lindon PD                              | 10,070     | 0        | 3    | 0       | 2                     | 45       | 213     | 10                     | 1     | 274                  | 27.21                   |
| Lone Peak PD                           | 25,078     | 0        | 3    | 1       | 1                     | 72       | 181     | 6                      | 0     | 264                  | 10.53                   |
| Mapleton PD                            | 7,979      | 0        | 2    | 0       | 0                     | 6        | 90      | 0                      | 0     | 98                   | 12.28                   |
| Orem DPS                               | 88,328     | 1        | 19   | 17      | 31                    | 240      | 2,204   | 109                    | 3     | 2,624                | 29.71                   |
| Payson PD                              | 18,294     | 0        | 0    | 3       | 6                     | 94       | 523     | 15                     | 0     | 641                  | 35.04                   |
| Pleasant Grove PD                      | 33,509     | 0        | 9    | 6       | 9                     | 75       | 422     | 25                     | 2     | 548                  | 16.35                   |
| Provo PD                               | 112,488    | 2        | 42   | 27      | 119                   | 365      | 2,276   | 84                     | 17    | 2,932                | 26.07                   |
| Salem PD                               | 6,423      | 0        | 0    | 0       | 0                     | 14       | 71      | 1                      | 0     | 86                   | 13.39                   |
| Santaquin/Genola PD                    | 10,498     | 0        | 0    | 0       | 4                     | 31       | 111     | 7                      | 0     | 153                  | 14.57                   |
| Saratoga Springs PD                    | 17,781     | 0        | 5    | 0       | 5                     | 31       | 182     | 6                      | 0     | 229                  | 12.88                   |
| Spanish Fork PD                        | 34,691     | 0        | 7    | 2       | 2                     | 118      | 491     | 14                     | 5     | 639                  | 18.42                   |
| Springville PD                         | 29,466     | 0        | 10   | 6       | 23                    | 131      | 736     | 21                     | 1     | 928                  | 31.49                   |
| Utah County Major Crimes Task<br>Force |            | 0        | 0    | 0       | 0                     | 0        | 2       | 0                      | 0     | 2                    |                         |
| Utah County Sheriff                    | 38,493     | 0        | 4    | 0       | 9                     | 71       | 249     | 9                      | 4     | 346                  | 8.99                    |
| Utah Valley University PD              |            | 0        | 0    | 0       | 1                     | 5        | 95      | 1                      | 0     | 102                  |                         |
| TOTAL UTAH COUNTY                      | 516,564    | 4        | 120  | 78      | 239                   | 1,665    | 9,454   | 365                    | 35    | 11,960               | 23.15                   |
|  |            |          |      |         |                       |          |         |                        |       |                      |                         |
| Wasatch County Sheriff                 | 12,168     | 0        | 0    | 0       | 7                     | 22       | 87      | 9                      | 0     | 125                  | 10.27                   |
| Heber City PD                          | 11,362     | 0        | 0    | 0       | 2                     | 26       | 82      | 7                      | 0     | 117                  | 10.30                   |
| TOTAL WASATCH CO                       | 23,530     | 0        | 0    | 0       | 9                     | 48       | 169     | 16                     | 0     | 242                  | 10.28                   |
|  |            | _ 1      | _ 1  |         |                       |          |         |                        |       |                      |                         |
| Washington County Sheriff              | 11,818     | 0        | 3    | 0       | 12                    | 38       | 95      | 22                     | 0     | 170                  | 14.38                   |
| Dixie College PD                       |            | _        | _    |         |                       | Received |         | _                      |       |                      |                         |
| Hildale PD                             | 2,726      | 0        | 0    | 0       | 5                     | 4        | 1       | 0                      | 0     | 10                   | 3.67                    |
| Hurricane PD                           | 13,748     | 0        | 3    | 0       | 15                    | 79       | 243     | 15                     | 4     | 359                  | 26.11                   |
| Ivins City Public Safety               | 6,753      | 0        | 1    | 0       | 2                     | 25       | 61      | 1                      | 0     | 90                   | 13.33                   |
| La Verkin PD                           | 4,060      | 0        | 1    | 0       | 17                    | 15       | 43      | 4                      | 0     | 80                   | 19.70                   |
| Leeds PD*                              | 820        |          |      |         |                       | Received |         |                        |       |                      |                         |
| Santa Clara PD                         | 6,003      | 0        | 0    | 2       | 4                     | 10       | 33      | 3                      | 0     | 52                   | 8.66                    |
| Springdale PD                          | 529        | 0        | 0    | 0       | 2                     | 3        | 21      | 2                      | 0     | 28                   | 52.93                   |
| St. George PD                          | 72,897     | 2        | 12   | 10      | 46                    | 311      | 1,249   | 62                     | 5     | 1,697                | 23.28                   |
| Washington City PD                     | 18,761     | 0        | 3    | 4       | 16                    | 73       | 307     | 14                     | 0     | 417                  | 22.23                   |
| TOTAL WASHINGTON CO                    | 138,115    | 2        | 23   | 16      | 119                   | 558      | 2,053   | 123                    | 9     | 2,903                | 21.02                   |

<sup>\*</sup>The Leeds PD was absorbed by the Washington County Sheriff's Office in October 2010.

| Agency                    | Population | Homicide | Rape | Robbery | Aggravated<br>Assault | Burglary    | Larceny | Motor Vehicle<br>Theft | Arson | Total Crime<br>Index | Crime Rate<br>per 1,000 |
|---------------------------|------------|----------|------|---------|-----------------------|-------------|---------|------------------------|-------|----------------------|-------------------------|
| WAYNE COUNTY SHERIFF      | 2,778      | 0        | 2    | 0       | 3                     | 1           | 16      | 0                      | 0     | 22                   | 7.92                    |
|                           | 1          | 1        | 1    |         |                       | 1           |         | 1                      |       |                      |                         |
| Weber County Sheriff      | 55,666     | 1        | 7    | 6       | 22                    | 268         | 1,004   | 51                     | 6     | 1,365                | 24.52                   |
| Harrisville PD            | 5,567      | 0        | 0    | 5       | 4                     | 29          | 316     | 16                     | 0     | 370                  | 66.46                   |
| North Ogden PD            | 17,357     | 0        | 5    | 1       | 8                     | 52          | 216     | 7                      | 2     | 291                  | 16.77                   |
| Ogden PD                  | 82,825     | 1        | 22   | 108     | 191                   | 858         | 3,674   | 285                    | 16    | 5,155                | 62.24                   |
| Pleasant View PD          | 7,979      | 0        | 0    | 0       | 4                     | 16          | 84      | 3                      | 0     | 107                  | 13.41                   |
| Riverdale PD              | 8,426      | 0        | 0    | 4       | 5                     | 42          | 580     | 14                     | 3     | 648                  | 76.90                   |
| Roy PD                    | 36,884     | 1        | 19   | 10      | 11                    | 148         | 829     | 37                     | 4     | 1,059                | 28.71                   |
| South Ogden PD            | 16,532     | 0        | 7    | 7       | 15                    | 105         | 337     | 17                     | 3     | 491                  | 29.70                   |
| Weber State University PD |            | 0        | 0    | 0       | 1                     | 7           | 50      | 0                      | 0     | 58                   |                         |
| TOTAL WEBER COUNTY        | 231,236    | 3        | 60   | 141     | 261                   | 1,525       | 7,090   | 430                    | 34    | 9,544                | 41.27                   |
|                           |            | 1        | 1    |         |                       | Π           |         |                        |       |                      |                         |
| Parks and Recreation      |            | 0        | 0    | 0       | 5                     | 6           | 13      | 0                      | 0     | 24                   |                         |
| Utah Highway Patrol       |            | -        | -    | Sub     | mit arres             | t data only |         |                        |       |                      |                         |
| Wildlife Resources*       |            | 0        | 0    | 0       | 0                     | 0           | 2       | 0                      | 0     | 2                    |                         |
| TOTAL STATE AGENCIES      |            | 0        | 0    | 0       | 5                     | 6           | 15      | 0                      | 0     | 26                   |                         |
| STATE TOTAL               | 2,763,885  | 46       | 915  | 1,264   | 3,542                 | 14,314      | 67,046  | 5,364                  | 285   | 92,776               | 33.57                   |

<sup>\*</sup>This agency submitted six months of data.

As not all agencies submit a full 12 months of data, it is necessary to estimate data for those agencies. If an agency submitted 3 or more months of data, but fewer than 12, the estimation is based on the reports that the agency did submit. The total number of crimes for each category (rape, robbery, etc.) is estimated by multiplying the reported number of crimes in that category by 12/N, where N is the number of months for which reports exist. This formula was not used for homicides, as BCI gathers homicide data from all agencies, regardless of whether or not they submit UCR data. This formula is also not used for arsons.

For agencies that submitted no data at all to BCI, estimated crime rates were based on agencies which are considered to be those in the same population group as the non-submitting agency, and which submitted a full 12 months of data. Thus, if all the fully-submitting agencies in the same population group average N number of rapes per 1,000 population it was estimated that the non-submitting agency in the same population group also had N number of rapes per 1,000 population. The same process was repeated for robbery, aggravated assault, etc. It was not used for homicides, as BCI gathers homicide data from all agencies, regardless of whether or not they submit UCR data. Estimation was also not calculated on the arson data.

| Agency                      | Population | Homicide | Rape | Robbery | Aggravated<br>Assault | Burglary | Larceny | Motor<br>Vehicle<br>Theft | Arson | Total Crime<br>Index | Crime Rate<br>per 1,000 |
|-----------------------------|------------|----------|------|---------|-----------------------|----------|---------|---------------------------|-------|----------------------|-------------------------|
| Beaver County Sheriff       | 5,722      | 0        | 2    | 0       | 2                     | 7        | 24      | 1                         | 0     | 36                   | 6.29                    |
| Minersville PD*             | 907        | 0        | 0    | 0       | 1                     | 4        | 23      | 1                         | 0     | 29                   | 31.97                   |
| TOTAL BEAVER COUNTY         | 6,629      | 0        | 2    | 0       | 3                     | 11       | 47      | 2                         | 0     | 65                   | 9.81                    |
|                             |            |          |      |         |                       |          |         |                           |       | <u> </u>             |                         |
| Box Elder County Sheriff    | 15,058     | 0        | 3    | 0       | 7                     | 36       | 142     | 6                         | 0     | 194                  | 12.88                   |
| Brigham City PD             | 17,899     | 0        | 10   | 3       | 24                    | 54       | 349     | 24                        | 0     | 464                  | 25.92                   |
| Garland PD*                 | 2,400      | 0        | 1    | 0       | 2                     | 11       | 62      | 2                         | 0     | 78                   | 32.50                   |
| Mantua PD*                  | 687        | 0        | 0    | 0       | 1                     | 3        | 18      | 1                         | 0     | 23                   | 33.48                   |
| Perry PD                    | 4,512      | 0        | 1    | 1       | 3                     | 16       | 44      | 2                         | 0     | 67                   | 14.85                   |
| Tremonton PD                | 7,647      | 0        | 2    | 0       | 7                     | 38       | 130     | 5                         | 0     | 182                  | 23.80                   |
| Willard PD                  | 1,772      | 0        | 0    | 0       | 1                     | 8        | 46      | 2                         | 0     | 57                   | 32.17                   |
| TOTAL BOX ELDER CO          | 49,975     | 0        | 17   | 4       | 45                    | 166      | 791     | 42                        | 0     | 1,065                | 21.31                   |
|                             |            |          |      |         |                       |          |         |                           |       | 1                    |                         |
| Cache County Sheriff        | 42,885     | 0        | 10   | 3       | 8                     | 61       | 314     | 13                        | 4     | 413                  | 9.63                    |
| Cache-Rich Drug Task Force* | 0          | 0        | 0    | 0       | 1                     | 3        | 2       | 0                         | 0     | 6                    |                         |
| Logan PD                    | 48,174     | 0        | 5    | 2       | 15                    | 116      | 505     | 18                        | 0     | 661                  | 13.72                   |
| North Park PD               | 12,102     | 0        | 9    | 0       | 10                    | 21       | 200     | 9                         | 0     | 249                  | 20.58                   |
| Smithfield PD               | 9,495      | 0        | 2    | 0       | 3                     | 15       | 43      | 1                         | 0     | 64                   | 6.74                    |
| USU PD                      | 0          | 0        | 1    | 0       | 1                     | 3        | 82      | 0                         | 0     | 87                   |                         |
| TOTAL CACHE COUNTY          | 112,656    | 0        | 27   | 5       | 38                    | 219      | 1,146   | 41                        | 4     | 1,480                | 13.14                   |
| Carbon County Sheriff       | 7,510      | 0        | 2    | 0       | 4                     | 45       | 84      | 4                         | 4     | 137                  | 18.24                   |
| •                           | 7,510      | 0        | 0    | 0       | 0                     |          | 9       | 0                         | 0     | 9                    | 10.24                   |
| College Of Eastern Utah PD  | -          |          |      |         |                       | 0        |         |                           |       | _                    | 00.00                   |
| East Carbon PD*             | 1,301      | 0        | 0    | 0       | 1                     | 6        | 34      | 1                         | 0     | 42                   | 32.28                   |
| Helper PD                   | 2,201      | 0        | 0    | 0       | 1                     | 20       | 41      | 3                         | 1     | 66                   | 29.99                   |
| Price PD                    | 8,715      | 0        | 5    | 1       | 16                    | 79       | 286     | 2                         | 2     | 391                  | 44.87                   |
| Wellington PD               | 1,676      | 0        | 0    | 1       | 3                     | 7        | 24      | 0                         | 0     | 35                   | 20.88                   |
| TOTAL CARBON COUNTY         | 21,403     | 0        | 7    | 2       | 25                    | 157      | 478     | 7                         | 4     | 680                  | 31.77                   |

<sup>\*</sup>Crime totals for these agencies were estimated as they did not submit a full 12 months of data.

| Agency                      | Population | Homicide | Rape | Robbery | Aggravated<br>Assault | Burglary | -arceny | Motor<br>Vehicle<br>Theft | Arson | Total Crime<br>Index | Crime Rate<br>per 1,000 |
|-----------------------------|------------|----------|------|---------|-----------------------|----------|---------|---------------------------|-------|----------------------|-------------------------|
| DAGGETT CO SHERIFF          | 1,059      | 0        | 0    | 0       | 0                     | 16       | 12      | 2 > F                     | 0     | 29                   | 27.38                   |
|                             | 1,000      |          |      |         |                       |          |         |                           |       |                      |                         |
| Davis County Sheriff        | 24,367     | 0        | 7    | 1       | 13                    | 62       | 207     | 16                        | 0     | 306                  | 12.56                   |
| Bountiful PD                | 42,552     | 1        | 29   | 12      | 19                    | 95       | 761     | 59                        | 1     | 977                  | 22.96                   |
| Centerville PD              | 15,335     | 0        | 2    | 1       | 5                     | 54       | 316     | 7                         | 0     | 385                  | 25.11                   |
| Clearfield PD               | 30,112     | 0        | 12   | 14      | 15                    | 122      | 683     | 24                        | 1     | 871                  | 28.93                   |
| Clinton PD                  | 20,426     | 0        | 7    | 3       | 11                    | 50       | 315     | 11                        | 1     | 398                  | 19.48                   |
| Farmington PD               | 18,275     | 0        | 1    | 1       | 3                     | 27       | 138     | 7                         | 0     | 177                  | 9.69                    |
| Kaysville PD                | 27,300     | 0        | 10   | 0       | 4                     | 94       | 357     | 15                        | 0     | 480                  | 17.58                   |
| Layton PD                   | 67,311     | 3        | 29   | 12      | 63                    | 338      | 1,872   | 53                        | 2     | 2,372                | 35.24                   |
| North Salt Lake PD          | 16,322     | 0        | 1    | 4       | 17                    | 61       | 356     | 41                        | 1     | 481                  | 29.47                   |
| Sunset PD                   | 5,122      | 0        | 1    | 1       | 1                     | 10       | 116     | 6                         | 0     | 135                  | 26.36                   |
| Syracuse PD                 | 24,331     | 0        | 5    | 0       | 11                    | 37       | 278     | 6                         | 0     | 337                  | 13.85                   |
| West Bountiful PD           | 5,265      | 0        | 4    | 1       | 3                     | 11       | 188     | 13                        | 0     | 220                  | 41.79                   |
| Woods Cross PD              | 9,761      | 0        | 4    | 1       | 3                     | 37       | 186     | 17                        | 1     | 249                  | 25.51                   |
| TOTAL DAVIS COUNTY          | 306,479    | 4        | 112  | 51      | 168                   | 998      | 5,773   | 275                       | 7     | 7,388                | 24.11                   |
| TOTAL DAVIO COCKTT          | 300,473    | 7        | 112  | 31      | 100                   | 330      | 3,113   | 213                       |       | 1,500                | 24.11                   |
| Duchesne County Sheriff     | 12,561     | 0        | 1    | 1       | 13                    | 42       | 118     | 14                        | 1     | 190                  | 15.13                   |
| Roosevelt PD                | 6,046      | 0        | 3    | 0       | 10                    | 22       | 105     | 2                         | 0     | 142                  | 23.49                   |
| TOTAL DUCHESNE CO           | 18,607     | 0        | 4    | 1       | 23                    | 64       | 223     | 16                        | 1     | 332                  | 17.84                   |
|                             |            |          |      |         |                       |          |         |                           |       |                      |                         |
| EMERY COUNTY SHERIFF        | 10,976     | 0        | 1    | 0       | 0                     | 26       | 60      | 1                         | 0     | 88                   | 8.02                    |
|                             |            |          |      |         |                       |          |         |                           |       |                      |                         |
| GARFIELD CO SHERIFF*        | 5,172      | 0        | 1    | 0       | 4                     | 27       | 42      | 3                         | 0     | 77                   | 14.89                   |
| Grand County Sheriff        | 4,179      | 0        | 0    | 0       | 2                     | 18       | 52      | 2                         | 0     | 74                   | 17.71                   |
| Moab PD                     | 5,046      | 1        | 4    | 2       | 13                    | 31       | 235     | 15                        | 0     | 301                  | 59.65                   |
| TOTAL GRAND COUNTY          | 9,225      | 1        | 4    | 2       | 15                    | 49       | 287     | 17                        | 0     | 375                  | 40.65                   |
| TOTAL CRAND COCKIT          | 3,223      | •        | -    |         | 13                    | 43       | 201     |                           | U     | 313                  | 40.03                   |
| Iron County Sheriff         | 8,630      | 0        | 4    | 1       | 19                    | 52       | 116     | 20                        | 5     | 217                  | 25.14                   |
| Brian Head Marshal          | 83         | 0        | 0    | 0       | 0                     | 3        | 23      | 0                         | 0     | 26                   | 313.25                  |
| Cedar City PD               | 28,857     | 2        | 14   | 5       | 24                    | 161      | 622     | 33                        | 3     | 864                  | 29.94                   |
| Enoch PD                    | 5,803      | 0        | 0    | 0       | 1                     | 15       | 29      | 0                         | 0     | 45                   | 7.75                    |
| Parowan PD*                 | 2,790      | 0        | 1    | 0       | 2                     | 13       | 72      | 3                         | 0     | 91                   | 32.62                   |
| Southern Utah University PD | 0          | 0        | 0    | 0       | 1                     | 7        | 31      | 0                         | 0     | 39                   | - :                     |
| TOTAL IRON COUNTY           | 46,163     | 2        | 19   | 6       | 47                    | 251      | 893     | 56                        | 8     | 1,282                | 27.77                   |
|                             | ,          |          |      |         |                       |          |         |                           |       | .,                   |                         |
| Juab County Sheriff         | 4,857      | 0        | 1    | 0       | 4                     | 13       | 56      | 9                         | 1     | 84                   | 17.29                   |
| Nephi PD                    | 5,389      | 0        | 1    | 0       | 1                     | 60       | 98      | 7                         | 0     | 167                  | 30.99                   |
| TOTAL JUAB COUNTY           | 10,246     | 0        | 2    | 0       | 5                     | 73       | 154     | 16                        | 1     | 251                  | 24.50                   |

 $<sup>^*</sup>$ Crime totals for these agencies were estimated as they did not submit a full 12 months of data.

| Agency                           | Population | Homicide | Rape | Robbery | Aggravated<br>Assault | Burglary | Larceny | Motor<br>Vehicle<br>Theft | Arson | Total Crime<br>Index | Crime Rate<br>per 1,000 |
|----------------------------------|------------|----------|------|---------|-----------------------|----------|---------|---------------------------|-------|----------------------|-------------------------|
| Kane County Sheriff**            | 2,338      | 0        | 0    | 0       | 2                     | 24       | 0       | 0                         | 0     | 26                   | 11.12                   |
| Big Water Marshals Office        | 475        | 0        | 0    | 0       | 0                     | 0        | 1       | 0                         | 0     | 1                    | 2.11                    |
| Kanab PD**                       | 4,312      | 0        | 0    | 2       | 0                     | 5        | 106     | 0                         | 0     | 113                  | 26.21                   |
| TOTAL KANE COUNTY                | 7,125      | 0        | 0    | 2       | 2                     | 29       | 107     | 0                         | 0     | 140                  | 19.65                   |
| MILLARD COUNTY SHERIFF           | 12,503     | 1        | 1    | 0       | 14                    | 42       | 184     | 8                         | 1     | 251                  | 20.08                   |
| MORGAN COUNTY SHERIFF            | 9,469      | 0        | 3    | 0       | 4                     | 13       | 45      | 3                         | 0     | 68                   | 7.18                    |
| PIUTE COUNTY SHERIFF             | 1,556      | 0        | 0    | 0       | 1                     | 8        | 13      | 1                         | 0     | 23                   | 14.78                   |
| RICH COUNTY SHERIFF              | 2,264      | 0        | 0    | 0       | 2                     | 17       | 29      | 0                         | 0     | 48                   | 21.20                   |
| Unified PD Of Greater Salt Lake* | 231,477    | 4        | 63   | 107     | 364                   | 1,515    | 5,255   | 636                       | 27    | 7,971                | 34.44                   |
| Alta Marshal*                    | 383        | 0        | 03   | 0       | 0                     | 2        | 10      | 030                       | 0     | 12                   | 31.33                   |
| Bluffdale PD***                  | 7,598      | 0        | 0    | 4       | 2                     | 26       | 124     | 12                        | 1     | 169                  | 22.24                   |
| Cottonwood Heights PD            | 33,433     | 0        | 17   | 15      | 21                    | 239      | 718     | 42                        | 1     | 1,053                | 31.50                   |
| Draper PD                        | 42,274     | 0        | 6    | 12      | 44                    | 166      | 583     | 48                        | 6     | 865                  | 20.46                   |
| Granite School District PD       | 0          | 0        | 1    | 0       | 9                     | 23       | 127     | 2                         | 11    | 173                  | 20.10                   |
| Midvale PD                       | 27,964     | 1        | 30   | 29      | 78                    | 366      | 1,193   | 135                       | 2     | 1,834                | 65.58                   |
| Murray PD                        | 46,746     | 0        | 37   | 47      | 132                   | 494      | 2,429   | 158                       | 8     | 3,305                | 70.70                   |
| Salt Lake City PD                | 186,440    | 8        | 111  | 359     | 769                   | 2,096    | 10,214  | 1,369                     | 52    | 14,978               | 80.34                   |
| Sandy PD                         | 87,461     | 1        | 21   | 34      | 104                   | 532      | 2,146   | 131                       | 7     | 2,976                | 34.03                   |
| South Jordan PD                  | 50,418     | 0        | 7    | 7       | 14                    | 212      | 807     | 32                        | 1     | 1,080                | 21.42                   |
| South Salt Lake PD               | 23,617     | 5        | 33   | 62      | 112                   | 237      | 1,186   | 226                       | 4     | 1,865                | 78.97                   |
| Taylorsville PD                  | 58,652     | 2        | 24   | 66      | 129                   | 348      | 1,938   | 219                       | 10    | 2,736                | 46.65                   |
| University Of Utah PD            | 0          | 0        | 0    | 1       | 7                     | 37       | 556     | 20                        | 0     | 621                  | 1                       |
| Utah Transit Authority DPS       | 0          | 0        | 0    | 4       | 9                     | 1        | 1,445   | 10                        | 0     | 1,469                | 1                       |
| West Jordan PD                   | 103,712    | 1        | 39   | 54      | 165                   | 460      | 2,423   | 195                       | 15    | 3,352                | 32.32                   |
| West Valley PD                   | 129,480    | 6        | 74   | 131     | 390                   | 997      | 4,180   | 506                       | 13    | 6,297                | 48.63                   |
| TOTAL SALT LAKE CO               | 1,029,655  | 28       | 463  | 932     | 2,349                 | 7,751    | 35,334  | 3,741                     | 158   | 50,756               | 49.29                   |
| San Juan County Sheriff          | 9,399      | 0        | 3    | 0       | 4                     | 15       | 22      | 3                         | 0     | 47                   | 5.00                    |
| Blanding PD                      | 3,375      | 0        | 1    | 0       | 3                     | 19       | 53      | 3                         | 0     | 79                   | 23.41                   |
| Monticello PD <sup>‡</sup>       | 1,972      | 0        | 0    | 0       | -1                    | 5        | 19      | 0                         | 0     | 23                   | 11.66                   |
| TOTAL SAN JUAN CO                | 14,746     | 0        | 4    | 0       | 6                     | 39       | 94      | 6                         | 0     | 149                  | 10.10                   |

<sup>\*</sup>Crime totals for these agencies were estimated as they did not submit a full 12 months of data.

\*\*The Kane County Sheriff and the Kanab PD submitted 5 months of data. The estimation is based on the 5 months of data they did submit.

<sup>\*\*\*</sup>The Bluffdale PD submitted 6 months of data. The estimation is based on the 6 months of data they did submit.

| Agency                      | Population | Homicide | Rape | Robbery | Aggravated<br>Assault | Burglary | Larceny | Motor<br>Vehicle<br>Theft | Arson | Total Crime<br>Index | Crime Rate<br>per 1,000 |
|-----------------------------|------------|----------|------|---------|-----------------------|----------|---------|---------------------------|-------|----------------------|-------------------------|
| Sanpete County Sheriff*     | 9,046      | 0        | 2    | 0       | 7                     | 46       | 74      | 5                         | 0     | 134                  | 14.81                   |
| Centerfield PD              | 1,367      | 0        | 0    | 0       | 0                     | 1        | 4       | 0                         | 0     | 5                    | 3.66                    |
| Ephraim PD*                 | 6,135      | 0        | 2    | 1       | 5                     | 29       | 158     | 6                         | 0     | 201                  | 32.76                   |
| Fairview PD*                | 1,247      | 0        | 0    | 0       | 1                     | 5        | 12      | 2                         | 0     | 20                   | 16.04                   |
| Fountain Green PD*          | 1,071      | 0        | 0    | 0       | 1                     | 5        | 28      | 1                         | 0     | 35                   | 32.68                   |
| Gunnison PD*                | 3,285      | 0        | 1    | 0       | 3                     | 15       | 85      | 3                         | 0     | 107                  | 32.57                   |
| Moroni PD                   | 1,423      | 0        | 2    | 0       | 0                     | 4        | 1       | 1                         | 0     | 8                    | 5.62                    |
| Mt. Pleasant PD**           | 3,260      | 0        | 0    | 0       | 6                     | 14       | 34      | 6                         | 0     | 60                   | 18.40                   |
| Snow College Public Safety* | 0          | 0        | 0    | 0       | 3                     | 9        | 206     | 3                         | 0     | 221                  |                         |
| Spring City PD*             | 988        | 0        | 0    | 0       | 1                     | 5        | 25      | 1                         | 0     | 32                   | 32.39                   |
| TOTAL SANPETE CO            | 27,822     | 0        | 7    | 1       | 27                    | 133      | 627     | 28                        | 0     | 823                  | 29.58                   |
|                             |            |          |      |         |                       |          |         |                           |       |                      |                         |
| Sevier County Sheriff       | 10,762     | 0        | 4    | 1       | 9                     | 47       | 100     | 4                         | 1     | 166                  | 15.42                   |
| Richfield PD                | 7,551      | 1        | 2    | 0       | 7                     | 30       | 236     | 6                         | 0     | 282                  | 37.35                   |
| Salina PD                   | 2,489      | 0        | 7    | 0       | 3                     | 24       | 63      | 4                         | 0     | 101                  | 40.58                   |
| TOTAL SEVIER COUNTY         | 20,802     | 1        | 13   | 1       | 19                    | 101      | 399     | 14                        | 1     | 549                  | 26.39                   |
| 0 10 10 10                  |            |          | _ 1  |         |                       |          |         |                           |       |                      |                         |
| Summit County Sheriff       | 26,955     | 0        | 5    | 2       | 9                     | 99       | 390     | 41                        | 0     | 546                  | 20.26                   |
| Kamas PD                    | 1,811      | 0        | 0    | 1       | 0                     | 6        | 27      | 1                         | 0     | 35                   | 19.33                   |
| Park City PD                | 7,558      | 0        | 1    | 3       | 11                    | 34       | 299     | 18                        | 0     | 366                  | 48.43                   |
| TOTAL SUMMIT COUNTY         | 36,324     | 0        | 6    | 6       | 20                    | 139      | 716     | 60                        | 0     | 947                  | 26.07                   |
| Tooele County Sheriff       | 17,104     | 0        | 7    | 2       | 17                    | 58       | 64      | 21                        | 5     | 174                  | 10.17                   |
| Grantsville PD              | 8,893      | 0        | 2    | 1       | 5                     | 32       | 115     | 14                        | 1     | 170                  | 19.12                   |
| Stockton PD                 | 616        | 0        | 0    | 0       | 0                     | 2        | 6       | 1                         | 0     | 9                    | 14.61                   |
| Tooele PD                   | 31,605     | 0        | 8    | 13      | 56                    | 169      | 1,024   | 61                        | 13    | 1,344                | 42.52                   |
| TOTAL TOOELE COUNTY         | 58,218     | 0        | 17   | 16      | 78                    | 261      | 1,209   | 97                        | 19    | 1,697                | 29.15                   |
|                             |            |          |      |         |                       |          |         |                           |       |                      |                         |
| Uintah County Sheriff       | 21,744     | 0        | 4    | 0       | 26                    | 88       | 175     | 18                        | 1     | 312                  | 14.35                   |
| Naples PD                   | 1,755      | 0        | 0    | 0       | 0                     | 3        | 57      | 2                         | 0     | 62                   | 35.33                   |
| Vernal PD                   | 9,089      | 0        | 4    | 2       | 22                    | 45       | 329     | 11                        | 2     | 415                  | 45.66                   |
| TOTAL UINTAH COUNTY         | 32,588     | 0        | 8    | 2       | 48                    | 136      | 561     | 31                        | 3     | 789                  | 24.21                   |

<sup>\*</sup>Crime totals for these agencies were estimated as they did not submit a full 12 months of data.

\*\*The Mt. Pleasant PD submitted 6 months of data. The estimation is based on the 6 months of data they did submit.

| Agency                          | Population | Homicide | Rape | Robbery | Aggravated<br>Assault | Burglary | Larceny | Motor<br>Vehicle<br>Theft | Arson | Total Crime<br>Index | Crime Rate<br>per 1,000 |
|---------------------------------|------------|----------|------|---------|-----------------------|----------|---------|---------------------------|-------|----------------------|-------------------------|
| Utah County Sheriff             | 38,493     | 0        | 4    | 0       | 9                     | 71       | 249     | 9                         | 4     | 346                  | 8.99                    |
| American Fork/Cedar Hills PD    | 36,059     | 1        | 7    | 15      | 18                    | 186      | 795     | 27                        | 1     | 1,050                | 29.12                   |
| BYU PD                          | 0          | 0        | 0    | 0       | 2                     | 20       | 268     | 1                         | 1     | 292                  |                         |
| Lehi PD                         | 47,407     | 0        | 9    | 1       | 7                     | 161      | 545     | 29                        | 0     | 752                  | 15.86                   |
| Lindon PD                       | 10,070     | 0        | 3    | 0       | 2                     | 45       | 213     | 10                        | 1     | 274                  | 27.21                   |
| Lone Peak PD                    | 25,078     | 0        | 3    | 1       | 1                     | 72       | 181     | 6                         | 0     | 264                  | 10.53                   |
| Mapleton PD                     | 7,979      | 0        | 2    | 0       | 0                     | 6        | 90      | 0                         | 0     | 98                   | 12.28                   |
| Orem DPS                        | 88,328     | 1        | 19   | 17      | 31                    | 240      | 2,204   | 109                       | 3     | 2,624                | 29.71                   |
| Payson PD                       | 18,294     | 0        | 0    | 3       | 6                     | 94       | 523     | 15                        | 0     | 641                  | 35.04                   |
| Pleasant Grove PD               | 33,509     | 0        | 9    | 6       | 9                     | 75       | 422     | 25                        | 2     | 548                  | 16.35                   |
| Provo PD                        | 112,488    | 2        | 42   | 27      | 119                   | 365      | 2,276   | 84                        | 17    | 2,932                | 26.07                   |
| Salem PD                        | 6,423      | 0        | 0    | 0       | 0                     | 14       | 71      | 1                         | 0     | 86                   | 13.39                   |
| Santaquin/Genola PD             | 10,498     | 0        | 0    | 0       | 4                     | 31       | 111     | 7                         | 0     | 153                  | 14.57                   |
| Saratoga Springs PD             | 17,781     | 0        | 5    | 0       | 5                     | 31       | 182     | 6                         | 0     | 229                  | 12.88                   |
| Spanish Fork PD                 | 34,691     | 0        | 7    | 2       | 2                     | 118      | 491     | 14                        | 5     | 639                  | 18.42                   |
| Springville PD                  | 29,466     | 0        | 10   | 6       | 23                    | 131      | 736     | 21                        | 1     | 928                  | 31.49                   |
| Utah Co Major Crimes Task Force | 0          | 0        | 0    | 0       | 0                     | 0        | 2       | 0                         | 0     | 2                    |                         |
| Utah Valley University PD       | 0          | 0        | 0    | 0       | 1                     | 5        | 95      | 1                         | 0     | 102                  |                         |
| TOTAL UTAH COUNTY               | 516,564    | 4        | 120  | 78      | 239                   | 1,665    | 9,454   | 365                       | 35    | 11,960               | 23.15                   |
|                                 |            |          |      |         |                       |          |         | <u> </u>                  |       |                      |                         |
| Wasatch County Sheriff          | 12,168     | 0        | 0    | 0       | 7                     | 22       | 87      | 9                         | 0     | 125                  | 10.27                   |
| Heber City PD                   | 11,362     | 0        | 0    | 0       | 2                     | 26       | 82      | 7                         | 0     | 117                  | 10.30                   |
| TOTAL WASATCH COUNTY            | 23,530     | 0        | 0    | 0       | 9                     | 48       | 169     | 16                        | 0     | 242                  | 10.28                   |
| Washington County Sheriff       | 11,818     | 0        | 3    | 0       | 12                    | 38       | 95      | 22                        | 0     | 170                  | 14.38                   |
| Dixie College PD*               | 0          | 0        | 0    | 0       | 3                     | 9        | 206     | 3                         | 0     | 221                  | 1 1.00                  |
| Hildale PD                      | 2,726      | 0        | 0    | 0       | 5                     | 4        | 1       | 0                         | 0     | 10                   | 3.67                    |
| Hurricane PD                    | 13.748     | 0        | 3    | 0       | 15                    | 79       | 243     | 15                        | 4     | 359                  | 26.11                   |
| Ivins City Public Safety        | 6,753      | 0        | 1    | 0       | 2                     | 25       | 61      | 1                         | 0     | 90                   | 13.33                   |
| La Verkin PD                    | 4,060      | 0        | 1    | 0       | 17                    | 15       | 43      | 4                         | 0     | 80                   | 19.70                   |
| Leeds PD*                       | 820        | 0        | 0    | 0       | 1                     | 4        | 21      | 1                         | 0     | 27                   | 32.93                   |
| Santa Clara PD                  | 6,003      | 0        | 0    | 2       | 4                     | 10       | 33      | 3                         | 0     | 52                   | 8.66                    |
| Springdale PD                   | 529        | 0        | 0    | 0       | 2                     | 3        | 21      | 2                         | 0     | 28                   | 52.93                   |
| St. George PD                   | 72,897     | 2        | 12   | 10      | 46                    | 311      | 1,249   | 62                        | 5     | 1,697                | 23.28                   |
| Washington City PD              | 18,761     | 0        | 3    | 4       | 16                    | 73       | 307     | 14                        | 0     | 417                  | 22.23                   |
| TOTAL WASHINGTON CO             | 138,115    | 2        | 23   | 16      | 123                   | 571      | 2,280   | 127                       | 9     | 3,151                | 22.81                   |

 $<sup>^*</sup>$ Crime totals for these agencies were estimated as they did not submit a full 12 months of data.

| Agency               | Population | Homicide | Rape | Robbery    | Aggravated<br>Assault | Burglary | Larceny | Motor<br>Vehicle<br>Theft | Arson | Total Crime<br>Index | Crime Rate<br>per 1,000 |
|----------------------|------------|----------|------|------------|-----------------------|----------|---------|---------------------------|-------|----------------------|-------------------------|
| WAYNE COUNTY SHERIFF | 2,778      | 0        | 2    | 0          | 3                     | 1        | 16      | 0                         | 0     | 22                   | 7.92                    |
|                      |            | 1        |      |            |                       |          |         |                           |       |                      |                         |
| Weber County Sheriff | 55,666     | 1        | 7    | 6          | 22                    | 268      | 1,004   | 51                        | 6     | 1,365                | 24.52                   |
| Harrisville PD       | 5,567      | 0        | 0    | 5          | 4                     | 29       | 316     | 16                        | 0     | 370                  | 66.46                   |
| North Ogden PD       | 17,357     | 0        | 5    | 1          | 8                     | 52       | 216     | 7                         | 2     | 291                  | 16.77                   |
| Ogden PD             | 82,825     | 1        | 22   | 108        | 191                   | 858      | 3,674   | 285                       | 16    | 5,155                | 62.24                   |
| Pleasant View PD     | 7,979      | 0        | 0    | 0          | 4                     | 16       | 84      | 3                         | 0     | 107                  | 13.41                   |
| Riverdale PD         | 8,426      | 0        | 0    | 4          | 5                     | 42       | 580     | 14                        | 3     | 648                  | 76.90                   |
| Roy PD               | 36,884     | 1        | 19   | 10         | 11                    | 148      | 829     | 37                        | 4     | 1,059                | 28.71                   |
| South Ogden PD       | 16,532     | 0        | 7    | 7          | 15                    | 105      | 337     | 17                        | 3     | 491                  | 29.70                   |
| WSU PD               | 0          | 0        | 0    | 0          | 1                     | 7        | 50      | 0                         | 0     | 58                   |                         |
| TOTAL WEBER COUNTY   | 231,236    | 3        | 60   | 141        | 261                   | 1,525    | 7,090   | 430                       | 34    | 9,544                | 41.27                   |
|                      |            |          |      |            |                       |          |         |                           |       |                      |                         |
| Parks And Recreation | 0          | 0        | 0    | 0          | 5                     | 6        | 13      | 0                         | 0     | 24                   |                         |
| Highway Patrol       |            |          | ;    | Submit Arr | est Data              | Only     |         |                           |       |                      |                         |
| Wildlife Resources   | 0          | 0        | 0    | 0          | 0                     | 0        | 4       | 0                         | 0     | 4                    |                         |
| STATE AGENCIES TOTAL | 0          | 0        | 0    | 0          | 5                     | 6        | 17      | 0                         | 0     | 28                   |                         |
| STATE TOTAL          | 2,763,885  | 46       | 923  | 1,266      | 3,578                 | 14,536   | 68,233  | 5,404                     | 285   | 94,271               | 34.11                   |

# **Arrest Data by Agency**

| AGENCY                     | Adult       | Juvenile | Total     |
|----------------------------|-------------|----------|-----------|
| Beaver County Sheriff      | 120         | 28       | 148       |
| Minersville PD             | NDS*        |          |           |
| BEAVER COUNTY TOTAL        | 120         | 28       | 148       |
| Day Eldas Carrets Charit   | 004         | 20       | 050       |
| Box Elder County Sheriff   | 231         | 28       | 259       |
| Brigham City PD            | 230<br>NDS* | 218      | 448       |
| Garland PD                 |             |          |           |
| Mantua PD                  | NDS*        | 0        | 0.4       |
| Perry PD                   | 24          | 0        | 24        |
| Tremonton PD               | 100         | 87       | 187       |
| Willard PD                 | NDS*        | 222      | 040       |
| BOX ELDER CO TOTAL         | 585         | 333      | 918       |
| Cache County Sheriff       | 1,430       | 446      | 1,876     |
| Cache-Rich Drug Task Force | 133         | 13       | 146       |
| Logan PD                   | 1,162       | 667      | 1,829     |
| North Park PD              | 164         | 110      | 274       |
| Smithfield PD              | 70          | 11       | 81        |
| Utah State University PD   | 55          | 2        | 57        |
| CACHE COUNTY TOTAL         | 3,014       | 1,249    | 4,263     |
| Onder County Obne          | 400         | 44       | 407       |
| Carbon County Sheriff      | 126         | 11<br>0  | 137       |
| College of Eastern Utah PD | 0<br>NDC*   | 0        | U         |
| East Carbon PD             | NDS*        | 2        | 60        |
| Helper PD Price PD         | 67<br>412   | 181      | 69        |
| Wellington PD              | 412         | 1        | 593<br>42 |
| CARBON COUNTY TOTAL        | 646         | 195      | 841       |
| CARBON COUNTY TOTAL        | 040         | 193      | 041       |
| DAGGETT CO SHERIFF         | 13          | 0        | 13        |
| Davis County Sheriff       | 792         | 118      | 910       |
| Bountiful PD               | 815         | 271      | 1,086     |
| Centerville PD             | 699         | 117      | 816       |
| Clearfield PD              | 990         | 401      | 1,391     |
| Clinton PD                 | 383         | 132      | 515       |
| Davis County Task Force    | 142         | 2        | 144       |
| Farmington PD              | 345         | 83       | 428       |
| Kaysville PD               | 353         | 168      | 521       |
| Layton PD                  | 1,579       | 782      | 2,361     |
| North Salt Lake PD         | 460         | 113      | 573       |
| Sunset PD                  | 26          | 1        | 27        |
| Syracuse PD                | 649         | 235      | 884       |
| West Bountiful PD          | 248         | 77       | 325       |
| Woods Cross PD             | 292         | 75       | 367       |
| DAVIS COUNTY TOTAL         | 7,773       | 2,575    | 10,348    |

| AGENCY                      | Adult | Juvenile | Total |
|-----------------------------|-------|----------|-------|
| Duchesne County Sheriff     | 413   | 58       | 471   |
| Roosevelt PD                | 45    | 5        | 50    |
| DUCHESNE CO TOTAL           | 458   | 63       | 521   |
| EMERY COUNTY TOTAL          | 399   | 8        | 407   |
| GARFIELD CO SHERIFF         | NDS*  |          |       |
| Grand County Sheriff        | 228   | 20       | 248   |
| Moab PD                     | 327   | 71       | 398   |
| GRAND COUNTY TOTAL          | 555   | 91       | 646   |
| Iron County Sheriff         | 332   | 30       | 362   |
| Brian Head Marshal          | 28    | 4        | 32    |
| Cedar City PD               | 1,226 | 284      | 1,510 |
| Enoch PD                    | 55    | 0        | 55    |
| Parowan PD                  | NDS*  |          |       |
| Southern Utah University PD | 37    | 12       | 49    |
| IRON COUNTY TOTAL           | 1,678 | 330      | 2,008 |
| Juab County Sheriff         | 150   | 15       | 165   |
| Nephi PD                    | 174   | 53       | 227   |
| JUAB COUNTY TOTAL           | 324   | 68       | 392   |
| Kane County Sheriff**       | 8     | 0        | 8     |
| Big Water Marshals Office   | 2     | 1        | 3     |
| Kanab PD**                  | 39    | 23       | 62    |
| KANE COUNTY TOTAL           | 49    | 24       | 73    |
| MILLARD CO SHERIFF          | 249   | 37       | 286   |
| MORGAN CO SHERIFF           | 254   | 22       | 276   |
| PIUTE COUNTY SHERIFF        | NDS*  |          |       |
| RICH COUNTY SHERIFF         | 24    | 8        | 32    |

\*NDS - No data submitted

 $Adult-an\ individual\ 18\ years\ of\ age\ or\ older$ 

Juvenile – an individual 17 years of age or younger

\*\* This agency submitted 5 months of data

|                                 | Ħ      | uvenile | _      |
|---------------------------------|--------|---------|--------|
|                                 | Adult  | Juve    | Total  |
| AGENCY                          | 0.750  | 4.000   | 0.050  |
| Unified PD of Greater Salt Lake | 6,750  | 1,300   | 8,050  |
| Alta Marshal                    | NDS*   | 44      | 04     |
| Bluffdale PD**                  | 80     | 11      | 91     |
| Cottonwood Heights PD           | 847    | 129     | 976    |
| Draper PD                       | 552    | 204     | 756    |
| Granite School District PD      | 52     | 352     | 404    |
| Midvale PD                      | 1,098  | 213     | 1,311  |
| Murray PD                       | 1,764  | 643     | 2,407  |
| Salt Lake City PD               | 17,854 | 1,872   | 19,726 |
| Sandy PD                        | 2,343  | 1,343   | 3,686  |
| South Jordan PD                 | 641    | 269     | 910    |
| South Salt Lake PD              | 1,602  | 294     | 1,896  |
| Taylorsville PD                 | 1,831  | 347     | 2,178  |
| University of Utah PD           | 208    | 9       | 217    |
| Utah Transit Authority DPS      | 1,871  | 83      | 1,954  |
| West Jordan PD                  | 2,468  | 1,063   | 3,531  |
| West Valley PD                  | 4,965  | 2,088   | 7,053  |
| SALT LAKE CO TOTAL              | 44,926 | 10,220  | 55,146 |
| San Juan County Sheriff         | 392    | 2       | 394    |
| Blanding PD                     | 253    | 68      | 321    |
| Monticello PD                   | 12     | 5       | 17     |
| SAN JUAN COUNTY TOTAL           | 657    | 75      | 732    |
| Sanpete County Sheriff          | NDS*   |         |        |
| Centerfield PD                  | 7      | 2       | 9      |
| Ephraim PD                      | NDS*   |         |        |
| Fairview PD                     | 16     | 16      | 32     |
| Fountain Green PD               | NDS*   |         |        |
| Gunnison PD                     | NDS*   |         |        |
| Moroni PD                       | 1      | 1       | 2      |
| Mt. Pleasant PD***              | 20     | 11      | 31     |
| Snow College DPS                | NDS*   |         |        |
| Spring City PD                  | NDS*   |         |        |
| SANPETE COUNTY TOTAL            | 44     | 30      | 74     |
| Sevier County Sheriff           | 283    | 85      | 368    |
| Richfield PD                    | 210    | 111     | 321    |
| Salina PD                       | 212    | 16      | 228    |
| SEVIER COUNTY TOTAL             | 705    | 212     | 917    |
| 0                               | 4.000  | 110     | 4.446  |
| Summit County Sheriff           | 1,000  | 112     | 1,112  |
| Kamas PD                        | 15     | 0       | 15     |
| Park City PD                    | 516    | 88      | 604    |
| SUMMIT COUNTY TOTAL             | 1,531  | 200     | 1,731  |

| AGENCY                            | Adult  | Juvenile | Total  |
|-----------------------------------|--------|----------|--------|
| Tooele County Sheriff             | 711    | 122      | 833    |
| Grantsville PD                    | 122    | 26       | 148    |
| Stockton PD                       | 4      | 2        | 6      |
| Tooele PD                         | 1,497  | 522      | 2,019  |
| TOOELE COUNTY TOTAL               | 2,334  | 672      | 3,006  |
| Uintah County Sheriff             | 1,557  | 242      | 1,799  |
| Naples PD                         | 204    | 19       | 223    |
| Vernal PD                         | 1,331  | 168      | 1,499  |
| UINTAH COUNTY TOTAL               | 3,092  | 429      | 3,521  |
| Utah County Sheriff               | 1,805  | 350      | 2,155  |
| American Fork/Cedar Hills PD      | 1,112  | 363      | 1,475  |
| BYU PD                            | 92     | 8        | 100    |
| Lehi PD                           | 915    | 276      | 1,191  |
| Lindon PD                         | 486    | 88       | 574    |
| Lone Peak PD                      | 208    | 125      | 333    |
| Mapleton PD                       | 233    | 37       | 270    |
| Orem DPS                          | 3,200  | 681      | 3,881  |
| Payson PD                         | 724    | 221      | 945    |
| Pleasant Grove PD                 | 893    | 178      | 1,071  |
| Provo PD                          | 3,952  | 908      | 4,860  |
| Salem PD                          | 226    | 67       | 293    |
| Santaquin/Genola PD               | 197    | 52       | 249    |
| Saratoga Springs PD               | 576    | 195      | 771    |
| Spanish Fork PD                   | 494    | 166      | 660    |
| Springville PD                    | 1,007  | 273      | 1,280  |
| Utah County Atty - Investigations | 11     | 0        | 11     |
| Utah Co Major Crimes Task Force   | 242    | 4        | 246    |
| Utah Valley University PD         | 79     | 4        | 83     |
| UTAH COUNTY TOTAL                 | 16,452 | 3,996    | 20,448 |
| Wasatch County Sheriff            | 64     | 44       | 108    |
| Heber City PD                     | 247    | 7        | 254    |
| WASATCH COUNTY TOTAL              | 311    | 51       | 362    |

<sup>\*</sup>NDS – No data submitted

Adult – an individual 18 years of age or older

Juvenile - an individual 17 years of age or younger

<sup>\*\*</sup> Bluffdale PD was formerly with the Unified Police Department of Greater Salt Lake. After July 2010 Bluffdale PD began reporting statistics for their own jurisdiction

<sup>\*\*\*</sup>This agency submitted 6 months of data

| ACENCY                           | Adult   | Juvenile | Total   |
|----------------------------------|---------|----------|---------|
| AGENCY Washington County Sheriff | 794     | 40       | 834     |
| Dixie College PD                 | NDS     |          |         |
| Hildale PD                       | 14      | 21       | 35      |
| Hurricane PD                     | 496     | 139      | 635     |
| Ivins City Public Safety         | 112     | 36       | 148     |
| La Verkin PD                     | 98      | 0        | 98      |
| Leeds PD                         | NDS*    |          |         |
| Santa Clara PD                   | 44      | 0        | 44      |
| Springdale PD                    | 25      | 1        | 26      |
| St. George PD                    | 2,617   | 750      | 3,367   |
| Washington City PD               | 474     | 112      | 586     |
| WASHINGTON CO TOTAL              | 4,674   | 1,099    | 5,773   |
| WAYNE COUNTY SHERIFF             | 15      | 12       | 27      |
| Weber County Sheriff             | 1,720   | 372      | 2,092   |
| Harrisville PD                   | 450     | 26       | 476     |
| North Ogden PD                   | 165     | 32       | 197     |
| Ogden PD                         | 4,965   | 1,036    | 6,001   |
| Pleasant View PD                 | 133     | 4        | 137     |
| Riverdale PD                     | 840     | 92       | 932     |
| Roy PD                           | 1,123   | 329      | 1,452   |
| South Ogden PD                   | 319     | 6        | 325     |
| Weber State University PD        | 12      | 0        | 12      |
| WEBER COUNTY TOTAL               | 9,727   | 1,897    | 11,624  |
| Parks and Recreation             | 530     | 38       | 568     |
| Utah Highway Patrol**            |         |          | 19,227  |
| Wildlife Resources***            | 95      | 10       | 105     |
| STATE AGENCY TOTAL               | 625     | 48       | 19,900  |
| STATE TOTAL                      | 101,234 | 23,972   | 144,433 |

<sup>\*</sup>NDS - No data submitted

Adult – an individual 18 years of age or older

 $\label{eq:Juvenile-anion} Juvenile-an individual~17~years~of~age~or~younger$ 

<sup>\*\*</sup>The Utah Highway Patrol arrest statistics cannot be broken down by age; therefore, UHP arrest statistics are reported as one number

<sup>\*\*\*</sup>This agency submitted 6 months of data

## **Arrest Data by Offense**

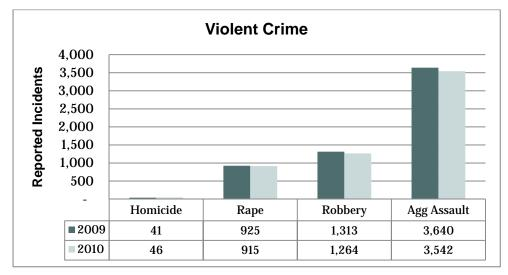
|                                       |          |         | Utah<br>Highway |         |
|---------------------------------------|----------|---------|-----------------|---------|
| Offense                               | Juvenile | Adult   | Patrol          | Total   |
| Murder and Non Negligent Manslaughter | 2        | 37      | 0               | 39      |
| Manslaughter by Negligence            | 1        | 5       | 2               | 8       |
| Forcible Rape                         | 82       | 220     | 0               | 302     |
| Robbery                               | 61       | 392     | 0               | 453     |
| Aggravated Assault                    | 201      | 1,182   | 42              | 1,425   |
| Burglary                              | 346      | 1,149   | 1               | 1,496   |
| Larceny - Theft                       | 5,689    | 13,805  | 40              | 19,534  |
| Motor Vehicle Theft                   | 111      | 226     | 24              | 361     |
| Simple Assault                        | 2,114    | 9,328   | 40              | 11,482  |
| Arson                                 | 36       | 43      | 0               | 79      |
| Part 1 Crime Arrests                  | 8,643    | 26,387  | 149             | 35,179  |
| Forgery and Counterfeiting            | 20       | 936     | 37              | 993     |
| Fraud                                 | 48       | 919     | 64              | 1,031   |
| Embezzlement                          | 1        | 22      | 0               | 23      |
| Stolen Property Offenses              | 108      | 604     | 9               | 721     |
| Vandalism                             | 1,758    | 2,502   | 0               | 4,260   |
| Weapons: Carrying, Possessing, Etc.   | 338      | 921     | 115             | 1,374   |
| Prostitution and Commercialized Vice  | 17       | 394     | 0               | 411     |
| Sex Offenses (Not Rape, Prostitution) | 138      | 367     | 0               | 505     |
| Sale/Mfg Opium/Cocaine or Derivative  | 16       | 447     | 14              | 477     |
| Sale/Mfg Marijuana                    | 79       | 384     | 209             | 672     |
| Sale/Mfg Synthetic Narcotics          | 1        | 133     | 23              | 157     |
| Sale/Mfg Dangerous Non Narcotic Drugs | 43       | 344     | 248             | 635     |
| Sale/Other                            | 0        | 0       | 158             | 158     |
| Possess Opium/Cocaine or Derivative   | 24       | 1,126   | 0               | 1,150   |
| Possess Marijuana                     | 1,151    | 3,287   | 991             | 5,429   |
| Possess Synthetic Narcotics           | 23       | 325     | 1               | 349     |
| Possess Dangerous Non Narcotic Drugs  | 470      | 2,599   | 4,494           | 7,563   |
| Possess/Other                         | 0        | 0       | 3,317           | 3,317   |
| Drug Arrests/Other                    | 0        | 0       | 2,078           | 2,078   |
| All Other Gambling                    | 0        | 1       | 0               | 1       |
| Offenses Against Family and Children  | 31       | 1,565   | 0               | 1,596   |
| Driving Under the Influence           | 93       | 7,238   | 5,063           | 12,394  |
| Liquor Laws                           | 2,003    | 7,845   | 2,130           | 11,978  |
| Drunkenness                           | 159      | 4,170   | 69              | 4,398   |
| Disorderly Conduct                    | 1,748    | 3,373   | 58              | 5,179   |
| Vagrancy                              | 54       | 156     | 0               | 210     |
| All Other Offenses (Not Traffic)      | 5,850    | 35,188  | 0               | 41,038  |
| Curfew and Loitering Law Violations   | 1,156    | 1       | 0               | 1,157   |
| Part 2 Crime Arrests                  | 15,329   | 74,847  | 19,078          | 109,254 |
| GRAND TOTALS                          | 23,972   | 101,234 | 19,227          | 144,433 |

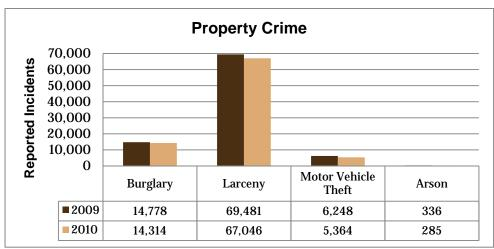
The Utah Highway Patrol arrest statistics cannot be broken down by age; therefore, UHP arrest statistics are reported as one number.

The increase in the Highway Patrol's DUI and liquor law arrests from 2009 to 2010 is due to a 2010 enforcement emphasis goal placed on impaired drivers by the Utah Highway Patrol. The increase in drug sale and manufacture arrests is due to the success of the Utah Highway Patrol Criminal Interdiction Team. 2010 was the most successful year to date.

In 2010 the FBI ceased gathering arrest data on runaway juveniles.  $\,$ 

### **Crime Trends**





| Property by Type and Value    | Stolen       |              | Reco         | vered        |
|-------------------------------|--------------|--------------|--------------|--------------|
| Type of Property              | 2010         | 2009         | 2010         | 2009         |
| Clothing and Furs             | \$1,055,603  | \$1,444,443  | \$173,852    | \$223,580    |
| Consumable Goods              | \$1,430,467  | \$1,136,293  | \$61,404     | \$55,930     |
| Currency, Notes, Etc.         | \$7,345,452  | \$8,373,836  | \$247,149    | \$204,827    |
| Firearms                      | \$835,644    | \$804,325    | \$93,689     | \$64,859     |
| Household Goods               | \$1,920,487  | \$1,769,019  | \$112,540    | \$107,785    |
| Jewelry and Precious Metals   | \$9,395,819  | \$8,531,595  | \$633,460    | \$737,084    |
| Livestock                     | \$78,756     | \$75,793     | \$2,770      | \$10,237     |
| Locally Stolen Motor Vehicles | \$20,396,090 | \$23,579,349 | \$13,806,208 | \$15,426,478 |
| Miscellaneous                 | \$30,020,268 | \$30,517,421 | \$2,381,705  | \$2,808,763  |
| Office Equipment              | \$6,126,967  | \$7,180,911  | \$384,306    | \$397,308    |
| Televisions, Radios, Stereos  | \$6,007,028  | \$7,428,800  | \$379,886    | \$404,088    |
| TOTAL                         | \$84,612,581 | \$90,841,785 | \$18,276,969 | \$20,440,939 |

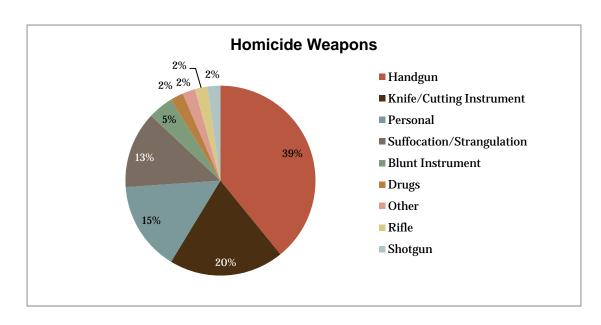
### **Homicide**

Homicide: The willful (non-negligent) killing of one human being by another.

| Weapons Used in Homicides |               |                         |  |  |
|---------------------------|---------------|-------------------------|--|--|
| Weapon                    | Times<br>Used | % of Total<br>Homicides |  |  |
| Handgun                   | 18            | 39.13%                  |  |  |
| Knife/Cutting Instrument  | 9             | 19.57%                  |  |  |
| Personal                  | 7             | 15.22%                  |  |  |
| Suffocation/Strangulation | 6             | 13.04%                  |  |  |
| Blunt Instrument          | 2             | 4.35%                   |  |  |
| Drugs                     | 1             | 2.17%                   |  |  |
| Other                     | 1             | 2.17%                   |  |  |
| Rifle                     | 1             | 2.17%                   |  |  |
| Shotgun                   | 1             | 2.17%                   |  |  |
| TOTAL                     | 46            | 100%                    |  |  |

**Personal Weapons** – hands, fists, feet, teeth, etc.

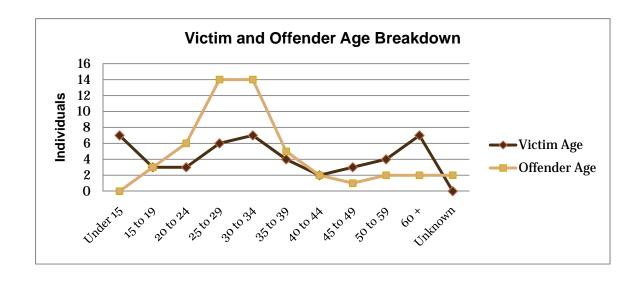
| Homicides by Agency             |           |  |
|---------------------------------|-----------|--|
| Agency                          | Homicides |  |
| American Fork/Cedar Hills PD    | 1         |  |
| Bountiful PD                    | 1         |  |
| Cedar City PD                   | 2         |  |
| Layton PD                       | 3         |  |
| Midvale PD                      | 1         |  |
| Millard County Sheriff          | 1         |  |
| Moab PD                         | 1         |  |
| Ogden PD                        | 1         |  |
| Orem DPS                        | 1         |  |
| Provo PD                        | 2         |  |
| Richfield PD                    | 1         |  |
| Roy PD                          | 1         |  |
| Salt Lake City PD               | 8         |  |
| Sandy PD                        | 1         |  |
| South Salt Lake PD              | 5         |  |
| St. George PD                   | 2         |  |
| Taylorsville PD                 | 2         |  |
| Unified PD of Greater Salt Lake | 4         |  |
| Weber County Sheriff            | 1         |  |
| West Jordan PD                  | 1         |  |
| West Valley PD                  | 6         |  |
| 2010 Total                      | 46        |  |



### Homicide

| VICTIM                                     |        |                                |  |
|--|--------|--------------------------------|--|
| Sex and Race of Victim                     | Number | Percent<br>of Total<br>Victims |  |
| Male                                       |        |                                |  |
| White                                      | 16     | 34.78%                         |  |
| Black                                      | 2      | 4.35%                          |  |
| American Indian or Alaskan Native          | 2      | 4.35%                          |  |
| Asian or Pacific Islander                  | 2      | 4.35%                          |  |
| Unknown                                    | 0      | 0.00%                          |  |
| Total Male                                 | 22     | 47.83%                         |  |
| Female                                     |        |                                |  |
| White                                      | 22     | 47.83%                         |  |
| Black                                      | 0      | 0.00%                          |  |
| American Indian or Alaskan Native          | 1      | 2.17%                          |  |
| Asian or Pacific Islander                  | 1      | 2.17%                          |  |
| Unknown                                    | 0      | 0.00%                          |  |
| Total Female                               | 24     | 52.17%                         |  |
| Unknown Sex/Race                           | 0      | 0.00%                          |  |
| Total White                                | 38     | 82.61%                         |  |
| Total Black                                | 2      | 4.35%                          |  |
| Total American Indian or Alaskan<br>Native | 3      | 6.52%                          |  |
| Total Asian or Pacific Islander            | 3      | 6.52%                          |  |
| Total Unknown Race                         | 0      | 0.00%                          |  |
| Total Vistima                              | 40     | 400.000/                       |  |
| Total Victims                              | 46     | 100.00%                        |  |

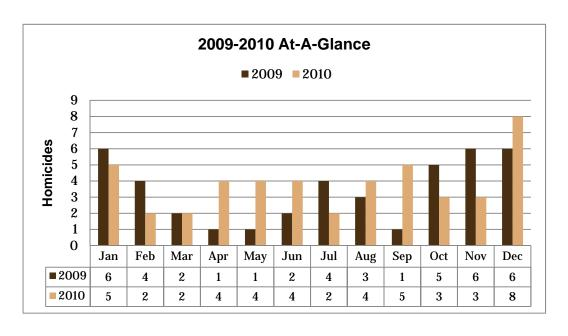
| OFFENDER                                   |        |                                  |  |
|--|--------|----------------------------------|--|
| Sex and Race of Offender                   | Number | Percent<br>of Total<br>Offenders |  |
| Male                                       |        |                                  |  |
| White                                      | 35     | 68.63%                           |  |
| Black                                      | 4      | 7.84%                            |  |
| American Indian or Alaskan Native          | 2      | 3.92%                            |  |
| Asian or Pacific Islander                  | 1      | 1.96%                            |  |
| Unknown                                    | 1      | 1.96%                            |  |
| Total Male                                 | 43     | 84.31%                           |  |
|  |        |                                  |  |
| Female                                     |        |                                  |  |
| White                                      | 6      | 11.76%                           |  |
| Black                                      | 0      | 0.00%                            |  |
| American Indian or Alaskan Native          | 0      | 0.00%                            |  |
| Asian or Pacific Islander                  | 1      | 1.96%                            |  |
| Unknown                                    | 0      | 0.00%                            |  |
| Total Female                               | 7      | 13.73%                           |  |
| Unknown Sex/Race                           | 1      | 1.96%                            |  |
|  |        |                                  |  |
| Total White                                | 41     | 80.39%                           |  |
| Total Black                                | 4      | 7.84%                            |  |
| Total American Indian or Alaskan<br>Native | 2      | 3.92%                            |  |
| Total Asian or Pacific Islander            | 2      | 3.92%                            |  |
| Total Unknown Race                         | 2      | 3.92%                            |  |
|  |        |                                  |  |
| Total Offenders                            | 51     | 100.00%                          |  |



## Homicide

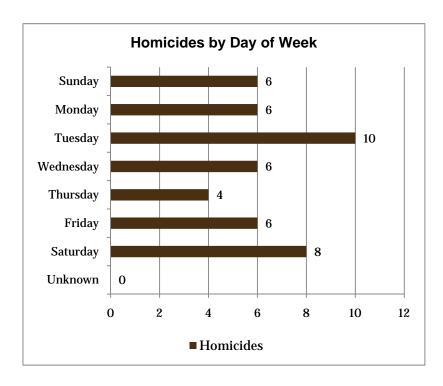
NOTE: The following chart outlines the relationship of the victim to the offender, i.e., "Wife" indicates that the victim was the wife of the offender.

| RELATIONSHIP                    |        |                             |
|---------------------------------|--------|-----------------------------|
| Victim Family                   | Number | % of Total<br>Relationships |
| Wife                            | 5      | 9.80%                       |
| Daughter                        | 4      | 7.84%                       |
| Other Family                    | 3      | 5.88%                       |
| Son                             | 3      | 5.88%                       |
| Father                          | 2      | 3.92%                       |
| Mother                          | 2      | 3.92%                       |
| Aunt                            | 1      | 1.96%                       |
| Stepson                         | 1      | 1.96%                       |
| Total Family                    | 21     | 41.18%                      |
| Other Relationships             |        |                             |
| Acquaintance                    | 13     | 25.49%                      |
| Stranger                        | 4      | 7.84%                       |
| Otherwise Known                 | 3      | 5.88%                       |
| Girlfriend                      | 2      | 3.92%                       |
| Child of Boy/Girl Friend        | 1      | 1.96%                       |
| Ex-Girlfriend                   | 1      | 1.96%                       |
| Law Enforcement Officer on Duty | 1      | 1.96%                       |
| Total Other Relationship        | 25     | 49.02%                      |
| Unknown Relationship            | 5      | 9.80%                       |
| TOTAL                           | 51     | 100.00%                     |



## Homicide

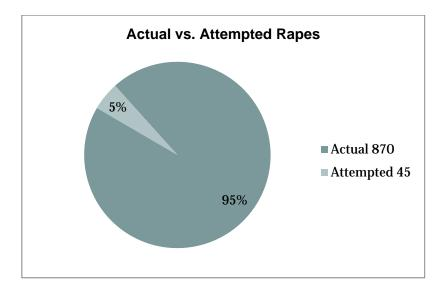
| CIRCUMSTANCES                           |           |            |  |
|---|-----------|------------|--|
| Circumstances                           | Homicides | % of Total |  |
| Domestic Violence                       | 12        | 26.09%     |  |
| Argument                                | 9         | 19.57%     |  |
| Child Abuse                             | 7         | 15.22%     |  |
| Other Felony Involved                   | 4         | 8.70%      |  |
| Unknown                                 | 4         | 8.70%      |  |
| Lover's Quarrel/Triangle                | 3         | 6.52%      |  |
| Murder-Suicide                          | 3         | 6.52%      |  |
| Drug Deal                               | 2         | 4.35%      |  |
| Law Enforcement Officer in Line of Duty | 1         | 2.17%      |  |
| Other Circumstances                     | 1         | 2.17%      |  |
| TOTAL                                   | 46        | 100.00%    |  |



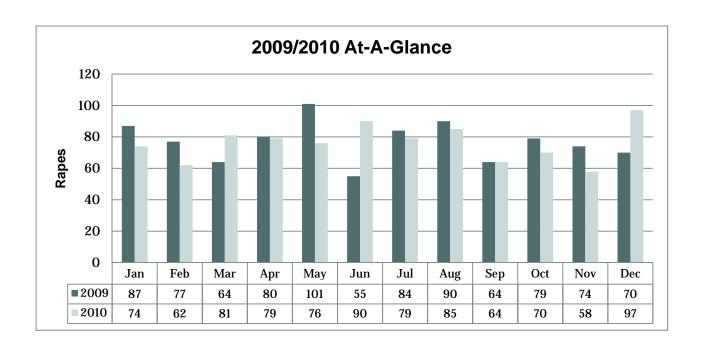
| Homicides by Time of Day |           |            |  |
|--------------------------|-----------|------------|--|
| Time                     | Homicides | % of Total |  |
| 0:00                     | 2         | 4.35%      |  |
| 1:00                     | 2         | 4.35%      |  |
| 2:00                     | 1         | 2.17%      |  |
| 3:00                     | 2         | 4.35%      |  |
| 4:00                     | 0         | 0.00%      |  |
| 5:00                     | 1         | 2.17%      |  |
| 6:00                     | 2         | 4.35%      |  |
| 7:00                     | 0         | 0.00%      |  |
| 8:00                     | 1         | 2.17%      |  |
| 9:00                     | 1         | 2.17%      |  |
| 10:00                    | 0         | 0.00%      |  |
| 11:00                    | 6         | 13.04%     |  |
| 12:00                    | 1         | 2.17%      |  |
| 13:00                    | 2         | 4.35%      |  |
| 14:00                    | 0         | 0.00%      |  |
| 15:00                    | 4         | 8.70%      |  |
| 16:00                    | 3         | 6.52%      |  |
| 17:00                    | 3         | 6.52%      |  |
| 18:00                    | 5         | 10.87%     |  |
| 19:00                    | 0         | 0.00%      |  |
| 20:00                    | 2         | 4.35%      |  |
| 21:00                    | 3         | 6.52%      |  |
| 22:00                    | 2         | 4.35%      |  |
| 23:00                    | 1         | 2.17%      |  |
| Unknown                  | 2         | 4.35%      |  |
| TOTAL                    | 46        | 100.00%    |  |

## Rape

Rape: Forcible rape, as defined in the Uniform Crime Reporting (UCR) Program, is the carnal knowledge of a female forcibly and against her will. Assaults and attempts to commit rape by force or threat of force are also included; however, statutory rape (without force) and other sex offenses are excluded.



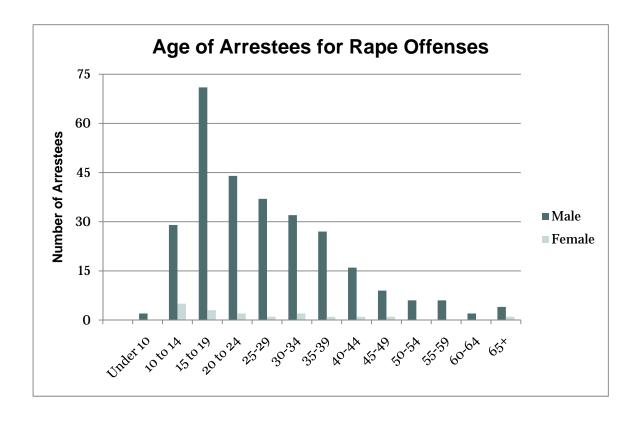
| Rape Offenses Cleared - 2010   |     |  |
|--|-----|--|
| Offenses   | 915 |  |
| Cleared 316  |     |  |
| Clearance Rate 34.54%  |     |  |
| NOTE: An offense cleared in 2010 may have occurred in a previous year. |     |  |



## Rape

| Age and Sex of Arrestees |      |        |       |
|--------------------------|------|--------|-------|
| Age of Arrestee          | Male | Female | Total |
| Under 10                 | 2    | 0      | 2     |
| 10 to 14                 | 29   | 5      | 34    |
| 15 to 19                 | 71   | 3      | 74    |
| 20 to 24                 | 44   | 2      | 46    |
| 25 to 29                 | 37   | 1      | 38    |
| 30 to 34                 | 32   | 2      | 34    |
| 35 to 39                 | 27   | 1      | 28    |
| 40 to 44                 | 16   | 1      | 17    |
| 45 to 49                 | 9    | 1      | 10    |
| 50 to 54                 | 6    | 0      | 6     |
| 55 to 59                 | 6    | 0      | 6     |
| 60 to 64                 | 2    | 0      | 2     |
| 65+                      | 4    | 1      | 5     |
| TOTAL                    | 285  | 17     | 302   |

NOTE: Utah Highway Patrol arrest statistics cannot be broken down by sex; therefore, UHP arrest statistics are not included in this chart.

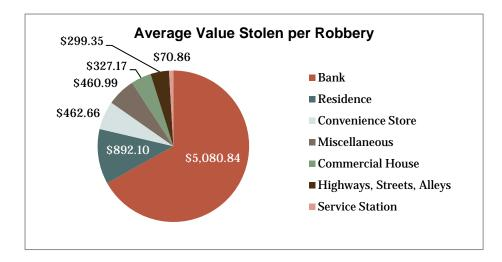


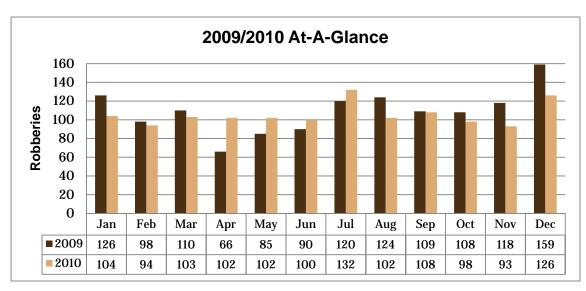
## **Robbery**

Robbery: The Uniform Crime Reporting (UCR) Program defines robbery as the taking or attempting to take anything of value from the care, custody, or control of a person or persons by force or threat of force or violence and/or by putting the victim in fear.

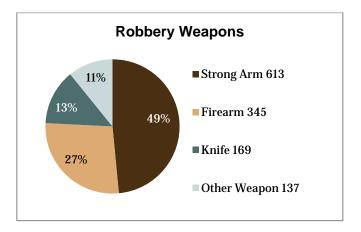
| Robbery Offenses<br>Cleared - 2010                                     |       |  |
|--|-------|--|
| Offenses   | 1,264 |  |
| Cleared 382  |       |  |
| Clearance Rate 30.22%  |       |  |
| NOTE: An offense cleared in 2010 may have occurred in a previous year. |       |  |

| Location of Robbery       | Total<br>Offenses | Value<br>Stolen |
|---------------------------|-------------------|-----------------|
| Bank                      | 49                | \$ 248,961      |
| Commercial House          | 236               | \$ 77,211       |
| Convenience Store         | 160               | \$ 74,025       |
| Highways, Streets, Alleys | 330               | \$ 98,785       |
| Miscellaneous             | 257               | \$ 118,474      |
| Residence                 | 204               | \$ 181,989      |
| Service Station           | 28                | \$ 1,984        |
| TOTAL                     | 1,264             | \$ 801,429      |

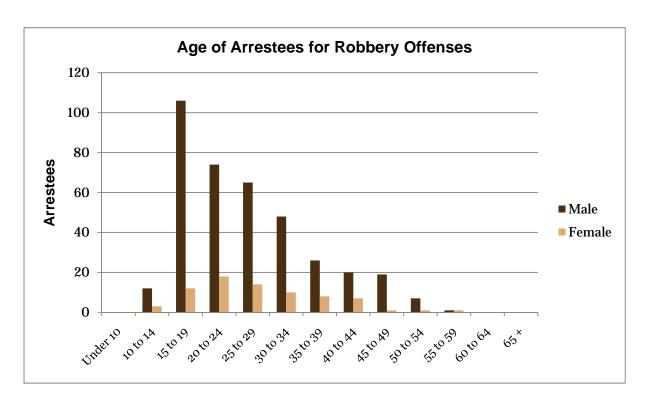




# Robbery



| Age and Sex of Arrestee |      |        |       |
|-------------------------|------|--------|-------|
| Age of<br>Arrestee      | Male | Female | Total |
| Under 10                | 0    | 0      | 0     |
| 10 to 14                | 12   | 3      | 15    |
| 15 to 19                | 106  | 12     | 118   |
| 20 to 24                | 74   | 18     | 92    |
| 25 to 29                | 65   | 14     | 79    |
| 30 to 34                | 48   | 10     | 58    |
| 35 to 39                | 26   | 8      | 34    |
| 40 to 44                | 20   | 7      | 27    |
| 45 to 49                | 19   | 1      | 20    |
| 50 to 54                | 7    | 1      | 8     |
| 55 to 59                | 1    | 1      | 2     |
| 60 to 64                | 0    | 0      | 0     |
| 65+                     | 0    | 0      | 0     |
| TOTAL                   | 378  | 75     | 453   |



NOTE: Utah Highway Patrol arrest statistics cannot be broken down by sex; therefore, UHP arrest statistics are not included in this chart.

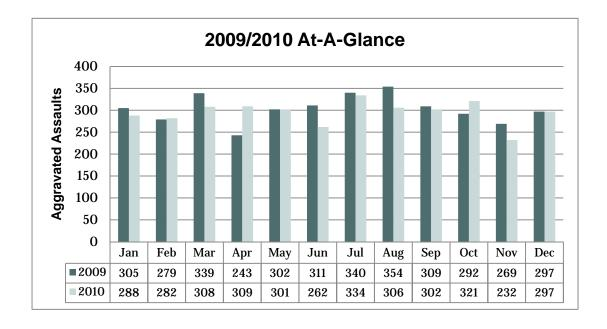
## **Aggravated Assault**

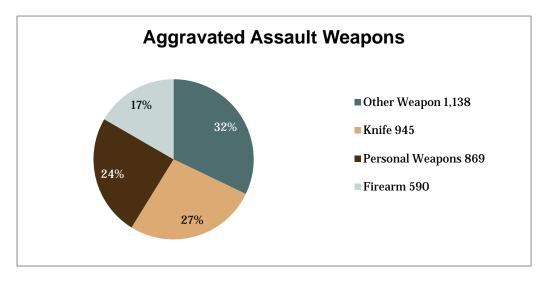
Aggravated Assault: An unlawful attack by one person upon another wherein the offender uses a weapon or displays it in a threatening manner, or the victim suffers obvious severe or aggravated bodily injury involving apparent broken bones, loss of teeth, possible internal injury, severe laceration, or loss of consciousness.

| Aggravated vs. Simple Assaults |        |
|--------------------------------|--------|
| Aggravated Assaults 3,542      |        |
| Simple Assaults                | 27,880 |
| TOTAL ASSAULTS                 | 31,422 |

| Aggravated Assault Offenses<br>Cleared - 2010 |       |  |
|---|-------|--|
| Offenses                                      | 3,542 |  |
| Cleared 1,739                                 |       |  |
| Clearance Rate 49.10%                         |       |  |

NOTE: An offense cleared in 2010 may have occurred in a previous year.

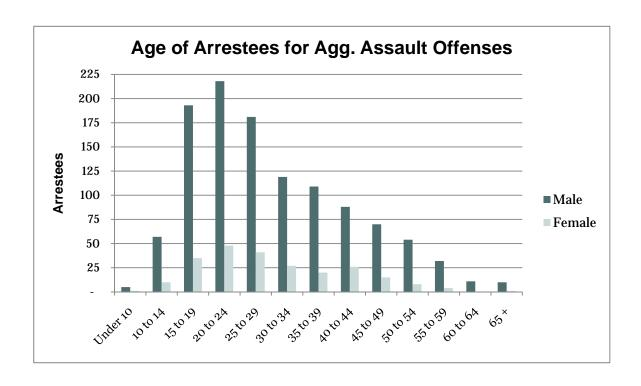




# **Aggravated Assault**

| Age and Sex of Arrestees |       |        |       |
|--------------------------|-------|--------|-------|
| Age of Arrestee          | Male  | Female | Total |
| Under 10                 | 5     | 1      | 6     |
| 10 to 14                 | 57    | 10     | 67    |
| 15 to 19                 | 193   | 35     | 228   |
| 20 to 24                 | 218   | 48     | 266   |
| 25 to 29                 | 181   | 41     | 222   |
| 30 to 34                 | 119   | 27     | 146   |
| 35 to 39                 | 109   | 20     | 129   |
| 40 to 44                 | 88    | 26     | 114   |
| 45 to 49                 | 70    | 15     | 85    |
| 50 to 54                 | 54    | 8      | 62    |
| 55 to 59                 | 32    | 4      | 36    |
| 60 to 64                 | 11    | 0      | 11    |
| 65+                      | 10    | 1      | 11    |
| TOTAL                    | 1,147 | 236    | 1,383 |

NOTE: Utah Highway Patrol arrest statistics cannot be broken down by sex; therefore, UHP arrest statistics are not included in this chart.

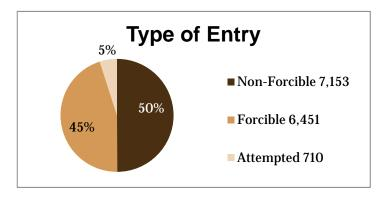


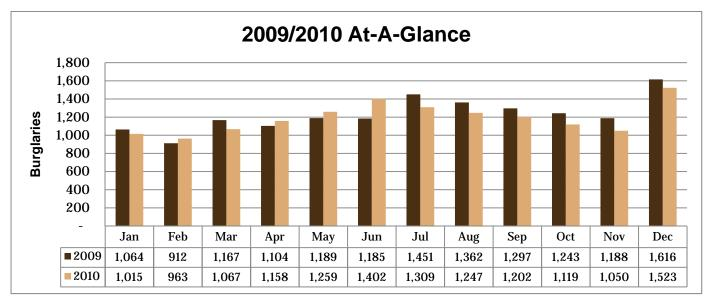
# **Burglary**

The unlawful entry into a building or other structure with the intent to commit a felony or a theft.

| Burglary Offenses Cleared - 2010 |        |
|----------------------------------|--------|
| Offenses                         | 14,314 |
| Cleared                          | 1,410  |
| Clearance Rate                   | 9.85%  |
|                                  |        |

NOTE: An offense cleared in 2010 may have occurred in a previous year.



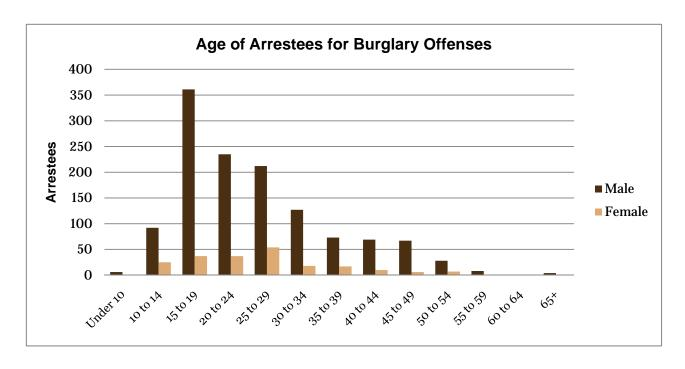


| Premises and Time of Day | Offenses | Value Stolen  |
|--------------------------|----------|---------------|
| Residence                |          |               |
| Residence - Day          | 5,688    | \$ 9,564,735  |
| Residence - Night        | 3,586    | \$ 6,191,904  |
| Residence - Unknown      | 499      | \$ 756,124    |
| Residence Total          | 9,773    | \$ 16,512,763 |
|                          |          |               |
| Non-Residence            |          |               |
| Non-Residence - Day      | 2,308    | \$ 4,316,527  |
| Non-Residence - Night    | 1,927    | \$ 2,582,843  |
| Non-Residence - Unknown  | 306      | \$ 424,538    |
| Non-Residence Total      | 4,541    | \$ 7,323,908  |
|                          |          |               |
| GRAND TOTAL              | 14,314   | \$ 23,836,671 |

# **Burglary**

| Age and Sex of Arrestees |       |        |       |  |
|--------------------------|-------|--------|-------|--|
| Age of Arrestee          | Male  | Female | Total |  |
| Under 10                 | 6     | 0      | 6     |  |
| 10 to 14                 | 92    | 25     | 117   |  |
| 15 to 19                 | 361   | 37     | 398   |  |
| 20 to 24                 | 235   | 37     | 272   |  |
| 25 to 29                 | 212   | 54     | 266   |  |
| 30 to 34                 | 127   | 18     | 145   |  |
| 35 to 39                 | 73    | 17     | 90    |  |
| 40 to 44                 | 69    | 10     | 79    |  |
| 45 to 49                 | 67    | 6      | 73    |  |
| 50 to 54                 | 28    | 7      | 35    |  |
| 55 to 59                 | 8     | 0      | 8     |  |
| 60 to 64                 | 1     | 1      | 2     |  |
| 65+                      | 4     | 0      | 4     |  |
| TOTAL                    | 1,283 | 212    | 1,495 |  |

NOTE: Utah Highway Patrol arrest statistics cannot be broken down by sex; therefore, UHP arrest statistics are not included in this chart.

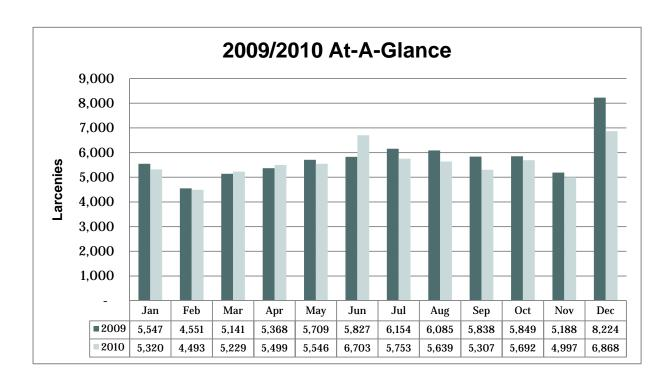


## Larceny

Larceny/Theft: The unlawful taking, carrying, leading, or riding away of property from the possession or constructive possession of another.

| Larceny/Theft<br>Cleared -   |        |  |  |
|--|--------|--|--|
| Offenses   | 67,046 |  |  |
| Cleared  | 16,868 |  |  |
| Clearance Rate   | 25.16% |  |  |
| NOTE: An offense cleared in 2010 may have occurred in a previous year. |        |  |  |

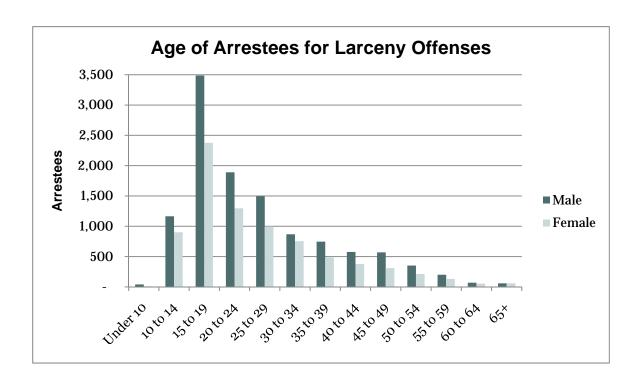
| Larceny Type                | Offenses | Values        |
|-----------------------------|----------|---------------|
| All Other                   | 21,279   | \$ 18,691,340 |
| Bicycles                    | 3,040    | \$ 1,362,978  |
| Coin Machines               | 82       | \$ 50,636     |
| From Buildings              | 6,057    | \$ 6,281,415  |
| From Motor Vehicles         | 19,524   | \$ 9,851,532  |
| Pocket Picking              | 134      | \$ 42,313     |
| Purse Snatching             | 466      | \$ 147,304    |
| Shoplifting                 | 13,777   | \$ 1,485,023  |
| Vehicle Parts & Accessories | 2,687    | \$ 972,607    |
| TOTAL                       | 67,046   | \$ 38,885,148 |



## Larceny

| Age and Sex of Arrestees |        |        |        |  |
|--------------------------|--------|--------|--------|--|
| Age of Arrestee          | Male   | Female | Total  |  |
| Under 10                 | 40     | 12     | 52     |  |
| 10 to 14                 | 1,165  | 901    | 2,066  |  |
| 15 to 19                 | 3,486  | 2,377  | 5,863  |  |
| 20 to 24                 | 1,891  | 1,297  | 3,188  |  |
| 25 to 29                 | 1,496  | 998    | 2,494  |  |
| 30 to 34                 | 868    | 753    | 1,621  |  |
| 35 to 39                 | 747    | 488    | 1,235  |  |
| 40 to 44                 | 577    | 379    | 956    |  |
| 45 to 49                 | 570    | 310    | 880    |  |
| 50 to 54                 | 352    | 213    | 565    |  |
| 55 to 59                 | 200    | 132    | 332    |  |
| 60 to 64                 | 70     | 54     | 124    |  |
| 65+                      | 59     | 59     | 118    |  |
| TOTAL                    | 11,521 | 7,973  | 19,494 |  |

NOTE: Utah Highway Patrol arrest statistics cannot be broken down by sex; therefore, UHP arrest statistics are not included in this chart.



### **Motor Vehicle Theft**

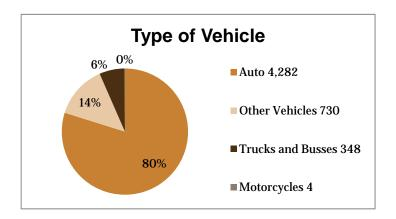
Motor Vehicle Theft: The theft of a motor vehicle. A motor vehicle is defined as: "A self-propelled vehicle that runs on land surface and not on rails; for example, sport utility vehicles, automobiles, trucks, buses, motorcycles, motor scooters, all-terrain vehicles."

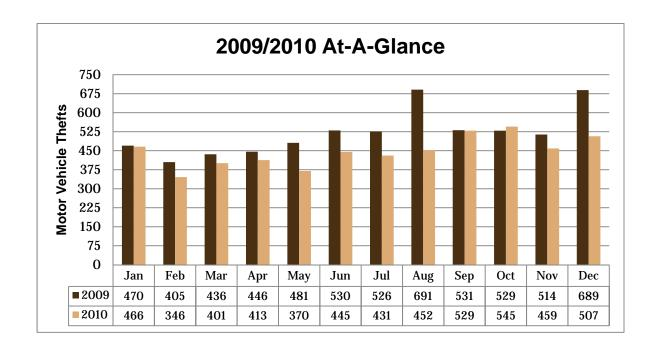
| Motor Vehicle Theft Offenses<br>Cleared - 2010 |       |  |  |
|--|-------|--|--|
| Offenses                                       | 5,364 |  |  |
| Cleared 400                                    |       |  |  |
| Clearance Rate 7.46%                           |       |  |  |
| NOTE: An offense cleared in                    |       |  |  |

NOTE: An offense cleared in 2010 may have occurred in a previous year.

| Value of Motor Vehicles Stolen and Recovered - 2010 |               |  |
|---|---------------|--|
| Stolen  | \$ 20,396,090 |  |
| Recovered   | \$ 13,806,208 |  |
| Percent Recovered                                   | 67.69%        |  |
|   |               |  |

NOTE: A vehicle recovered in 2010 may have been stolen in a previous year.

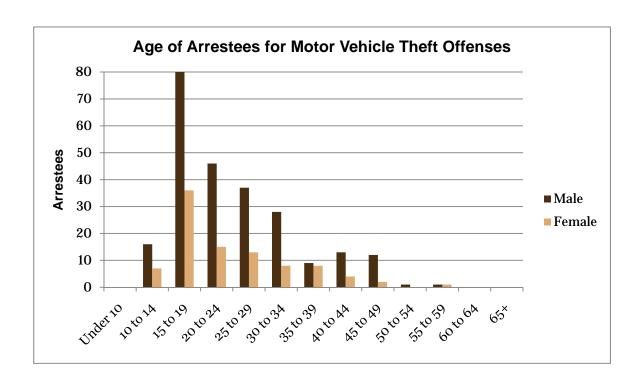




## **Motor Vehicle Theft**

| Age and Sex of Arrestees |      |        |       |  |
|--------------------------|------|--------|-------|--|
| Age of Arrestee          | Male | Female | Total |  |
| Under 10                 | 0    | 0      | 0     |  |
| 10 to 14                 | 16   | 7      | 23    |  |
| 15 to 19                 | 80   | 36     | 116   |  |
| 20 to 24                 | 46   | 15     | 61    |  |
| 25 to 29                 | 37   | 13     | 50    |  |
| 30 to 34                 | 28   | 8      | 36    |  |
| 35 to 39                 | 9    | 8      | 17    |  |
| 40 to 44                 | 13   | 4      | 17    |  |
| 45 to 49                 | 12   | 2      | 14    |  |
| 50 to 54                 | 1    | 0      | 1     |  |
| 55 to 59                 | 1    | 1      | 2     |  |
| 60 to 64                 | 0    | 0      | 0     |  |
| 65+                      | 0    | 0      | 0     |  |
| TOTAL                    | 243  | 94     | 337   |  |

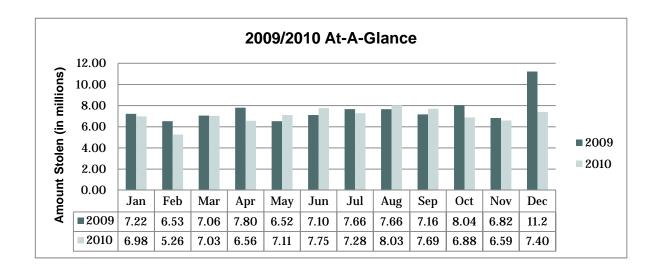
NOTE: Utah Highway Patrol arrest statistics cannot be broken down by sex; therefore, UHP arrest statistics are not included in this chart.



# **Property Stolen and Recovered**

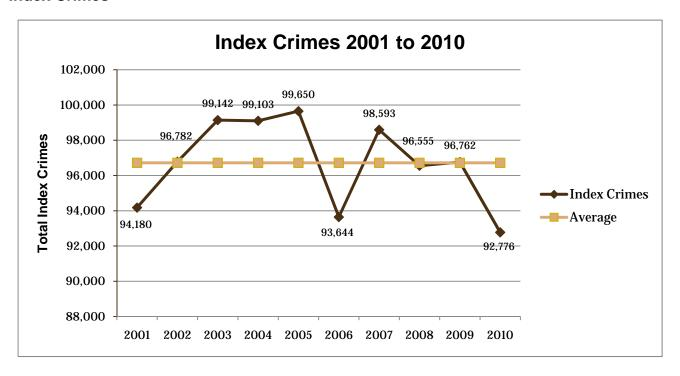
| Dollar Amount Stolen by Month |              |              |                            |  |
|-------------------------------|--------------|--------------|----------------------------|--|
| Month                         | 2009         | 2010         | Difference<br>(Percentage) |  |
| Jan                           | \$7,220,307  | \$6,986,106  | 3.4%                       |  |
| Feb                           | \$6,531,293  | \$5,265,562  | 24.0%                      |  |
| Mar                           | \$7,060,468  | \$7,032,697  | 0.4%                       |  |
| Apr                           | \$7,805,300  | \$6,564,397  | 18.9%                      |  |
| May                           | \$6,525,033  | \$7,111,101  | 9.0%                       |  |
| Jun                           | \$7,108,661  | \$7,757,391  | 9.1%                       |  |
| Jul                           | \$7,667,683  | \$7,283,565  | 5.3%                       |  |
| Aug                           | \$7,663,656  | \$8,033,325  | 4.8%                       |  |
| Sep                           | \$7,168,614  | \$7,699,151  | 7.4%                       |  |
| Oct                           | \$8,042,212  | \$6,881,625  | 16.9%                      |  |
| Nov                           | \$6,827,066  | \$6,593,237  | 3.5%                       |  |
| Dec                           | \$11,221,492 | \$7,404,424  | 51.6%                      |  |
| Total                         | \$90,841,785 | \$84,612,581 | 7.4%                       |  |

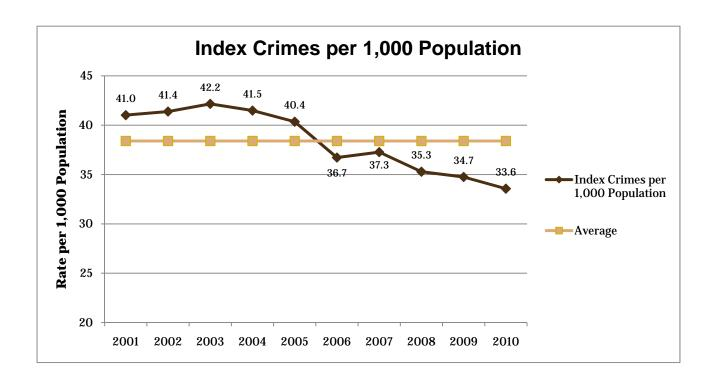
| Recovery Rate for Stolen<br>Property - 2010                              |               |  |  |  |
|--|---------------|--|--|--|
| Stolen   | \$ 84,612,581 |  |  |  |
| Recovered \$ 18,276,969  |               |  |  |  |
| Recovery Rate 21.60%   |               |  |  |  |
| NOTE: Property recovered in 2010 may have been stolen in a previous year |               |  |  |  |



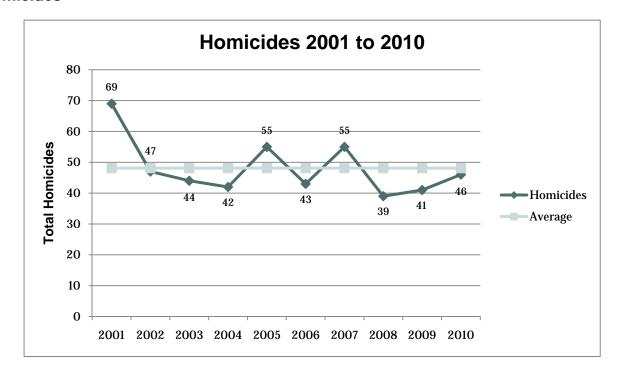
| Type and Value of Property Stolen - 2010 |              |              |               |  |
|--|--------------|--------------|---------------|--|
| Property Category                        | Stolen       | Recovered    | Recovery Rate |  |
| Clothing and Furs                        | \$1,055,603  | \$173,852    | 16.47%        |  |
| Consumable Goods                         | \$1,430,467  | \$61,404     | 4.29%         |  |
| Currency, Notes, Etc.                    | \$7,345,452  | \$247,149    | 3.36%         |  |
| Firearms                                 | \$835,644    | \$93,689     | 11.21%        |  |
| Household Goods                          | \$1,920,487  | \$112,540    | 5.86%         |  |
| Jewelry and Precious Metals              | \$9,395,819  | \$633,460    | 6.74%         |  |
| Livestock                                | \$78,756     | \$2,770      | 3.52%         |  |
| Locally Stolen Motor Vehicles            | \$20,396,090 | \$13,806,208 | 67.69%        |  |
| Miscellaneous                            | \$30,020,268 | \$2,381,705  | 7.93%         |  |
| Office Equipment                         | \$6,126,967  | \$384,306    | 6.27%         |  |
| Televisions, Radios, Stereos             | \$6,007,028  | \$379,886    | 6.32%         |  |
| TOTAL                                    | \$84,612,581 | \$18,276,969 | 21.60%        |  |

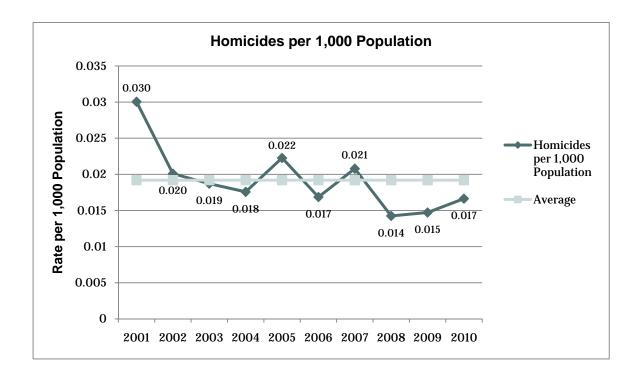
### **Index Crimes**



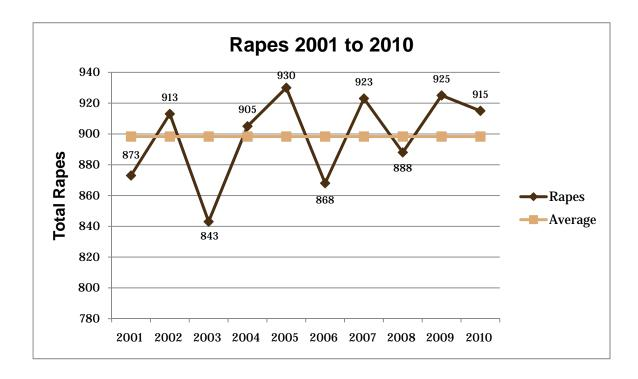


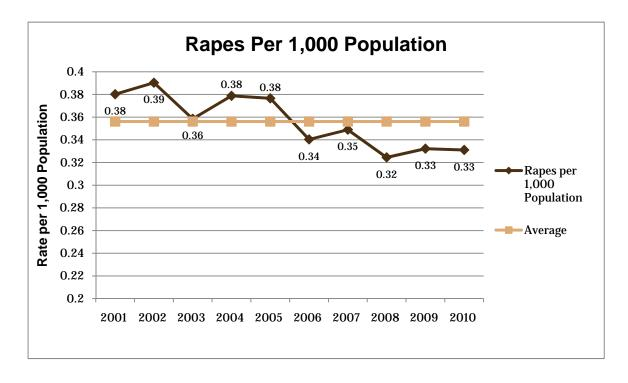
### **Homicides**



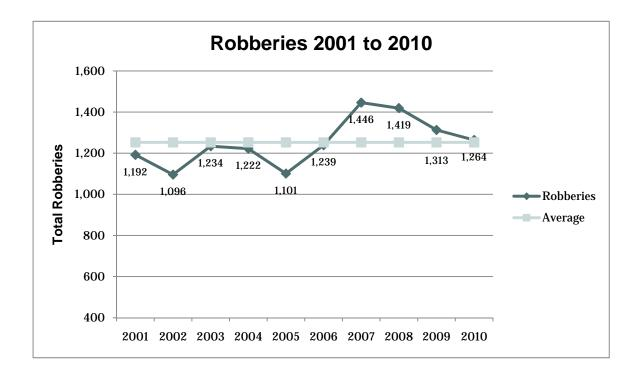


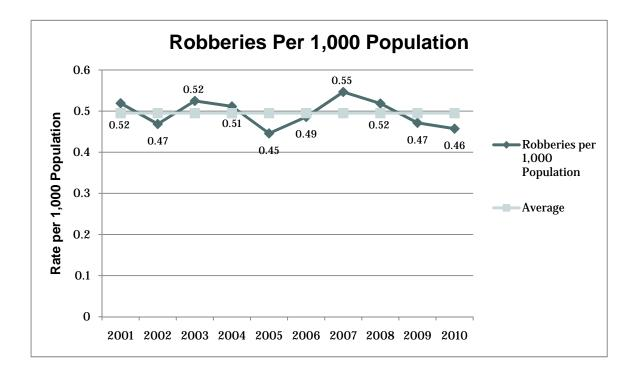
## **Rapes**



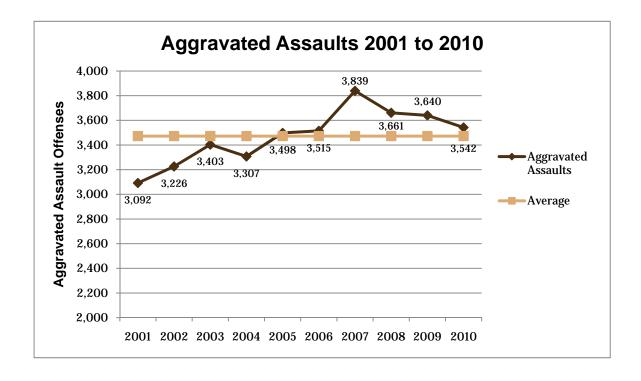


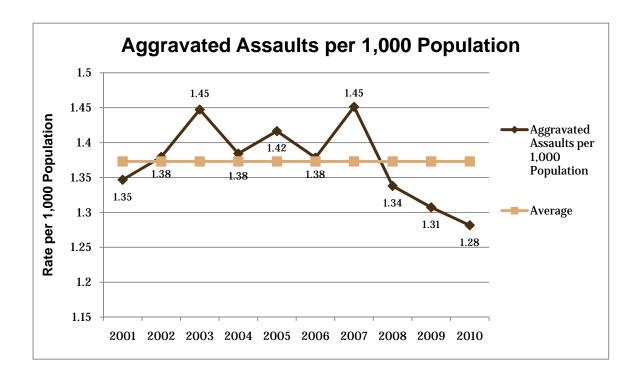
### **Robberies**



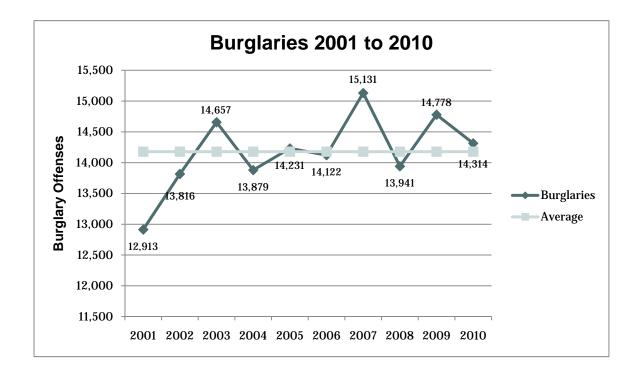


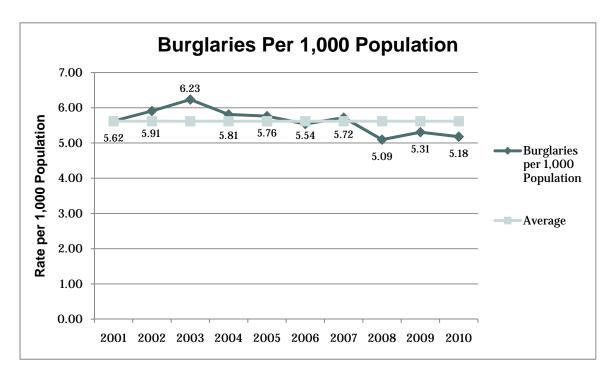
### **Aggravated Assaults**



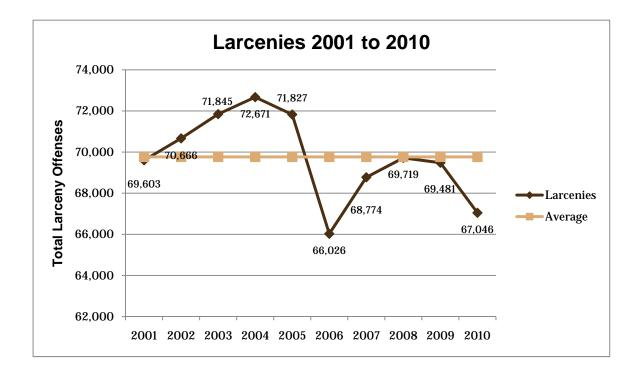


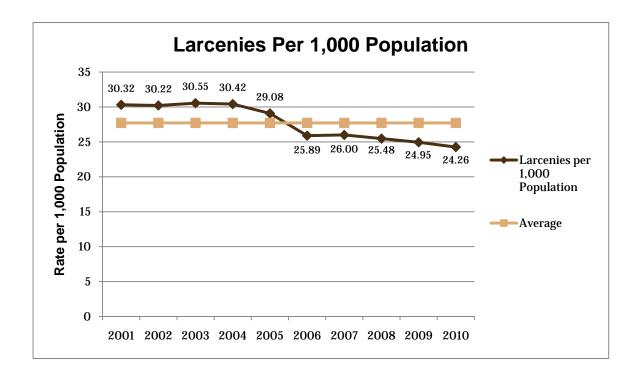
## **Burglaries**



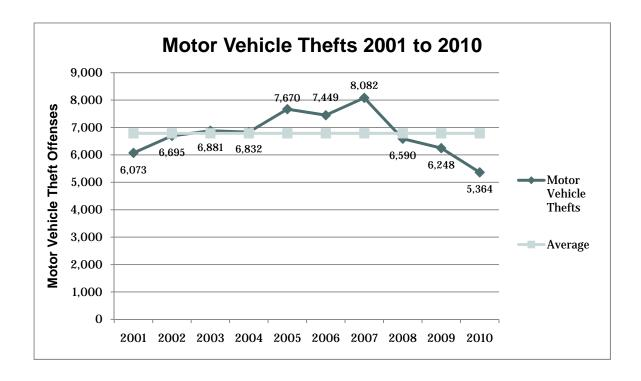


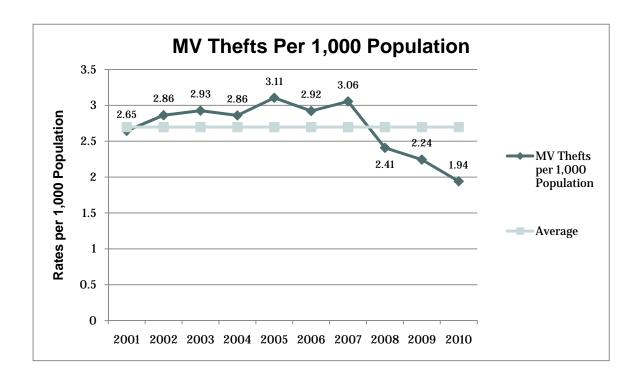
#### Larcenies





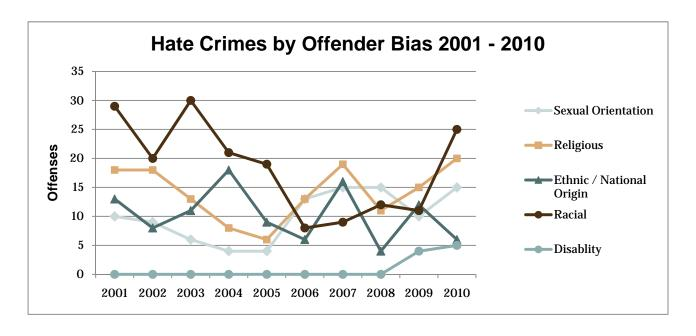
#### **Motor Vehicle Thefts**



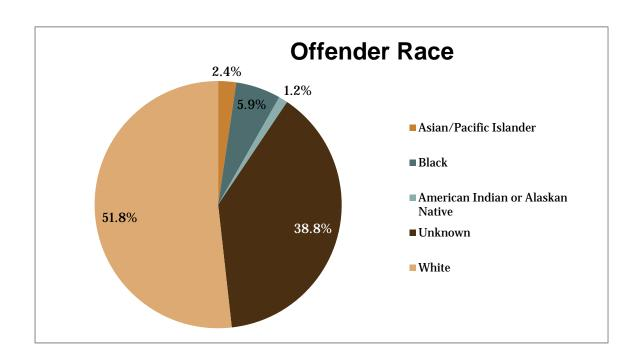


#### **Hate Crimes**

A criminal offense committed against a person or property which is motivated, in whole or in part, by the offender's bias against a race, religion, ethnic/national origin group, sexual orientation group, or disability.



NOTE: Statistics for crimes motivated by a bias against a disability were not gathered until 2009.



# **Hate Crimes**

| Hate Crimes by Agency and Offense        |                       |                            |                       |              |                |                       |                |
|--|-----------------------|----------------------------|-----------------------|--------------|----------------|-----------------------|----------------|
| Agency                                   | Aggravated<br>Assault | Destruction of<br>Property | Disorderly<br>Conduct | Intimidation | Simple Assault | All Other<br>Offenses | Total Offenses |
| Bluffdale PD                             | 0                     | 2                          | 0                     | 0            | 0              | 0                     | 2              |
| Bountiful PD                             | 1                     | 3                          | 0                     | 0            | 1              | 1                     | 6              |
| Davis County Sheriff                     | 0                     | 1                          | 0                     | 0            | 0              | 0                     | 1              |
| Draper PD                                | 0                     | 2                          | 0                     | 0            | 1              | 0                     | 3              |
| Farmington PD                            | 0                     | 0                          | 0                     | 0            | 0              | 1                     | 1              |
| Layton PD                                | 0                     | 2                          | 0                     | 1            | 0              | 2                     | 5              |
| Midvale PD                               | 0                     | 0                          | 0                     | 0            | 1              | 0                     | 1              |
| Murray PD                                | 1                     | 2                          | 0                     | 0            | 0              | 2                     | 5              |
| Ogden PD                                 | 0                     | 0                          | 0                     | 0            | 0              | 1                     | 1              |
| Pleasant Grove PD                        | 0                     | 0                          | 0                     | 0            | 0              | 1                     | 1              |
| Price PD                                 | 0                     | 1                          | 0                     | 0            | 1              | 1                     | 3              |
| Provo PD                                 | 0                     | 0                          | 0                     | 0            | 2              | 0                     | 2              |
| Salt Lake City PD                        | 0                     | 0                          | 0                     | 0            | 2              | 0                     | 2              |
| Sandy PD                                 | 0                     | 1                          | 0                     | 0            | 0              | 0                     | 1              |
| Saratoga Springs PD                      | 0                     | 1                          | 0                     | 0            | 0              | 0                     | 1              |
| South Jordan PD                          | 0                     | 0                          | 0                     | 0            | 0              | 1                     | 1              |
| South Salt Lake PD                       | 0                     | 0                          | 0                     | 0            | 1              | 2                     | 3              |
| St. George PD                            | 0                     | 0                          | 0                     | 0            | 1              | 0                     | 1              |
| Summit County Sheriff                    | 0                     | 2                          | 0                     | 0            | 0              | 0                     | 2              |
| Syracuse PD                              | 0                     | 0                          | 0                     | 0            | 1              | 0                     | 1              |
| Tooele PD                                | 0                     | 2                          | 0                     | 0            | 4              | 3                     | 9              |
| Uintah County Sheriff                    | 0                     | 0                          | 0                     | 0            | 1              | 0                     | 1              |
| Unified Police Dept of Greater Salt Lake | 0                     | 0                          | 0                     | 0            | 0              | 1                     | 1              |
| Utah County Sheriff                      | 0                     | 1                          | 0                     | 0            | 0              | 0                     | 1              |
| Utah State University PD                 | 0                     | 1                          | 0                     | 0            | 0              | 1                     | 2              |
| Utah Transit Authority DPS               | 0                     | 0                          | 0                     | 0            | 1              | 2                     | 3              |
| Vernal PD                                | 0                     | 1                          | 0                     | 0            | 0              | 0                     | 1              |
| Washington County Sheriff                | 0                     | 1                          | 0                     | 1            | 2              | 0                     | 4              |
| West Jordan PD                           | 0                     | 0                          | 0                     | 0            | 0              | 2                     | 2              |
| West Valley PD                           | 0                     | 0                          | 0                     | 1            | 1              | 1                     | 3              |
| Woods Cross PD                           | 0                     | 0                          | 0                     | 0            | 1              | 0                     | 1              |
| TOTAL                                    | 2                     | 23                         | 0                     | 3            | 21             | 22                    | 71             |

# **Incident Based Reporting**

Introduction – What is Incident Based Reporting?

The National Incident Based Reporting System (NIBRS) is an updated method of collecting crime data within the UCR program. It was designed to provide more comprehensive data for the management of crime in our society. In an incident based reporting (IBR) system, computer technology is used to collect more detailed information about the crimes that occur. The availability of detailed information about criminal activity, stored in a computer data base, makes the analysis of criminal activity a viable tool for law enforcement administrators and other public officials.

The Utah Incident Based Reporting System was implemented in 1991; 69 agencies submitted IBR data for this report. The data accepted by the Utah repository is also forwarded to the NIBRS repository where the FBI uses it to depict criminal activity nationwide.

The data from the IBR system is not directly comparable to the data from the summary based reports. Information about each incident and arrest is collected for 22 offense categories comprised of 46 Group A offenses. All offenses that occur in a criminal episode are reported, not just the most serious. Only arrest data is collected for 11 Group B crimes.

Converting to IBR takes a lot of planning, work, and patience. It also requires enough foresight to see the value of accurate, detailed crime data in understanding and managing this serious problem. The agencies that submit NIBRS data to BCI are listed on the following page. BCI appreciates these agencies which have made the commitment to participate in the NIBRS program:

# **Incident Based Reporting**

Agencies submitting NIBRS data to BCI:

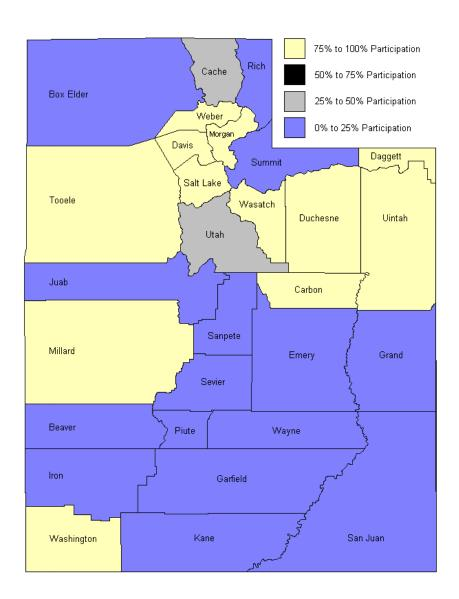
| Agency                     |
|----------------------------|
| Bluffdale PD (6 months)    |
| Bountiful PD               |
| BYU PD                     |
| Cache-Rich Drug Task Force |
| Carbon County Sheriff      |
| Centerville PD             |
| Clearfield PD              |
| Clinton PD                 |
| Daggett County Sheriff     |
| Davis County Sheriff       |
| Davis County Task Force    |
| Draper PD                  |
| Duchesne County Sheriff    |
| Farmington PD              |
| Grantsville PD             |
| Heber City PD              |
| Helper PD                  |
| Hurricane PD               |
| Ivins City Public Safety   |
| Kaysville PD               |
| Layton PD                  |
| Lindon PD                  |
| Logan PD                   |
| Midvale PD                 |
| Millard County Sheriff     |
| Morgan County Sheriff      |
| Murray PD                  |
| Naples PD                  |
| North Ogden PD             |
| North Salt Lake PD         |
| Ogden PD                   |
| Pleasant Grove PD          |
| Price PD                   |
| Provo PD                   |
| Riverdale PD               |

| Agency                                   |
|--|
| Roosevelt PD                             |
| Roy PD                                   |
| Salt Lake City PD                        |
| Sandy PD                                 |
| Saratoga Springs PD                      |
| South Jordan PD                          |
| South Ogden PD                           |
| South Salt Lake PD                       |
| Southern Utah University PD              |
| Spanish Fork PD                          |
| St. George PD                            |
| Sunset PD                                |
| Syracuse PD                              |
| Taylorsville PD                          |
| Tooele County Sheriff                    |
| Tooele PD                                |
| Tremonton PD                             |
| Uintah County Sheriff                    |
| Unified Police Dept of Greater Salt Lake |
| USU PD                                   |
| Utah County Sheriff                      |
| Utah State Parks & Recreation (1 month)  |
| Utah Transit Authority DPS               |
| Vernal PD                                |
| Wasatch County Sheriff                   |
| Washington City PD                       |
| Washington County Sheriff                |
| Weber County Sheriff                     |
| Wellington PD                            |
| West Bountiful PD                        |
| West Jordan PD                           |
| West Valley PD                           |
| Wildlife Resources (4 months)            |
| Woods Cross PD                           |

# **Incident Based Reporting by County**

Percentage of County Agencies Submitting NIBRS data to BCI:

| County         | NIBRS Participation |
|----------------|---------------------|
| Beaver         | 0.00%               |
| Box Elder      | 15.30%              |
| Cache          | 42.76%              |
| Carbon         | 93.92%              |
| Daggett        | 100.00%             |
| Davis          | 100.00%             |
| Duchesne       | 100.00%             |
| Emery          | 0.00%               |
| Garfield       | 0.00%               |
| Grand          | 0.00%               |
| Iron           | 0.00%               |
| Juab           | 0.00%               |
| Kane           | 0.00%               |
| Millard        | 100.00%             |
| Morgan         | 100.00%             |
| Piute          | 0.00%               |
| Rich           | 0.00%               |
| Salt Lake      | 96.72%              |
| San Juan       | 0.00%               |
| Sanpete        | 0.00%               |
| Sevier         | 0.00%               |
| Summit         | 0.00%               |
| Tooele         | 98.94%              |
| Uintah         | 100.00%             |
| Utah           | 47.82%              |
| Wasatch        | 100.00%             |
| Washington     | 89.76%              |
| Wayne          | 0.00%               |
| Weber          | 94.14%              |
| STATE<br>TOTAL | 76.79%              |



## **Incident Based Reporting – Crimes Against Persons**

In this table certain crimes against people are counted together. The following indicates what offenses are counted for that category (see glossary for definitions of the offenses):

Assault Offenses: Counts the offenses of aggravated assault and simple assault.

Sex Offenses – Forcible: Counts the offenses of forcible rape, forcible sodomy, sexual assault with an object and forcible fondling.

Sex Offenses – Non-Forcible: Counts the offenses of incest and statutory rape.

| Crin                       | nes Agains          | st Person            | s                         |                            |                                |                           |
|----------------------------|---------------------|----------------------|---------------------------|----------------------------|--------------------------------|---------------------------|
| Agency                     | Assault<br>Offenses | Homicide<br>Offenses | Kidnapping /<br>Abduction | Sex Offenses -<br>Forcible | Sex Offenses –<br>Non-forcible | Crimes Against<br>Persons |
| Bluffdale PD*              | 29                  | 0                    | 0                         | 1                          | 0                              | 30                        |
| Bountiful PD               | 237                 | 2                    | 3                         | 41                         | 4                              | 287                       |
| BYU PD                     | 16                  | 0                    | 0                         | 1                          | 0                              | 17                        |
| Cache-Rich Drug Task Force | 1                   | 0                    | 0                         | 0                          | 0                              | 1                         |
| Carbon County Sheriff      | 48                  | 0                    | 0                         | 6                          | 0                              | 54                        |
| Centerville PD             | 48                  | 0                    | 5                         | 18                         | 0                              | 71                        |
| Clearfield PD              | 290                 | 0                    | 2                         | 68                         | 0                              | 360                       |
| Clinton PD                 | 112                 | 0                    | 1                         | 15                         | 5                              | 133                       |
| Daggett County Sheriff     | 0                   | 0                    | 0                         | 0                          | 0                              | 0                         |
| Davis County Sheriff       | 118                 | 0                    | 4                         | 16                         | 1                              | 139                       |
| Davis County Task Force    | 1                   | 0                    | 0                         | 0                          | 0                              | 1                         |
| Draper PD                  | 153                 | 0                    | 4                         | 32                         | 2                              | 191                       |
| Duchesne County Sheriff    | 69                  | 0                    | 1                         | 13                         | 5                              | 88                        |
| Farmington PD              | 47                  | 0                    | 0                         | 7                          | 0                              | 54                        |
| Grantsville PD             | 58                  | 0                    | 0                         | 9                          | 0                              | 67                        |
| Heber City PD              | 25                  | 0                    | 0                         | 8                          | 0                              | 33                        |
| Helper PD                  | 11                  | 0                    | 0                         | 1                          | 0                              | 12                        |
| Hurricane PD               | 71                  | 0                    | 3                         | 2                          | 0                              | 76                        |
| Ivins City Public Safety   | 32                  | 0                    | 0                         | 7                          | 1                              | 40                        |
| Kaysville PD               | 102                 | 0                    | 0                         | 26                         | 1                              | 129                       |
| Layton PD                  | 665                 | 3                    | 11                        | 102                        | 11                             | 792                       |
| Lindon PD                  | 49                  | 0                    | 3                         | 13                         | 0                              | 65                        |
| Logan PD                   | 185                 | 0                    | 0                         | 35                         | 0                              | 220                       |
| Midvale PD                 | 624                 | 1                    | 13                        | 61                         | 0                              | 699                       |
| Millard County Sheriff     | 97                  | 1                    | 2                         | 10                         | 2                              | 112                       |
| Morgan County Sheriff      | 16                  | 0                    | 0                         | 7                          | 0                              | 23                        |
| Murray PD                  | 656                 | 0                    | 4                         | 78                         | 0                              | 738                       |
| Naples PD                  | 9                   | 0                    | 0                         | 3                          | 0                              | 12                        |
| North Ogden PD             | 59                  | 0                    | 1                         | 16                         | 0                              | 76                        |
| North Salt Lake PD         | 113                 | 0                    | 1                         | 4                          | 1                              | 119                       |
| Ogden PD                   | 2,069               | 2                    | 56                        | 112                        | 17                             | 2,256                     |
| Pleasant Grove PD          | 131                 | 0                    | 7                         | 36                         | 4                              | 178                       |
| Price PD                   | 98                  | 0                    | 2                         | 9                          | 3                              | 112                       |
| Provo PD                   | 795                 | 2                    | 70                        | 141                        | 14                             | 1,022                     |

| Crin                                       | nes Agains          | st Person            | s                         |                            |                                |                           |
|--|---------------------|----------------------|---------------------------|----------------------------|--------------------------------|---------------------------|
| Agency                                     | Assault<br>Offenses | Homicide<br>Offenses | Kidnapping /<br>Abduction | Sex Offenses -<br>Forcible | Sex Offenses –<br>Non-forcible | Crimes Against<br>Persons |
| Riverdale PD                               | 113                 | 0                    | 1                         | 4                          | 0                              | 118                       |
| Roosevelt PD                               | 48                  | 0                    | 0                         | 12                         | 4                              | 64                        |
| Roy PD                                     | 322                 | 1                    | 20                        | 50                         | 4                              | 397                       |
| Salt Lake City PD                          | 4,679               | 8                    | 86                        | 328                        | 23                             | 5,124                     |
| Sandy PD                                   | 850                 | 1                    | 11                        | 89                         | 6                              | 957                       |
| Saratoga Springs PD                        | 95                  | 1                    | 7                         | 24                         | 2                              | 129                       |
| South Jordan PD                            | 254                 | 0                    | 5                         | 26                         | 1                              | 286                       |
| South Ogden PD                             | 91                  | 0                    | 8                         | 13                         | 0                              | 112                       |
| South Salt Lake PD                         | 702                 | 5                    | 4                         | 67                         | 4                              | 782                       |
| Southern Utah University PD                | 0                   | 0                    | 0                         | 0                          | 0                              | 0                         |
| Spanish Fork PD                            | 45                  | 0                    | 2                         | 20                         | 2                              | 69                        |
| St. George PD                              | 535                 | 0                    | 23                        | 47                         | 2                              | 607                       |
| Sunset PD                                  | 68                  | 0                    | 0                         | 1                          | 0                              | 69                        |
| Syracuse PD                                | 128                 | 0                    | 6                         | 15                         | 9                              | 158                       |
| Taylorsville PD                            | 827                 | 2                    | 3                         | 83                         | 5                              | 920                       |
| Tooele County Sheriff                      | 97                  | 0                    | 9                         | 22                         | 0                              | 128                       |
| Tooele PD                                  | 456                 | 0                    | 20                        | 51                         | 6                              | 533                       |
| Tremonton PD                               | 3                   | 0                    | 0                         | 0                          | 0                              | 3                         |
| Uintah County Sheriff                      | 131                 | 0                    | 3                         | 30                         | 7                              | 171                       |
| Unified Police Dept of Greater Salt Lake** | 2,166               | 4                    | 12                        | 263                        | 18                             | 2,463                     |
| Utah County Sheriff                        | 131                 | 0                    | 5                         | 27                         | 2                              | 165                       |
| Utah State Parks And Recreation            | 2                   | 0                    | 0                         | 0                          | 0                              | 2                         |
| Utah State University PD                   | 7                   | 0                    | 0                         | 1                          | 0                              | 8                         |
| Utah Transit Authority DPS                 | 73                  | 0                    | 0                         | 3                          | 0                              | 76                        |
| Vernal PD                                  | 135                 | 0                    | 0                         | 20                         | 9                              | 164                       |
| Wasatch County Sheriff                     | 43                  | 0                    | 0                         | 17                         | 0                              | 60                        |
| Washington City PD                         | 197                 | 0                    | 5                         | 15                         | 1                              | 218                       |
| Washington County Sheriff                  | 107                 | 0                    | 7                         | 15                         | 0                              | 129                       |
| Weber County Sheriff                       | 345                 | 1                    | 11                        | 46                         | 11                             | 414                       |
| Wellington PD                              | 8                   | 0                    | 0                         | 0                          | 0                              | 8                         |
| West Bountiful PD                          | 51                  | 0                    | 0                         | 7                          | 0                              | 58                        |
| West Jordan PD                             | 1,037               | 1                    | 22                        | 113                        | 10                             | 1,183                     |
| West Valley PD                             | 1,990               | 6                    | 88                        | 202                        | 16                             | 2,302                     |
| Wildlife Resources                         | 2                   | 0                    | 0                         | 0                          | 0                              | 2                         |
| Woods Cross PD                             | 83                  | 0                    | 2                         | 24                         | 0                              | 109                       |
| IBR TOTAL                                  | 22,855              | 41                   | 553                       | 2,533                      | 213                            | 26,195                    |

 $<sup>^*</sup>$ Bluffdale PD was formerly with the Salt Lake County Sheriff, as of July 2010.

<sup>\*\*</sup> The Unified Police Department of Greater Salt Lake is the former Salt Lake County Sheriff's Office. Their jurisdiction includes the unincorporated area of Salt Lake County and the communities of Copperton Township, Herriman, Holladay, Kearns, Magna, Millcreek Township, and Riverton City.

# **Incident Based Reporting – Crimes Against Property**

|                          |       |         |                                      | Cri                         | mes Aga   | inst         | Prop                     | erty           |                             |                        |         |                             |                            |
|--------------------------|-------|---------|--------------------------------------|-----------------------------|---|--------------|--------------------------|----------------|-----------------------------|------------------------|---------|-----------------------------|----------------------------|
| Agency                   | Arson | Bribery | Burglary /<br>Breaking &<br>Entering | Counterfeiting /<br>Forgery | Destruction /<br>Damage /<br>Vandalism of<br>Property | Embezzlement | Extortion /<br>Blackmail | Fraud Offenses | Larceny / Theft<br>Offenses | Motor Vehicle<br>Theft | Robbery | Stolen Property<br>Offenses | Crimes Against<br>Property |
| Bluffdale PD*            | 1     | 0       | 14                                   | 0                           | 53  | 0            | 0                        | 19             | 65                          | 8                      | 2       | 0                           | 162                        |
| Bountiful PD             | 1     | 0       | 95                                   | 30                          | 358   | 2            | 1                        | 156            | 778                         | 51                     | 12      | 10                          | 1,494                      |
| BYU PD                   | 1     | 0       | 20                                   | 0                           | 69  | 0            | 0                        | 6              | 269                         | 1                      | 0       | 3                           | 369                        |
| Cache-Rich Task Force    | 0     | 0       | 3                                    | 2                           | 0   | 0            | 0                        | 0              | 2                           | 0                      | 0       | 0                           | 7                          |
| Carbon County Sheriff    | 1     | 0       | 46                                   | 0                           | 67  | 0            | 0                        | 22             | 92                          | 2                      | 0       | 1                           | 231                        |
| Centerville PD           | 0     | 0       | 54                                   | 32                          | 125   | 0            | 0                        | 119            | 345                         | 7                      | 1       | 4                           | 687                        |
| Clearfield PD            | 1     | 0       | 125                                  | 24                          | 459   | 1            | 0                        | 75             | 701                         | 32                     | 14      | 6                           | 1,438                      |
| Clinton PD               | 1     | 0       | 51                                   | 7                           | 169   | 0            | 0                        | 67             | 321                         | 12                     | 3       | 9                           | 640                        |
| Daggett County Sheriff   | 0     | 0       | 7                                    | 0                           | 0   | 0            | 0                        | 0              | 3                           | 0                      | 0       | 0                           | 10                         |
| Davis County Sheriff     | 0     | 0       | 64                                   | 5                           | 140   | 0            | 0                        | 53             | 209                         | 17                     | 1       | 5                           | 494                        |
| Davis CO Task Force      | 0     | 0       | 0                                    | 22                          | 0   | 0            | 0                        | 17             | 0                           | 0                      | 0       | 0                           | 39                         |
| Draper PD                | 6     | 0       | 167                                  | 55                          | 424   | 1            | 0                        | 155            | 605                         | 58                     | 12      | 12                          | 1,495                      |
| Duchesne CO Sheriff      | 1     | 0       | 43                                   | 5                           | 94  | 0            | 0                        | 18             | 134                         | 10                     | 1       | 0                           | 306                        |
| Farmington PD            | 0     | 0       | 27                                   | 11                          | 128   | 0            | 0                        | 28             | 146                         | 5                      | 1       | 6                           | 352                        |
| Grantsville PD           | 1     | 0       | 32                                   | 11                          | 69  | 0            | 0                        | 72             | 117                         | 13                     | 1       | 5                           | 321                        |
| Heber City PD            | 0     | 0       | 26                                   | 3                           | 34  | 0            | 0                        | 6              | 91                          | 7                      | 0       | 0                           | 167                        |
| Helper PD                | 1     | 0       | 20                                   | 4                           | 5   | 0            | 0                        | 7              | 46                          | 3                      | 0       | 3                           | 89                         |
| Hurricane PD             | 2     | 0       | 27                                   | 17                          | 80  | 0            | 0                        | 5              | 102                         | 3                      | 0       | 4                           | 240                        |
| Ivins City Public Safety | 0     | 0       | 25                                   | 5                           | 33  | 0            | 0                        | 8              | 63                          | 1                      | 0       | 3                           | 138                        |
| Kaysville PD             | 0     | 0       | 94                                   | 6                           | 213   | 1            | 0                        | 54             | 361                         | 18                     | 0       | 3                           | 750                        |
| Layton PD                | 2     | 0       | 340                                  | 105                         | 751   | 21           | 0                        | 313            | 1,890                       | 64                     | 12      | 15                          | 3,513                      |
| Lindon PD                | 1     | 0       | 45                                   | 23                          | 112   | 1            | 0                        | 62             | 221                         | 9                      | 0       | 9                           | 483                        |
| Logan PD                 | 0     | 1       | 121                                  | 14                          | 215   | 0            | 0                        | 44             | 613                         | 24                     | 2       | 2                           | 1,036                      |
| Midvale PD               | 2     | 0       | 373                                  | 117                         | 844   | 0            | 0                        | 172            | 1,285                       | 146                    | 29      | 6                           | 2,974                      |
| Millard County Sheriff   | 1     | 0       | 44                                   | 3                           | 49  | 0            | 0                        | 5              | 184                         | 7                      | 0       | 3                           | 296                        |
| Morgan County Sheriff    | 0     | 0       | 13                                   | 0                           | 35  | 0            | 0                        | 8              | 52                          | 4                      | 0       | 2                           | 114                        |
| Murray PD                | 8     | 0       | 502                                  | 104                         | 1,178   | 7            | 0                        | 331            | 2,491                       | 243                    | 47      | 0                           | 4,911                      |
| Naples PD                | 0     | 0       | 3                                    | 4                           | 11  | 0            | 0                        | 6              | 58                          | 2                      | 0       | 0                           | 84                         |
| North Ogden PD           | 2     | 0       | 52                                   | 8                           | 159   | 0            | 0                        | 23             | 220                         | 8                      | 1       | 3                           | 476                        |
| North Salt Lake PD       | 1     | 0       | 61                                   | 3                           | 219   | 0            | 0                        | 56             | 496                         | 41                     | 4       | 9                           | 890                        |
| Ogden PD                 | 16    | 0       | 882                                  | 290                         | 3,181   | 2            | 4                        | 341            | 3,897                       | 358                    | 110     | 81                          | 9,162                      |
| Pleasant Grove PD        | 2     | 0       | 77                                   | 26                          | 211   | 0            | 0                        | 118            | 431                         | 28                     | 6       | 7                           | 906                        |
| Price PD                 | 2     | 0       | 81                                   | 24                          | 101   | 0            | 0                        | 38             | 298                         | 3                      | 1       | 6                           | 554                        |
| Provo PD                 | 17    | 0       | 376                                  | 105                         | 1,013   | 2            | 6                        | 221            | 2,704                       | 102                    | 27      | 117                         | 4,690                      |
| Riverdale PD             | 3     | 0       | 42                                   | 31                          | 163   | 0            | 0                        | 64             | 589                         | 15                     | 4       | 6                           | 917                        |
| Roosevelt PD             | 0     | 0       | 22                                   | 8                           | 39  | 0            | 0                        | 26             | 118                         | 3                      | 0       | 0                           | 216                        |
| Roy PD                   | 4     | 0       | 149                                  | 24                          | 439   | 3            | 0                        | 51             | 851                         | 44                     | 10      | 13                          | 1,588                      |
| Salt Lake City PD        | 52    | 2       | 2,146                                | 379                         | 3,948   | 15           | 9                        | 804            | 10,413                      | 1,464                  | 361     | 203                         | 19,796                     |
| Sandy PD                 | 7     | 0       | 543                                  | 173                         | 965   | 27           | 0                        | 273            | 2,184                       | 142                    | 34      | 58                          | 4,406                      |
| Saratoga Springs PD      | 0     | 0       | 32                                   | 10                          | 133   | 1            | 0                        | 38             | 192                         | 7                      | 0       | 2                           | 415                        |
| South Jordan PD          | 1     | 0       | 212                                  | 42                          | 281   | 0            | 0                        | 200            | 811                         | 36                     | 7       | 12                          | 1,602                      |
| South Ogden PD           | 3     | 0       | 106                                  | 30                          | 155   | 3            | 1                        | 48             | 346                         | 21                     | 7       | 7                           | 727                        |
| South Salt Lake PD       | 4     | 0       | 251                                  | 51                          | 1,261   | 4            | 0                        | 143            | 1,226                       | 245                    | 63      | 13                          | 3,261                      |
| SUU PD                   | 0     | 0       | 0                                    | 0                           | 1   | 0            | 0                        | 1              | 1                           | 0                      | 0       | 0                           | 3                          |
| Spanish Fork PD          | 5     | 0       | 119                                  | 22                          | 388   | 0            | 0                        | 155            | 495                         | 16                     | 2       | 1                           | 1,203                      |

|                       | Crimes Against Property |         |                                      |                             |  |              |                          |                |                             |                        |         |                             |                            |
|-----------------------|-------------------------|---------|--------------------------------------|-----------------------------|--|--------------|--------------------------|----------------|-----------------------------|------------------------|---------|-----------------------------|----------------------------|
| Agency                | Arson                   | Bribery | Burglary /<br>Breaking &<br>Entering | Counterfeiting /<br>Forgery | Destruction / Damage / Vandalism of Property | Embezzlement | Extortion /<br>Blackmail | Fraud Offenses | Larceny / Theft<br>Offenses | Motor Vehicle<br>Theft | Robbery | Stolen Property<br>Offenses | Crimes Against<br>Property |
| St. George PD         | 5                       | 1       | 321                                  | 77                          | 892  | 4            | 0                        | 301            | 1,683                       | 82                     | 10      | 18                          | 3,394                      |
| Sunset PD             | 0                       | 0       | 11                                   | 1                           | 40   | 0            | 0                        | 7              | 132                         | 6                      | 1       | 1                           | 199                        |
| Syracuse PD           | 0                       | 0       | 37                                   | 10                          | 136  | 0            | 0                        | 37             | 280                         | 7                      | 0       | 6                           | 513                        |
| Taylorsville PD       | 10                      | 0       | 357                                  | 160                         | 917  | 2            | 2                        | 428            | 1,991                       | 227                    | 67      | 52                          | 4,213                      |
| Tooele County Sheriff | 5                       | 0       | 58                                   | 12                          | 54   | 1            | 0                        | 105            | 66                          | 19                     | 2       | 9                           | 331                        |
| Tooele PD             | 13                      | 0       | 177                                  | 53                          | 627  | 2            | 0                        | 333            | 1,073                       | 69                     | 13      | 10                          | 2,370                      |
| Tremonton PD          | 0                       | 0       | 3                                    | 1                           | 13   | 0            | 0                        | 9              | 21                          | 0                      | 0       | 3                           | 50                         |
| Uintah County Sheriff | 1                       | 0       | 93                                   | 10                          | 161  | 0            | 0                        | 29             | 253                         | 20                     | 0       | 0                           | 567                        |
| UPD of Salt Lake**    | 27                      | 0       | 1,553                                | 319                         | 3,402  | 4            | 4                        | 1,267          | 5,438                       | 681                    | 109     | 148                         | 12,952                     |
| Utah County Sheriff   | 4                       | 0       | 72                                   | 12                          | 218  | 0            | 0                        | 50             | 296                         | 11                     | 0       | 9                           | 672                        |
| UT State Parks & Rec  | 0                       | 0       | 2                                    | 0                           | 0  | 0            | 0                        | 0              | 1                           | 0                      | 0       | 0                           | 3                          |
| USU PD                | 0                       | 0       | 3                                    | 2                           | 51   | 0            | 0                        | 12             | 82                          | 0                      | 0       | 0                           | 150                        |
| UTA DPS               | 0                       | 0       | 1                                    | 2                           | 81   | 0            | 0                        | 2              | 1,447                       | 11                     | 4       | 4                           | 1,552                      |
| Vernal PD             | 2                       | 0       | 47                                   | 23                          | 122  | 0            | 0                        | 48             | 403                         | 11                     | 2       | 0                           | 658                        |
| Wasatch CO Sheriff    | 0                       | 0       | 22                                   | 2                           | 88   | 0            | 0                        | 0              | 88                          | 8                      | 0       | 0                           | 208                        |
| Washington City PD    | 0                       | 0       | 74                                   | 11                          | 184  | 1            | 1                        | 116            | 315                         | 16                     | 4       | 12                          | 734                        |
| Washington CO Sheriff | 0                       | 0       | 38                                   | 18                          | 88   | 0            | 0                        | 11             | 99                          | 16                     | 0       | 15                          | 285                        |
| Weber County Sheriff  | 6                       | 0       | 269                                  | 20                          | 641  | 1            | 0                        | 130            | 1,042                       | 64                     | 6       | 7                           | 2,186                      |
| Wellington PD         | 0                       | 0       | 7                                    | 0                           | 9  | 0            | 0                        | 3              | 28                          | 0                      | 1       | 0                           | 48                         |
| West Bountiful PD     | 0                       | 0       | 11                                   | 7                           | 61   | 0            | 0                        | 29             | 192                         | 12                     | 1       | 3                           | 316                        |
| West Jordan PD        | 15                      | 0       | 472                                  | 216                         | 1,729  | 0            | 0                        | 377            | 2,940                       | 236                    | 54      | 34                          | 6,073                      |
| West Valley PD        | 13                      | 0       | 1,012                                | 324                         | 1,776  | 20           | 1                        | 401            | 4,366                       | 621                    | 132     | 157                         | 8,823                      |
| Wildlife Resources    | 0                       | 0       | 0                                    | 1                           | 8  | 0            | 0                        | 1              | 2                           | 0                      | 0       | 1                           | 13                         |
| Woods Cross PD        | 1                       | 0       | 37                                   | 5                           | 82   | 3            | 0                        | 45             | 190                         | 19                     | 1       | 15                          | 398                        |
| IBR TOTAL             | 252                     | 4       | 12,209                               | 3,121                       | 29,752                                       | 129          | 29                       | 8,169          | 58,944                      | 5,416                  | 1,182   | 1,153                       | 120,360                    |

<sup>\*</sup>Bluffdale PD was formerly with the Salt Lake County Sheriff, as of July 2010.

Since only 69 of the reporting agencies submit IBR data, IBR statistics reflect only crimes reported by those jurisdictions. They do not reflect statewide data. For a list of all agencies that submit IBR data, see Page 63. For more IBR offenses for the agencies listed above, please see the following pages.

<sup>\*\*</sup>The Unified Police Department of Greater Salt Lake is the former Salt Lake County Sheriff's Office. Their jurisdiction includes the unincorporated area of Salt Lake County and the communities of Copperton Township, Herriman, Holladay, Kearns, Magna, Millcreek Township, and Riverton City.

# **Incident Based Reporting – Crimes Against Society and IBR Totals**

| Crimes Against Society      |                             |                      |                                      |                          |                          |                           |                       |  |  |  |  |  |
|-----------------------------|-----------------------------|----------------------|--------------------------------------|--------------------------|--------------------------|---------------------------|-----------------------|--|--|--|--|--|
| Agency                      | Drug / Narcotic<br>Offenses | Gambling<br>Offenses | Pornography /<br>Obscene<br>Material | Prostitution<br>Offenses | Weapon Law<br>Violations | Crimes Against<br>Society | IBR OFFENSES<br>TOTAL |  |  |  |  |  |
| Bluffdale PD*               | 11                          | 0                    | 0                                    | 0                        | 17                       | 28                        | 220                   |  |  |  |  |  |
| Bountiful PD                | 226                         | 0                    | 2                                    | 0                        | 15                       | 243                       | 2,024                 |  |  |  |  |  |
| BYU PD                      | 4                           | 0                    | 0                                    | 0                        | 2                        | 6                         | 392                   |  |  |  |  |  |
| Cache-Rich Drug Task Force  | 164                         | 0                    | 0                                    | 0                        | 1                        | 165                       | 173                   |  |  |  |  |  |
| Carbon County Sheriff       | 47                          | 0                    | 1                                    | 0                        | 4                        | 52                        | 337                   |  |  |  |  |  |
| Centerville PD              | 141                         | 0                    | 0                                    | 0                        | 5                        | 146                       | 904                   |  |  |  |  |  |
| Clearfield PD               | 247                         | 0                    | 6                                    | 0                        | 30                       | 283                       | 2,081                 |  |  |  |  |  |
| Clinton PD                  | 87                          | 0                    | 2                                    | 0                        | 10                       | 99                        | 872                   |  |  |  |  |  |
| Daggett County Sheriff      | 0                           | 0                    | 0                                    | 0                        | 0                        | 0                         | 10                    |  |  |  |  |  |
| Davis County Sheriff        | 424                         | 0                    | 7                                    | 0                        | 31                       | 462                       | 1,095                 |  |  |  |  |  |
| Davis County Task Force     | 132                         | 0                    | 0                                    | 0                        | 6                        | 138                       | 178                   |  |  |  |  |  |
| Draper PD                   | 224                         | 0                    | 4                                    | 1                        | 39                       | 268                       | 1,954                 |  |  |  |  |  |
| Duchesne County Sheriff     | 58                          | 0                    | 3                                    | 0                        | 7                        | 68                        | 462                   |  |  |  |  |  |
| Farmington PD               | 76                          | 0                    | 4                                    | 0                        | 10                       | 90                        | 496                   |  |  |  |  |  |
| Grantsville PD              | 42                          | 0                    | 1                                    | 0                        | 7                        | 50                        | 438                   |  |  |  |  |  |
| Heber City PD               | 29                          | 0                    | 0                                    | 0                        | 1                        | 30                        | 230                   |  |  |  |  |  |
| Helper PD                   | 53                          | 0                    | 1                                    | 0                        | 6                        | 60                        | 161                   |  |  |  |  |  |
| Hurricane PD                | 74                          | 0                    | 1                                    | 0                        | 12                       | 87                        | 403                   |  |  |  |  |  |
| Ivins City Public Safety    | 50                          | 0                    | 0                                    | 0                        | 1                        | 51                        | 229                   |  |  |  |  |  |
| Kaysville PD                | 128                         | 0                    | 1                                    | 0                        | 11                       | 140                       | 1,019                 |  |  |  |  |  |
| Layton PD                   | 322                         | 0                    | 20                                   | 47                       | 38                       | 427                       | 4,732                 |  |  |  |  |  |
| Lindon PD                   | 128                         | 0                    | 0                                    | 0                        | 14                       | 142                       | 690                   |  |  |  |  |  |
| Logan PD                    | 222                         | 0                    | 2                                    | 0                        | 25                       | 249                       | 1,505                 |  |  |  |  |  |
| Midvale PD                  | 251                         | 0                    | 5                                    | 0                        | 27                       | 283                       | 3,956                 |  |  |  |  |  |
| Millard County Sheriff      | 81                          | 0                    | 1                                    | 0                        | 14                       | 96                        | 504                   |  |  |  |  |  |
| Morgan County Sheriff       | 160                         | 0                    | 0                                    | 0                        | 3                        | 163                       | 300                   |  |  |  |  |  |
| Murray PD                   | 414                         | 0                    | 6                                    | 0                        | 43                       | 463                       | 6,112                 |  |  |  |  |  |
| Naples PD                   | 17                          | 0                    | 0                                    | 0                        | 2                        | 19                        | 115                   |  |  |  |  |  |
| North Ogden PD              | 38                          | 0                    | 1                                    | 1                        | 12                       | 52                        | 604                   |  |  |  |  |  |
| North Salt Lake PD          | 97                          | 0                    | 0                                    | 0                        | 9                        | 106                       | 1,115                 |  |  |  |  |  |
| Ogden PD                    | 1,483                       | 1                    | 6                                    | 28                       | 198                      | 1,716                     | 13,134                |  |  |  |  |  |
| Pleasant Grove PD           | 234                         | 0                    | 0                                    | 0                        | 13                       | 247                       | 1,331                 |  |  |  |  |  |
| Price PD                    | 156                         | 0                    | 2                                    | 1                        | 7                        | 166                       | 832                   |  |  |  |  |  |
| Provo PD                    | 889                         | 0                    | 5                                    | 3                        | 112                      | 1,009                     | 6,721                 |  |  |  |  |  |
| Riverdale PD                | 185                         | 0                    | 0                                    | 3                        | 11                       | 199                       | 1,234                 |  |  |  |  |  |
| Roosevelt PD                | 66                          | 0                    | 1                                    | 0                        | 9                        | 76                        | 356                   |  |  |  |  |  |
| Roy PD                      | 110                         | 0                    | 4                                    | 1                        | 28                       | 143                       | 2,128                 |  |  |  |  |  |
| Salt Lake City PD           | 3,102                       | 0                    | 18                                   | 365                      | 349                      | 3,834                     | 28,754                |  |  |  |  |  |
| Sandy PD                    | 953                         | 0                    | 10                                   | 4                        | 62                       | 1,029                     | 6,392                 |  |  |  |  |  |
| Saratoga Springs PD         | 105                         | 0                    | 0                                    | 0                        | 12                       | 117                       | 661                   |  |  |  |  |  |
| South Jordan PD             | 192                         | 0                    | 2                                    | 0                        | 14                       | 208                       | 2,096                 |  |  |  |  |  |
| South Ogden PD              | 62                          | 0                    | 0                                    | 0                        | 5                        | 67                        | 906                   |  |  |  |  |  |
| South Salt Lake PD          | 453                         | 0                    | 0                                    | 4                        | 43                       | 500                       | 4,543                 |  |  |  |  |  |
| Southern Utah University PD | 0                           | 0                    | 0                                    | 0                        | 0                        | 0                         | 3                     |  |  |  |  |  |
| Spanish Fork PD             | 55                          | 0                    | 0                                    | 1                        | 2                        | 58                        | 1,330                 |  |  |  |  |  |

| Cr                                | imes Ag                     | gainst S             | ociety                               |                          |                          |                           |                       |
|-----------------------------------|-----------------------------|----------------------|--------------------------------------|--------------------------|--------------------------|---------------------------|-----------------------|
| Agency                            | Drug / Narcotic<br>Offenses | Gambling<br>Offenses | Pornography /<br>Obscene<br>Material | Prostitution<br>Offenses | Weapon Law<br>Violations | Crimes Against<br>Society | IBR OFFENSES<br>TOTAL |
| St. George PD                     | 840                         | 0                    | 4                                    | 6                        | 65                       | 915                       | 4,916                 |
| Sunset PD                         | 36                          | 0                    | 0                                    | 0                        | 0                        | 36                        | 304                   |
| Syracuse PD                       | 112                         | 0                    | 6                                    | 1                        | 5                        | 124                       | 795                   |
| Taylorsville PD                   | 418                         | 0                    | 3                                    | 2                        | 40                       | 463                       | 5,596                 |
| Tooele County Sheriff             | 177                         | 0                    | 1                                    | 0                        | 16                       | 194                       | 653                   |
| Tooele PD                         | 192                         | 0                    | 8                                    | 0                        | 29                       | 229                       | 3,132                 |
| Tremonton PD                      | 2                           | 0                    | 1                                    | 0                        | 0                        | 3                         | 56                    |
| Uintah County Sheriff             | 206                         | 0                    | 9                                    | 0                        | 29                       | 244                       | 982                   |
| Unified PD of Greater Salt Lake** | 992                         | 2                    | 16                                   | 15                       | 121                      | 1,146                     | 16,561                |
| Utah County Sheriff               | 682                         | 0                    | 0                                    | 0                        | 65                       | 747                       | 1,584                 |
| Utah State Parks And Recreation   | 2                           | 0                    | 0                                    | 0                        | 0                        | 2                         | 7                     |
| Utah State University PD          | 11                          | 0                    | 1                                    | 0                        | 4                        | 16                        | 174                   |
| Utah Transit Authority DPS        | 88                          | 0                    | 0                                    | 0                        | 9                        | 97                        | 1,725                 |
| Vernal PD                         | 164                         | 0                    | 5                                    | 0                        | 13                       | 182                       | 1,004                 |
| Wasatch County Sheriff            | 36                          | 0                    | 0                                    | 0                        | 1                        | 37                        | 305                   |
| Washington City PD                | 118                         | 0                    | 3                                    | 0                        | 28                       | 149                       | 1,101                 |
| Washington County Sheriff         | 139                         | 0                    | 1                                    | 0                        | 13                       | 153                       | 567                   |
| Weber County Sheriff              | 184                         | 0                    | 64                                   | 0                        | 34                       | 282                       | 2,882                 |
| Wellington PD                     | 0                           | 0                    | 0                                    | 0                        | 2                        | 2                         | 58                    |
| West Bountiful PD                 | 61                          | 0                    | 0                                    | 0                        | 2                        | 63                        | 437                   |
| West Jordan PD                    | 584                         | 0                    | 25                                   | 1                        | 66                       | 676                       | 7,932                 |
| West Valley PD                    | 1,798                       | 0                    | 21                                   | 23                       | 253                      | 2,095                     | 13,220                |
| Wildlife Resources                | 19                          | 0                    | 0                                    | 0                        | 71                       | 90                        | 105                   |
| Woods Cross PD                    | 76                          | 0                    | 0                                    | 0                        | 3                        | 79                        | 586                   |
| IBR TOTAL                         | 18,929                      | 3                    | 284                                  | 507                      | 2,136                    | 21,859                    | 168,414               |

<sup>\*</sup>Bluffdale PD was formerly with the Salt Lake County Sheriff, as of July 2010.

Since only 69 of the reporting agencies submit IBR data, IBR statistics reflect only crimes reported by those jurisdictions. They do not reflect statewide data. For a list of all agencies that submit IBR data, see Page 63.

<sup>\*\*</sup>The Unified Police Department of Greater Salt Lake is the former Salt Lake County Sheriff's Office. Their jurisdiction includes the unincorporated area of Salt Lake County and the communities of Copperton Township, Herriman, Holladay, Kearns, Magna, Millcreek Township, and Riverton City.

# **Domestic Violence Analysis**

Since only 69 of the reporting agencies submit IBR data IBR statistics reflect only crimes reported by those jurisdictions. They do not reflect statewide data.

For a list of all agencies that submit IBR data see Page 63

| Relative Frequency Of Weapon Use In<br>Domestic Violence Incidents |         |  |  |  |  |  |  |  |
|--|---------|--|--|--|--|--|--|--|
|  | % of    |  |  |  |  |  |  |  |
| Weapon Used  | Total   |  |  |  |  |  |  |  |
| Asphyxiation   | 0.06%   |  |  |  |  |  |  |  |
| Blunt Object   | 1.76%   |  |  |  |  |  |  |  |
| Drugs/Narcotics/Sleeping Pills                                     | 0.04%   |  |  |  |  |  |  |  |
| Fire/Incendiary Device   | 0.02%   |  |  |  |  |  |  |  |
| Firearm  | 1.60%   |  |  |  |  |  |  |  |
| Knife/Cutting Instrument   | 3.69%   |  |  |  |  |  |  |  |
| Motor Vehicle  | 0.57%   |  |  |  |  |  |  |  |
| Other  | 4.51%   |  |  |  |  |  |  |  |
| Personal Weapons   | 86.14%  |  |  |  |  |  |  |  |
| Unknown  | 1.61%   |  |  |  |  |  |  |  |
| TOTAL  | 100.00% |  |  |  |  |  |  |  |

|                                      |        |                      | D      | omestic | : Violen | ice V       | ictim      | and W  | eapo        | n Use      | Anal         | ysis         |            |                        |           |                            |                                 |
|--------------------------------------|--------|----------------------|--------|---------|----------|-------------|------------|--------|-------------|------------|--------------|--------------|------------|------------------------|-----------|----------------------------|---------------------------------|
| Weapon Used                          | Spouse | Common-Law<br>Spouse | Parent | Sibling | Child    | Grandparent | Grandchild | In-law | Step-Parent | Step-Child | Step-Sibling | Other Family | B/G friend | Child of B/G<br>friend | Ex-Spouse | Homosexual<br>Relationship | Total Domestic<br>Relationships |
| Asphyxiation                         | 1      | 1                    | 0      | 0       | 0        | 0           | 0          | 0      | 0           | 0          | 0            | 3            | 0          | 0                      | 0         | 0                          | 5                               |
| Blunt Object                         | 23     | 2                    | 30     | 31      | 32       | 1           | 4          | 4      | 6           | 2          | 0            | 14           | 39         | 4                      | 3         | 3                          | 198                             |
| Drugs /Narcotics /<br>Sleeping Pills | 0      | 0                    | 0      | 0       | 2        | 0           | 0          | 0      | 0           | 1          | 0            | 0            | 1          | 0                      | 1         | 0                          | 5                               |
| Explosives                           | 0      | 0                    | 0      | 0       | 0        | 0           | 0          | 0      | 0           | 0          | 0            | 0            | 0          | 0                      | 0         | 0                          | 0                               |
| Fire / Incendiary<br>Device          | 0      | 0                    | 0      | 0       | 2        | 0           | 0          | 0      | 0           | 0          | 0            | 0            | 0          | 0                      | 0         | 0                          | 2                               |
| Firearm                              | 5      | 0                    | 2      | 2       | 4        | 0           | 0          | 5      | 0           | 0          | 0            | 8            | 6          | 0                      | 0         | 2                          | 34                              |
| Handgun                              | 20     | 4                    | 6      | 8       | 18       | 0           | 0          | 6      | 1           | 1          | 1            | 10           | 30         | 1                      | 3         | 0                          | 109                             |
| Knife / Cutting<br>Instrument        | 61     | 6                    | 55     | 49      | 52       | 8           | 3          | 10     | 11          | 13         | 1            | 44           | 117        | 3                      | 10        | 1                          | 444                             |
| Motor Vehicle                        | 19     | 2                    | 3      | 4       | 14       | 0           | 0          | 0      | 0           | 0          | 0            | 6            | 20         | 0                      | 3         | 0                          | 71                              |
| None                                 | 72     | 14                   | 21     | 57      | 127      | 4           | 15         | 11     | 3           | 22         | 8            | 42           | 110        | 6                      | 33        | 4                          | 549                             |
| Other                                | 83     | 2                    | 57     | 42      | 121      | 4           | 0          | 8      | 6           | 6          | 3            | 51           | 144        | 5                      | 15        | 6                          | 553                             |
| Other Firearm                        | 2      | 0                    | 0      | 0       | 0        | 0           | 0          | 0      | 0           | 0          | 0            | 0            | 1          | 0                      | 0         | 0                          | 3                               |
| Personal Weapons                     | 2,208  | 121                  | 814    | 989     | 1,734    | 37          | 90         | 206    | 155         | 234        | 43           | 687          | 3,218      | 130                    | 178       | 97                         | 10,941                          |
| Poison                               | 0      | 0                    | 0      | 0       | 0        | 0           | 0          | 0      | 0           | 0          | 0            | 0            | 0          | 0                      | 1         | 0                          | 1                               |
| Rifle                                | 6      | 1                    | 0      | 0       | 4        | 0           | 0          | 0      | 0           | 1          | 0            | 0            | 0          | 0                      | 0         | 0                          | 12                              |
| Shotgun                              | 11     | 1                    | 0      | 1       | 6        | 0           | 0          | 2      | 0           | 0          | 0            | 0            | 7          | 0                      | 0         | 0                          | 28                              |
| Unknown                              | 27     | 3                    | 17     | 6       | 51       | 3           | 7          | 3      | 3           | 3          | 3            | 11           | 27         | 7                      | 5         | 2                          | 178                             |
| TOTAL                                | 2,538  | 157                  | 1,005  | 1,189   | 2,167    | 57          | 119        | 255    | 185         | 283        | 59           | 876          | 3,720      | 156                    | 252       | 115                        | 13,133                          |

# **Domestic Violence Analysis**

|                         |                             | Domestic                       | c Violend            | ce Victim                | Injuries  |                       |               |                      |        |
|-------------------------|-----------------------------|--------------------------------|----------------------|--------------------------|-----------|-----------------------|---------------|----------------------|--------|
| Victim                  | Apparent<br>Broken<br>Bones | Possible<br>Internal<br>Injury | Severe<br>Laceration | Apparent<br>Minor Injury | No Injury | Other Major<br>Injury | Loss of Teeth | Unconscious<br>-ness | TOTAL  |
| Spouse                  | 5                           | 10                             | 17                   | 1,662                    | 1,809     | 23                    | 1             | 5                    | 3,532  |
| Common-Law Spouse       | 0                           | 1                              | 1                    | 104                      | 96        | 0                     | 0             | 0                    | 202    |
| Parent                  | 1                           | 0                              | 5                    | 641                      | 822       | 10                    | 0             | 1                    | 1,480  |
| Sibling                 | 12                          | 4                              | 18                   | 802                      | 1,143     | 13                    | 0             | 11                   | 2,003  |
| Child                   | 5                           | 5                              | 10                   | 1,504                    | 3,573     | 26                    | 0             | 2                    | 5,125  |
| Grandparent             | 1                           | 0                              | 0                    | 39                       | 39        | 3                     | 0             | 0                    | 82     |
| Grandchild              | 0                           | 1                              | 2                    | 56                       | 214       | 1                     | 0             | 0                    | 274    |
| In-law                  | 2                           | 0                              | 4                    | 215                      | 216       | 0                     | 0             | 0                    | 437    |
| Step-Parent             | 1                           | 0                              | 2                    | 123                      | 146       | 2                     | 0             | 0                    | 274    |
| Step-Child              | 0                           | 3                              | 4                    | 203                      | 328       | 3                     | 0             | 1                    | 542    |
| Step-Sibling            | 0                           | 0                              | 0                    | 19                       | 69        | 3                     | 0             | 0                    | 91     |
| Other Family            | 4                           | 3                              | 8                    | 503                      | 1,038     | 18                    | 0             | 3                    | 1,577  |
| B/G friend              | 11                          | 8                              | 26                   | 2,350                    | 2,063     | 37                    | 0             | 17                   | 4,512  |
| Child of B/G friend     | 2                           | 0                              | 1                    | 136                      | 212       | 1                     | 0             | 0                    | 352    |
| Ex-Spouse               | 0                           | 0                              | 0                    | 99                       | 223       | 5                     | 0             | 0                    | 327    |
| Homosexual Relationship | 3                           | 0                              | 0                    | 94                       | 67        | 2                     | 0             | 1                    | 167    |
| TOTAL                   | 47                          | 35                             | 98                   | 8,550                    | 12,058    | 147                   | 1             | 41                   | 20,977 |

| Offenses Committed Against Family Members |   |                           |                           |                                 |                       |                   |              |        |        |  |  |
|---|---|---------------------------|---------------------------|---------------------------------|-----------------------|-------------------|--------------|--------|--------|--|--|
|   |   |                           |                           | Offe                            | ense                  |                   |              |        |        |  |  |
| Victim                                    | Murder &<br>Non-negligent<br>Manslaughter | Negligent<br>Manslaughter | Kidnapping /<br>Abduction | Sexual<br>Assault<br>(Forcible) | Aggravated<br>Assault | Simple<br>Assault | Intimidation | Incest | TOTAL  |  |  |
| Boyfriend / Girlfriend                    | 13  | 0                         | 269                       | 261                             | 807                   | 7,471             | 731          | 0      | 9,552  |  |  |
| Child                                     | 18  | 0                         | 495                       | 1,413                           | 945                   | 16,213            | 1,303        | 6      | 20,393 |  |  |
| Child of Boy/Girlfriend                   | 1   | 0                         | 28                        | 46                              | 60                    | 1,232             | 66           | 0      | 1,433  |  |  |
| Common-Law Spouse                         | 6   | 0                         | 6                         | 33                              | 24                    | 381               | 33           | 0      | 483    |  |  |
| Ex-Spouse                                 | 0   | 0                         | 86                        | 23                              | 52                    | 504               | 328          | 0      | 993    |  |  |
| Grandchild                                | 0   | 0                         | 63                        | 375                             | 55                    | 486               | 18           | 0      | 997    |  |  |
| Grandparent                               | 0   | 0                         | 6                         | 0                               | 11                    | 162               | 7            | 0      | 186    |  |  |
| Homosexual Relationship                   | 0   | 0                         | 0                         | 8                               | 108                   | 261               | 11           | 0      | 388    |  |  |
| In-Law                                    | 2   | 0                         | 9                         | 8                               | 112                   | 1,071             | 162          | 0      | 1,364  |  |  |
| Other Family Member                       | 5   | 0                         | 24                        | 1,313                           | 991                   | 3,412             | 274          | 1      | 6,020  |  |  |
| Parent                                    | 16  | 0                         | 39                        | 29                              | 392                   | 3,059             | 205          | 0      | 3,740  |  |  |
| Sibling                                   | 1   | 0                         | 19                        | 662                             | 520                   | 4,186             | 222          | 17     | 5,627  |  |  |
| Spouse                                    | 1   | 2                         | 192                       | 131                             | 498                   | 7,407             | 602          | 0      | 8,833  |  |  |
| Stepchild                                 | 2   | 0                         | 8                         | 240                             | 86                    | 1,433             | 90           | 1      | 1,860  |  |  |
| Stepparent                                | 0   | 0                         | 22                        | 65                              | 72                    | 501               | 38           | 0      | 698    |  |  |
| Stepsibling                               | 0   | 0                         | 1                         | 123                             | 2                     | 72                | 14           | 8      | 220    |  |  |
| TOTAL                                     | 65  | 2                         | 1,267                     | 4,730                           | 4,735                 | 47,851            | 4,104        | 33     | 62,787 |  |  |

Since only 69 of the reporting agencies submit IBR data IBR statistics reflect only crimes reported by those jurisdictions. They do not reflect statewide data.

For a list of all agencies that submit IBR data see Page 63.

# **Group B Arrest Breakdown – Incident Based Reporting**

| Agency                     | Bad Checks | Curfew /<br>Loitering /<br>Vagrancy | Disorderly<br>Conduct | DUI   | Drunkenness | Family Offenses /<br>Nonviolent | Liquor Law<br>Violations | Peeping Tom | Trespass | All Other<br>Offenses | Grand Total |
|----------------------------|------------|-------------------------------------|-----------------------|-------|-------------|---------------------------------|--------------------------|-------------|----------|-----------------------|-------------|
| Bluffdale PD               | 0          | 0                                   | 3                     | 5     | 0           | 2                               | 13                       | 0           | 6        | 21                    | 50          |
| Bountiful PD               | 1          | 46                                  | 25                    | 92    | 11          | 5                               | 55                       | 3           | 25       | 296                   | 559         |
| BYU PD                     | 0          | 0                                   | 9                     | 0     | 0           | 0                               | 2                        | 0           | 64       | 13                    | 88          |
| Cache Rich Drug Task Force | 0          | 0                                   | 0                     | 1     | 1           | 0                               | 14                       | 0           | 0        | 9                     | 25          |
| Carbon County Sheriff      | 0          | 0                                   | 28                    | 12    | 0           | 11                              | 12                       | 0           | 0        | 12                    | 75          |
| Centerville PD             | 0          | 8                                   | 6                     | 38    | 0           | 3                               | 16                       | 0           | 8        | 427                   | 506         |
| Clearfield PD              | 0          | 15                                  | 55                    | 113   | 26          | 12                              | 164                      | 0           | 20       | 157                   | 562         |
| Clinton PD                 | 1          | 1                                   | 40                    | 20    | 21          | 2                               | 66                       | 0           | 1        | 57                    | 209         |
| Daggett County Sheriff     | 0          | 0                                   | 0                     | 2     | 0           | 2                               | 0                        | 0           | 0        | 1                     | 5           |
| Davis County Sheriff       | 0          | 1                                   | 23                    | 152   | 9           | 0                               | 116                      | 0           | 20       | 152                   | 473         |
| Davis County Task Force    | 0          | 0                                   | 0                     | 0     | 0           | 0                               | 3                        | 0           | 0        | 0                     | 3           |
| Draper PD                  | 0          | 18                                  | 67                    | 98    | 5           | 11                              | 118                      | 1           | 38       | 102                   | 458         |
| Duchesne County Sheriff    | 0          | 1                                   | 18                    | 47    | 24          | 11                              | 34                       | 0           | 2        | 214                   | 351         |
| Farmington PD              | 0          | 1                                   | 23                    | 36    | 1           | 2                               | 26                       | 0           | 28       | 187                   | 304         |
| Grantsville PD             | 0          | 2                                   | 10                    | 22    | 0           | 1                               | 8                        | 0           | 2        | 45                    | 90          |
| Heber City PD              | 0          | 0                                   | 2                     | 39    | 16          | 0                               | 24                       | 0           | 2        | 165                   | 248         |
| Helper PD                  | 0          | 0                                   | 15                    | 13    | 0           | 2                               | 6                        | 0           | 1        | 2                     | 39          |
| Hurricane PD               | 0          | 9                                   | 10                    | 23    | 14          | 10                              | 22                       | 0           | 5        | 68                    | 161         |
| Ivins City Public Safety   | 0          | 1                                   | 0                     | 12    | 6           | 1                               | 18                       | 0           | 0        | 48                    | 86          |
| Kaysville PD               | 2          | 12                                  | 24                    | 48    | 11          | 2                               | 56                       | 0           | 28       | 97                    | 280         |
| Layton PD                  | 6          | 90                                  | 83                    | 80    | 51          | 22                              | 78                       | 0           | 75       | 155                   | 640         |
| Lindon PD                  | 0          | 0                                   | 26                    | 32    | 4           | 2                               | 33                       | 0           | 6        | 210                   | 313         |
| Logan PD                   | 1          | 167                                 | 61                    | 80    | 64          | 20                              | 269                      | 0           | 28       | 454                   | 1,144       |
| Midvale PD                 | 1          | 0                                   | 37                    | 28    | 111         | 17                              | 31                       | 0           | 10       | 167                   | 402         |
| Millard County Sheriff     | 0          | 2                                   | 17                    | 21    | 19          | 0                               | 29                       | 0           | 2        | 42                    | 132         |
| Morgan County Sheriff      | 0          | 0                                   | 2                     | 30    | 0           | 2                               | 15                       | 0           | 7        | 74                    | 130         |
| Murray PD                  | 2          | 0                                   | 25                    | 125   | 70          | 43                              | 101                      | 0           | 65       | 372                   | 803         |
| Naples PD                  | 1          | 2                                   | 2                     | 15    | 0           | 5                               | 15                       | 0           | 0        | 139                   | 179         |
| North Ogden PD             | 0          | 0                                   | 5                     | 35    | 0           | 12                              | 4                        | 0           | 6        | 42                    | 104         |
| North Salt Lake PD         | 0          | 26                                  | 16                    | 14    | 0           | 4                               | 39                       | 0           | 0        | 185                   | 284         |
| Ogden PD                   | 2          | 93                                  | 524                   | 124   | 579         | 72                              | 329                      | 2           | 0        | 1,200                 | 2,925       |
| Parks and Recreation       | 0          | 0                                   | 0                     | 3     | 0           | 0                               | 3                        | 0           | 0        | 4                     | 10          |
| Pleasant Grove PD          | 1          | 0                                   | 44                    | 90    | 18          | 4                               | 74                       | 0           | 12       | 274                   | 517         |
| Price PD                   | 9          | 0                                   | 74                    | 31    | 18          | 9                               | 35                       | 0           | 9        | 54                    | 239         |
| Provo PD                   | 26         | 46                                  | 170                   | 255   | 68          | 14                              | 183                      | 0           | 175      | 1,075                 | 2,012       |
| Riverdale PD               | 5          | 0                                   | 13                    | 50    | 0           | 9                               | 48                       | 0           | 9        | 189                   | 323         |
| Roosevelt PD               | 0          | 0                                   | 4                     | 5     | 0           | 0                               | 7                        | 0           | 0        | 30                    | 46          |
| Roy PD                     | 3          | 57                                  | 51                    | 43    | 0           | 9                               | 105                      | 0           | 16       | 733                   | 1,017       |
| Salt Lake City PD          | 6          | 120                                 | 785                   | 1,104 | 1,193       | 131                             | 1,934                    | 1           | 1,606    | 4,256                 | 11,136      |
| Sandy PD                   | 4          | 13                                  | 105                   | 90    | 33          | 20                              | 112                      | 0           | 78       | 255                   | 710         |
| Saratoga Springs PD        | 1          | 1                                   | 32                    | 53    | 7           | 7                               | 49                       | 0           | 25       | 267                   | 442         |
| South Jordan PD            | 0          | 2                                   | 27                    | 49    | 12          | 12                              | 43                       | 0           | 0        | 119                   | 264         |
| South Ogden PD             | 3          | 0                                   | 6                     | 28    | 0           | 4                               | 1                        | 0           | 0        | 119                   | 161         |
| South Salt Lake PD         | 0          | 0                                   | 41                    | 148   | 73          | 16                              | 46                       | 0           | 19       | 601                   | 944         |

# **Group B Arrest Breakdown – Incident Based Reporting**

| Agency                             | Bad Checks | Curfew /<br>Loitering /<br>Vagrancy | Disorderly<br>Conduct | DUI   | Drunkenness | Family Offenses /<br>Nonviolent | Liquor Law<br>Violations | Peeping Tom | Trespass | All Other<br>Offenses | Grand Total |
|------------------------------------|------------|-------------------------------------|-----------------------|-------|-------------|---------------------------------|--------------------------|-------------|----------|-----------------------|-------------|
| Spanish Fork PD                    | 3          | 0                                   | 40                    | 29    | 35          | 14                              | 64                       | 0           | 28       | 341                   | 554         |
| St. George PD                      | 4          | 66                                  | 69                    | 135   | 145         | 11                              | 420                      | 0           | 77       | 747                   | 1,674       |
| Sunset PD                          | 0          | 0                                   | 0                     | 27    | 0           | 0                               | 0                        | 0           | 0        | 0                     | 27          |
| Syracuse PD                        | 0          | 4                                   | 9                     | 32    | 13          | 4                               | 76                       | 0           | 16       | 372                   | 526         |
| Taylorsville PD                    | 0          | 0                                   | 53                    | 81    | 44          | 52                              | 82                       | 0           | 30       | 411                   | 753         |
| Tooele County Sheriff              | 0          | 5                                   | 40                    | 75    | 0           | 5                               | 94                       | 0           | 31       | 430                   | 680         |
| Tooele PD                          | 14         | 101                                 | 133                   | 129   | 63          | 4                               | 90                       | 1           | 66       | 478                   | 1,079       |
| Tremonton PD                       | 0          | 0                                   | 0                     | 0     | 0           | 0                               | 2                        | 0           | 0        | 0                     | 2           |
| Uintah County Sheriff              | 1          | 35                                  | 44                    | 114   | 4           | 17                              | 190                      | 0           | 10       | 971                   | 1,386       |
| Unified PD of Greater Salt<br>Lake | 3          | 4                                   | 268                   | 363   | 154         | 77                              | 403                      | 0           | 236      | 3,695                 | 5,203       |
| USU PD                             | 0          | 0                                   | 3                     | 5     | 6           | 0                               | 1                        | 0           | 0        | 24                    | 39          |
| Utah County Sheriff                | 0          | 0                                   | 27                    | 174   | 12          | 11                              | 618                      | 0           | 77       | 345                   | 1,264       |
| Utah Transit Authority DPS         | 0          | 0                                   | 78                    | 3     | 0           | 0                               | 10                       | 0           | 313      | 327                   | 731         |
| Vernal PD                          | 2          | 3                                   | 61                    | 63    | 0           | 14                              | 222                      | 0           | 8        | 764                   | 1,137       |
| Wasatch County Sheriff             | 0          | 0                                   | 0                     | 0     | 0           | 0                               | 0                        | 0           | 0        | 2                     | 2           |
| Washington City PD                 | 0          | 15                                  | 11                    | 32    | 17          | 2                               | 63                       | 0           | 2        | 131                   | 273         |
| Washington County Sheriff          | 0          | 2                                   | 2                     | 79    | 5           | 2                               | 42                       | 0           | 3        | 482                   | 617         |
| Weber County Sheriff               | 1          | 83                                  | 40                    | 78    | 0           | 24                              | 60                       | 0           | 33       | 1,143                 | 1,462       |
| Wellington PD                      | 0          | 0                                   | 5                     | 2     | 0           | 0                               | 3                        | 0           | 0        | 27                    | 37          |
| West Bountiful PD                  | 1          | 2                                   | 2                     | 35    | 0           | 2                               | 24                       | 0           | 1        | 95                    | 162         |
| West Jordan PD                     | 2          | 2                                   | 164                   | 181   | 0           | 32                              | 308                      | 0           | 31       | 289                   | 1,009       |
| West Valley PD                     | 5          | 8                                   | 207                   | 440   | 281         | 30                              | 127                      | 1           | 122      | 485                   | 1,706       |
| Wildlife Resources                 | 0          | 0                                   | 2                     | 1     | 0           | 0                               | 7                        | 0           | 2        | 70                    | 82          |
| Woods Cross PD                     | 0          | 3                                   | 25                    | 8     | 0           | 1                               | 29                       | 0           | 0        | 142                   | 208         |
| TOTAL                              | 111        | 1,067                               | 3,791                 | 5,392 | 3,244       | 813                             | 7,291                    | 9           | 3,484    | 24,860                | 50,062      |

Since only 69 of the reporting agencies submit IBR data IBR statistics reflect only crimes reported by those jurisdictions. They do not reflect statewide data.

For a list of all agencies that submit IBR data see Page 63

# **Group B Arrest Breakdown – Incident Based Reporting**


| Group B Arrestees by Sex      |        |                   |        |                 |        |  |  |  |  |  |  |
|-------------------------------|--------|-------------------|--------|-----------------|--------|--|--|--|--|--|--|
| Offense                       | Female | Percent<br>Female | Male   | Percent<br>Male | TOTAL  |  |  |  |  |  |  |
| Bad Checks                    | 55     | 49.55%            | 56     | 50.45%          | 111    |  |  |  |  |  |  |
| Curfew / Loitering / Vagrancy | 362    | 33.93%            | 705    | 66.07%          | 1,067  |  |  |  |  |  |  |
| Disorderly Conduct            | 980    | 25.85%            | 2,811  | 74.15%          | 3,791  |  |  |  |  |  |  |
| DUI                           | 1,499  | 27.80%            | 3,893  | 72.20%          | 5,392  |  |  |  |  |  |  |
| Drunkenness                   | 617    | 19.02%            | 2,627  | 80.98%          | 3,244  |  |  |  |  |  |  |
| Family Offenses / Nonviolent  | 264    | 32.47%            | 549    | 67.53%          | 813    |  |  |  |  |  |  |
| Liquor Law Violations         | 2,061  | 28.27%            | 5,230  | 71.73%          | 7,291  |  |  |  |  |  |  |
| Peeping Tom                   | 0      | 0.00%             | 9      | 100.00%         | 9      |  |  |  |  |  |  |
| Trespass                      | 634    | 18.20%            | 2,850  | 81.80%          | 3,484  |  |  |  |  |  |  |
| All Other Offenses            | 7,024  | 28.25%            | 17,836 | 71.75%          | 24,860 |  |  |  |  |  |  |
| TOTAL                         | 13,496 | 26.96%            | 36,566 | 73.04%          | 50,062 |  |  |  |  |  |  |

|                                 | Group B Arrestees by Race       |                                   |       |         |  |  |         |           |        |         |             |  |  |
|---------------------------------|---------------------------------|-----------------------------------|-------|---------|--|--|---------|-----------|--------|---------|-------------|--|--|
| Offense                         | Asian or<br>Pacific<br>Islander | % Asian or<br>Pacific<br>Islander | Black | % Black | American<br>Indian or<br>Alaskan<br>Native | % American<br>Indian or<br>Alaskan<br>Native | Unknown | % Unknown | White  | % White | Grand Total |  |  |
| Bad Checks                      | 4                               | 3.60%                             | 4     | 3.60%   | 0  | 0.0%   | 6       | 5.41%     | 97     | 87.39%  | 111         |  |  |
| Curfew / Loitering / Vagrancy   | 18                              | 1.69%                             | 46    | 4.31%   | 20   | 1.87%  | 39      | 3.66%     | 944    | 88.47%  | 1,067       |  |  |
| Disorderly<br>Conduct           | 95                              | 2.51%                             | 283   | 7.47%   | 103  | 2.72%  | 173     | 4.56%     | 3,137  | 82.75%  | 3,791       |  |  |
| DUI                             | 150                             | 2.78%                             | 114   | 2.11%   | 138  | 2.56%  | 208     | 3.86%     | 4,782  | 88.69%  | 5,392       |  |  |
| Drunkenness                     | 62                              | 1.91%                             | 134   | 4.13%   | 484  | 14.92%                                       | 62      | 1.91%     | 2,502  | 77.13%  | 3,244       |  |  |
| Family Offenses /<br>Nonviolent | 17                              | 2.09%                             | 39    | 4.80%   | 11   | 1.35%  | 23      | 2.83%     | 723    | 88.93%  | 813         |  |  |
| Liquor Law<br>Violations        | 183                             | 2.51%                             | 357   | 4.90%   | 493  | 6.76%  | 295     | 4.05%     | 5,963  | 81.79%  | 7,291       |  |  |
| Peeping Tom                     | 0                               | 0.0%                              | 0     | 0.0%    | 0  | 0.0%   | 0       | 0.0%      | 9      | 100.0%  | 9           |  |  |
| Trespass                        | 73                              | 2.10%                             | 370   | 10.62%  | 167  | 4.79%  | 121     | 3.47%     | 2,753  | 79.02%  | 3,484       |  |  |
| All Other<br>Offenses           | 577                             | 2.32%                             | 1,255 | 5.05%   | 833  | 3.35%  | 898     | 3.61%     | 21,297 | 85.67%  | 24,860      |  |  |
| Grand Total                     | 1,179                           | 2.36%                             | 2,602 | 5.20%   | 2,249                                      | 4.49%  | 1,825   | 3.65%     | 42,207 | 84.31%  | 50,062      |  |  |

### **Clearance Rates**

Since only 69 of the reporting agencies submit IBR data, IBR statistics reflect only crimes reported by those jurisdictions. They do not reflect statewide data. For a list of all agencies that submit IBR data, see Page 63.

An offense cleared in 2010 may have occurred in a previous year.



| Offense                                  | Number of Incidents | Number of Incidents<br>Cleared by Arrest | Number of<br>Incidents Cleared<br>by Exception | Total<br>Cleared | Percent<br>Cleared |
|--|---------------------|--|--|------------------|--------------------|
| Offense                                  |                     | gainst Persons                           | by Exception                                   | Cleared          | Cleared            |
| Homicide Offenses                        | 45                  | 32                                       | 2  | 34               | 75.56%             |
| Assault Offenses                         | 22,855              | 10,776                                   | 1,641  | 12,417           | 54.33%             |
| Kidnapping/Abduction                     | 553                 | 119                                      | 33   | 152              | 27.49%             |
| Sex Offenses - Forcible                  | 2,533               | 518                                      | 279  | 797              | 31.46%             |
| Sex Offenses – Non-forcible              | 213                 | 76                                       | 21   | 97               | 45.54%             |
| TOTAL CRIMES AGAINST PERSONS             | 26,199              | 11,521                                   | 1,976  | 13,497           | 51.52%             |
|  | Crimes A            | Against Society                          |  |                  |                    |
| Drug/Narcotic Offenses                   | 18,929              | 11,841                                   | 56   | 11,897           | 62.85%             |
| Gambling Offenses                        | 3                   | 0  | 0  | 0                | 0.00%              |
| Pornography/Obscene Material             | 284                 | 55                                       | 8  | 63               | 22.18%             |
| Prostitution Offenses                    | 507                 | 381                                      | 2  | 383              | 75.54%             |
| Weapon Law Violations                    | 2,136               | 1,054                                    | 28   | 1,082            | 50.66%             |
| TOTAL CRIMES AGAINST SOCIETY             | 21,859              | 13,331                                   | 94   | 13,425           | 61.42%             |
|  | Crimes A            | gainst Property                          |  |                  |                    |
| Arson                                    | 252                 | 67                                       | 3  | 70               | 27.78%             |
| Bribery                                  | 4                   | 1  | 0  | 1                | 25.00%             |
| Burglary/Breaking & Entering             | 12,209              | 1,192                                    | 202  | 1,394            | 11.42%             |
| Counterfeiting/Forgery                   | 3,121               | 837                                      | 85   | 922              | 29.54%             |
| Destruction/Damage/Vandalism of Property | 29,752              | 3,762                                    | 496  | 4,258            | 14.31%             |
| Embezzlement                             | 129                 | 34                                       | 8  | 42               | 32.56%             |
| Extortion/Blackmail                      | 29                  | 7  | 3  | 10               | 34.48%             |
| Fraud Offenses                           | 8,169               | 686                                      | 135  | 821              | 10.05%             |
| Larceny/Theft Offenses                   | 58,944              | 16,161                                   | 633  | 16,794           | 28.49%             |
| Motor Vehicle Theft                      | 5,416               | 264                                      | 79   | 343              | 6.33%              |
| Robbery                                  | 1,182               | 401                                      | 55   | 456              | 38.58%             |
| Stolen Property Offenses                 | 1,153               | 632                                      | 8  | 640              | 55.51%             |
| TOTAL CRIMES AGAINST PROPERTY            | 120,360             | 24,044                                   | 1,707  | 25,751           | 21.39%             |
| GRAND TOTAL                              | 168,418             | 48,896                                   | 3,777  | 52,673           | 31.28%             |

**ADULT**: An individual 18 years of age or older.

**AGGRAVATED ASSAULT**: The FBI's Uniform Crime Reporting Program defines Aggravated Assault as: "An unlawful attack by one person upon another wherein the offender uses a weapon or displays it in a threatening manner, or the victim suffers obvious severe or aggravated bodily injury involving apparent broken bones, loss of teeth, possible internal injury, severe laceration, or loss of consciousness." See also, Simple Assault.

**ALL OTHER OFFENSES**: Agencies that submit Summary Based data record all arrests that cannot be categorized under any other Part II Category in "All Other Offenses." Such arrests can include, but are not limited to, the crimes of: Anarchism, Bigamy and Polygamy, Blackmail, Bribery, Contempt of Court, Contributing to Juvenile Delinquency, Kidnapping, and Marriage within Prohibited Degrees, Perjury, Possession of Burglary Tools, Possession of Narcotic Paraphernalia, Riot, and Trespass.

**AMERICAN INDIAN OR ALASKAN NATIVE - RACE**: A person having origins in any of the original peoples of North America, and who maintains cultural identification through tribal affiliation or community recognition. The other three categories of race are White, Black, and Asian or Pacific Islander. *From the FBI's Uniform Crime Reporting Handbook* 

**ARSON**: The FBI's Uniform Crime Reporting Program defines Arson as: "Unlawfully and intentionally damaging, or attempting to damage, any real or personal property by fire or incendiary device."

**ASIAN OR PACIFIC ISLANDER - RACE**: A person having origins in any of the original peoples of the Far East, Southeast Asia, the Indian subcontinent, or the Pacific Islands. The other three categories of race are White, Black, and American Indian or Alaskan Native. *From the FBI's Uniform Crime Reporting Handbook* 

**BAD CHECKS**: Knowingly and intentionally writing and/or negotiating checks drawn against insufficient or nonexistent funds. Includes fraudulent checks and insufficient funds checks but not counterfeited checks or forged checks. *From the FBI's Uniform Crime Reporting Handbook, NIBRS Edition* 

**BLACK - RACE**: A person having origins in any of the black racial groups of Africa. The other three categories of race are White, American Indian or Alaskan Native, and Asian or Pacific Islander. *From the FBI's Uniform Crime Reporting Handbook* 

**BLACKMAIL**: see Extortion/Blackmail

**BRIBERY**: The offering, giving, receiving, or soliciting of anything of value (i.e., a bribe, gratuity, or kickback) to sway the judgment or action of a person in a position of trust or influence. *From the FBI's Uniform Crime Reporting Handbook, NIBRS Edition* 

**BURGLARY**: The FBI's Uniform Crime Reporting Program defines Burglary as: "The unlawful entry into a building or other structure with the intent to commit a felony or a theft."

**CLEARANCE** - incidents may be cleared by arrest or by exceptional means.

Clearance by Arrest. The FBI's Uniform Crime Reporting Program states that "an offense is cleared by arrest or solved for crime reporting purposes when at least one person is: 1) arrested, 2) charged with the commission of the offense; and then turned over to the court for prosecution (whether following arrest, court summons, or police notice). Although no physical arrest is made, a clearance when the offender is a person under 18 years of age and is cited to appear in juvenile court or before other juvenile authorities."

Clearance by Exception: The FBI's Uniform Crime Reporting Program states that "In certain situations, law enforcement is not able to follow the three outlined steps under 'clearance by arrest' to clear offenses known to them." However, "if the following questions can be answered 'yes,' the offense is considered to be 'Cleared by Exception."

- 1. Has the investigation definitely established the identity of the offender?
- 2. Is there enough information to support an arrest, charge, and turning over to the court for prosecution?
- 3. Is the exact location of the offender known so that the subject could be taken into custody now?
- 4. Is there some reason outside law enforcement control that precludes arresting, charging, and prosecuting the offender?

Some examples of exceptional clearance situations:

- Death of the offender (suicide, killed by law enforcement, murder-suicide situation, natural causes)
- · Deathbed confession by offender
- Offender already in custody or serving sentence for another offense
- Extradition denied
- Victim refuses to cooperate in prosecution
- The handing over of a juvenile offender to his/her parents in instances involving minor offenses where no referral is made to juvenile court

The preceding from the "Uniform Crime Reporting Handbook"

**COUNTERFEITING/FORGERY**: The altering, copying, or imitation of something, without authority or right, with the intent to deceive or defraud by passing the copy or thing altered or imitated as that which is original or genuine; or the selling, buying, or possession of an altered, copied, or imitated thing with the intent to deceive or defraud. *From the FBI's Uniform Crime Reporting Handbook, NIBRS Edition* 

**CRIME RATE PER 1,000**: Number of crimes committed for every 1,000 residents. Breaking down the number of crimes by size of population is one way to gauge how an agency's crime rates compare with those of other agencies. Crime Rate per 1,000 is calculated by dividing the agency's number of crimes by the agency's population, and multiplying the result by 1,000. ((Crimes/Population)\*1,000)

**CURFEW/LOITERING/VAGRANCY VIOLATIONS**: The violation of a court order, regulation, ordinance, or law requiring the withdrawal of persons from the streets or other specified areas; prohibiting persons from remaining in an area or place in an idle or aimless manner; or prohibiting persons from going from place to place without visible means of support. *From the FBI's Uniform Crime Reporting Handbook, NIBRS Edition* 

**DANGEROUS NONNARCOTIC DRUGS**: According to the Federal Bureau of Investigation's Uniform Crime Reporting Program, the drug category "Dangerous Non-narcotic Drugs" includes drugs such as barbiturates, Benzedrine, etc.

**DESTRUCTION / DAMAGE / VANDALISM OF PROPERTY**: To willfully or maliciously destroy, damage, deface, or otherwise injure real or personal property without the consent of the owner or the person having custody or control of it. *From the FBI's Uniform Crime Reporting Handbook, NIBRS Edition* 

**DISORDERLY CONDUCT**: Any behavior that tends to disturb the public peace or decorum, scandalizes the community, or shock the public sense of morality. *From the FBI's Uniform Crime Reporting Handbook, NIBRS Edition* 

**DRIVING UNDER THE INFLUENCE**: Driving or operating a motor vehicle or common carrier while mentally or physically impaired as the result of consuming an alcoholic beverage or using a drug or narcotic. This offense includes driving while intoxicated and operating a bus, train, streetcar, boat, etc., while under the influence. *From the FBI's Uniform Crime Reporting Handbook, NIBRS Edition* 

**DRUG/NARCOTIC OFFENSES**: The violation of laws prohibiting the production, distribution, and/or use of certain controlled substances and the equipment or devices utilized in their preparation and/or use. *From the FBI's Uniform Crime Reporting Handbook, NIBRS Edition* 

**DRUNKENNESS**: To drink alcoholic beverages to the extent that one's mental faculties and physical coordination are substantially impaired. Included are drunk and disorderly, common drunkard, habitual drunkard, and intoxication. *From the FBI's Uniform Crime Reporting Handbook, NIBRS Edition* 

**EMBEZZLEMENT**: The unlawful misappropriation by an offender to his/her own use or purpose of money, property, or some other thing of value entrusted to his/her care, custody, or control. *From the FBI's Uniform Crime Reporting Handbook, NIBRS Edition* 

**EXTORTION/BLACKMAIL**: To unlawfully obtain money, property, or any other thing of value, either tangible or intangible, through the use or threat of force, misuse of authority, threat of criminal prosecution, threat of destruction of reputation or social standing, or through other coercive means. *From the FBI's Uniform Crime Reporting Handbook, NIBRS Edition* 

**FAMILY OFFENSES, NON-VIOLENT**: Unlawful, non-violent acts by a family member (or legal guardian) which threaten the physical, mental, or economic well-being or morals of another family member and which are not classifiable as other offenses, such as Assault, Incest, Statutory Rape, etc. This offense includes: abandonment, desertion, neglect, non-support, non-violent abuse, and non-violent cruelty to other family members. It also includes the non-payment of court-ordered alimony, as long as it is not considered to be "Contempt of Court" within the reporting jurisdiction. *From the FBI's Uniform Crime Reporting Handbook, NIBRS Edition* 

**FORCIBLE FONDLING**: The touching of the private body parts of another person for the purpose of sexual gratification, forcibly and/or against that person's will; or, not forcibly or against the person's will where the victim is incapable of giving consent because of his/her youth or because of his/her temporary or permanent mental incapacity. For Incident Based Reporting (IBR) purposes, this falls under the category of "Sex Offenses, Forcible." *From the FBI's Uniform Crime Reporting Handbook, NIBRS Edition* 

**FORCIBLE RAPE**: The carnal knowledge of a person, forcibly and/or against that person's will; or not forcibly or against the person's will where the victim is incapable of giving consent because of his/her temporary or permanent mental or physical incapacity (or because of his/her youth.) For Incident Based Reporting (IBR) purposes, this falls under the category of "Sex Offenses, Forcible." *From the FBI's Uniform Crime Reporting Handbook, NIBRS Edition* 

**FORCIBLE SODOMY**: Oral or anal sexual intercourse with another person, forcibly and/or against that person's will, or not forcibly or against the person's will where the victim is incapable of giving consent because of his/her youth or because of his/her temporary or permanent mental or physical incapacity. For Incident Based Reporting (IBR) purposes, this falls under the category of "Sex Offenses, Forcible." *From the FBI's Uniform Crime Reporting Handbook, NIBRS Edition* 

**FRAUD**: The intentional perversion of the truth for the purpose of inducing another person or other entity in reliance upon it to part with something of value or to surrender a legal right. From the FBI's Uniform Crime Reporting Handbook, NIBRS Edition

**GAMBLING OFFENSES**: To unlawfully bet or wager money or something else of value; assist, promote, or operate a game of chance for money or some other stake; possess or transmit wagering information; manufacture, sell, purchase, possess, or transport gambling equipment, devices, or goods; or tamper with the outcome of a sporting event or contest to gain a gambling advantage. *From the FBI's Uniform Crime Reporting Handbook, NIBRS Edition* 

**GROUP A OFFENSES**: Agencies that submit data using the Incident Based Reporting (IBR) system submit detailed data on 22 "Group A" Offenses, which include: Arson, Assault Offenses, Bribery, Burglary, Counterfeiting/Forgery, Destruction/Damage/Vandalism of Property, Drug/Narcotic Offenses, Embezzlement, Extortion/Blackmail, Fraud Offenses, Gambling Offenses, Homicide Offenses, Kidnapping/Abduction, Larceny/Theft Offenses, Motor Vehicle Theft, Pornography/Obscene Material, Prostitution Offenses, Robbery, Sex Offenses (Forcible), Sex Offenses (Non-forcible), Stolen Property Offenses, and Weapon Law Violations. In contrast, agencies that submit data using the Summary Based Reporting system only submit detailed data on the eight "Index Crimes." (IBR agencies also submit arrest data on 10 "Group B Offenses.")

**GROUP B OFFENSES**: Agencies that submit data using the Incident Based Reporting (IBR) system submit arrest data on the 11 "Group B Offenses" of Bad Checks, Curfew/Loitering/Vagrancy Violations, Disorderly Conduct, DUI, Drunkenness, Family Offenses (Non-violent), Liquor Law Violations, Peeping Tom, Runaways, Trespass, and All Other Offenses. (IBR agencies also submit detailed data on 22 "Group A Offenses.")

**HATE CRIME**: The FBI's Uniform Crime Reporting Program defines Hate Crime as: "A criminal offense committed against a person or property which is motivated, in whole or in part, by the offender's bias against a race, religion, ethnic/national origin group, sexual orientation group, or disability."

**HISPANIC - ETHNICITY**: All persons of Mexican, Puerto Rican, Cuban, Central or South American, or other Spanish culture or origin, regardless of race. The other category of ethnicity is Non-Hispanic. *From the FBI's Uniform Crime Reporting Handbook* 

**HOMICIDE**: The FBI's Uniform Crime Reporting Program defines Homicide as: "The willful (non-negligent) killing of one human being by another."

**INCEST**: Non-forcible sexual intercourse between persons who are related to each other within the degrees wherein marriage is prohibited by law. For Incident Based Reporting (IBR) purposes, this falls under the category of "Sex Offenses, Non-forcible." *From the FBI's Uniform Crime Reporting Handbook, NIBRS Edition* 

**INCIDENT BASED REPORTING**: Incident Based Reporting (IBR) uses computer technology and a more detailed data base to collect details about the offenses, victims, offenders, property, and arrests involved in each crime incident. Because it gathers more detailed data than the traditional Summary Based Reporting Program, it is possible to analyze various aspects of the crime which is occurring in our society, and provide law enforcement administrators, elected officials, and other planners and policy makers with the precise information they need.

**INDEX CRIMES**: According to the Federal Bureau of Investigation's Uniform Crime Reporting Program, "Index Crimes" (also referred to as "Part I Crimes") are the offenses of Homicide, Rape, Robbery, Aggravated Assault, Burglary, Larceny/Theft, Motor Vehicle Theft, and Arson.

**INTIMIDATION**: To unlawfully place another person in reasonable fear of bodily harm through the use of threatening words and/or other conduct, but without displaying a weapon or subjecting the victim to actual physical attack. *From the FBI's Uniform Crime Reporting Handbook, NIBRS Edition* 

**JUVENILE**: Any individual 17 years of age or younger.

**KIDNAPPING / ABDUCTION**: The unlawful seizure, transportation, and/or detention of a person against his/her will, or of a minor without the consent of his/her custodial parent(s) or legal guardian. *From the FBI's Uniform Crime Reporting Handbook, NIBRS Edition* 

**LARCENY/THEFT**: The FBI's Uniform Crime Reporting Program defines Larceny/Theft as: "The unlawful taking, carrying, leading, or riding away of property from the possession, or constructive possession, of another person."

**LIQUOR LAW VIOLATIONS**: The violation of laws or ordinances prohibiting the manufacture, sale, purchase, transportation, possession, or use of alcoholic beverages. Does not include the separate offenses of Driving Under the Influence and Drunkenness. *From the FBI's Uniform Crime Reporting Handbook, NIBRS Edition* 

**MANSLAUGHTER BY NEGLIGENCE**: The FBI's Uniform Crime Reporting Program defines Manslaughter by Negligence as: "The killing of another person through gross negligence."

MOTOR VEHICLE: A self-propelled vehicle that runs on land surface and not on rails.

**MOTOR VEHICLE THEFT**: The FBI's Uniform Crime Reporting Program defines Motor Vehicle Theft as: "The theft of a Motor Vehicle."

Theft is defined as: "The unlawful taking, carrying, leading, or riding away of property from the possession, or constructive possession, of another person." A Motor Vehicle is defined as: "A self-propelled vehicle that runs on land surface and not on rails."

MURDER: see Homicide

**NON-HISPANIC - ETHNICITY**: All persons, regardless of race, who do not fit the definition of the Hispanic ethnic group. *From the FBI's Uniform Crime Reporting Handbook* 

**OFFENSES AGAINST FAMILY AND CHILDREN**: Unlawful, non-violent acts by a family member (or legal guardian) which threaten the physical, mental, or economic well-being or morals of another family member and which are not classifiable as other offenses, such as Assault, Incest, Statutory Rape, etc. This offense includes: abandonment, desertion, neglect, non-support, non-violent abuse, and non-violent cruelty to other family members. It also includes the non-payment of court-ordered alimony, as long as it is not considered to be "Contempt of Court" within the reporting jurisdiction. *From the FBI's Uniform Crime Reporting Handbook, NIBRS Edition* 

**OPIUM OR COCAINE AND THEIR DERIVATIVES**: According to the Federal Bureau of Investigation's Uniform Crime Reporting Program, the drug category "Opium or Cocaine and Their Derivatives" includes the drugs of opium, cocaine, morphine, heroin, codeine, and other similar narcotics.

**PART I CRIMES**: According to the Federal Bureau of Investigation's Uniform Crime Reporting Program, "Part I Crimes" (also referred to as "Index Crimes") are the offenses of Homicide, Rape, Robbery, Aggravated Assault, Burglary, Larceny/Theft, Motor Vehicle Theft, and Arson. See also Part II Crimes.

**PART II CRIMES**: According to the Federal Bureau of Investigation's Uniform Crime Reporting Program, "Part II Crimes" encompass all other crime classifications outside those defined as Part I offenses. Agencies that submit Summary Based data collect only arrest data for Part II Crimes. Part II crimes include: Simple Assaults, Counterfeiting/Forgery, Fraud, Embezzlement, Stolen Property Offenses, Vandalism, Weapons Offenses, Prostitution and Commercialized Vice, Sex Offenses (except rape, prostitution), Drug Abuse Violations, Gambling, Offenses Against the Family and Children, DUI, Liquor Laws, Drunkenness, Disorderly Conduct, Vagrancy, Curfew and Loitering, Runaways (under 18 years of age) and All Other Offenses.

**PEEPING TOM**: To secretly look through a window, doorway, keyhole, or other aperture for the purpose of voyeurism. *From the FBI's Uniform Crime Reporting Handbook, NIBRS Edition* 

PERSONAL WEAPON: Hands, fists, feet, teeth, etc.

**PORNOGRAPHY/OBSCENE MATERIAL**: The violation of laws or ordinances prohibiting the manufacture, publishing, sale, purchase, or possession of sexually explicit material, e.g., literature, photographs, etc. *From the FBI's Uniform Crime Reporting Handbook, NIBRS Edition* 

**PROPERTY CRIMES**: The offenses of Burglary, Larceny/Theft, Motor Vehicle Theft, and Arson. See also Violent Crimes.

**PROSTITUTION OFFENSES**: To unlawfully engage in or promote sexual activities for profit. *From the FBI's Uniform Crime Reporting Handbook, NIBRS Edition* 

**RAPE**: The FBI's Uniform Crime Reporting Program defines Rape as: "The carnal knowledge of a person forcibly and/or against that person's will; or not forcibly or against the person's will where the victim is incapable of giving consent because of his/her temporary or permanent mental or physical incapacity (or because of his/her youth)."

**ROBBERY**: The FBI's Uniform Crime Reporting Program defines Robbery as: "The taking, or attempting to take, anything of value under confrontational circumstances from the control, custody, or care of another person by force or threat of force or violence and/or by putting the victim in fear of immediate harm."

**RUNAWAY**: A person under 18 years of age who has left home without the permission of his/her parent(s) or legal guardian. *From the FBI's Uniform Crime Reporting Handbook, NIBRS Edition* 

**SEX OFFENSES, FORCIBLE**: Any sexual act directed against another person, forcibly and/or against that person's will; or not forcibly or against the person's will where the victim is incapable of giving consent. In Incident Based Reporting (IBR) this includes the categories of Forcible Rape, Forcible Sodomy, Sexual Assault with an Object, and Forcible Fondling. *From the FBI's Uniform Crime Reporting Handbook, NIBRS Edition* 

**SEX OFFENSES, NON-FORCIBLE**: Unlawful, non-forcible sexual intercourse. In Incident Based Reporting (IBR) this includes the categories of Incest and Statutory Rape. *From the FBI's Uniform Crime Reporting Handbook, NIBRS Edition* 

**SEX OFFENSES (NOT RAPE, PROSTITUTION)**: (Except forcible rape, prostitution, and commercialized vice.) Include all offenses against chastity, common decency, morals, and the like, such as: Incest, Indecent Exposure, Indecent Liberties, Sodomy or Crime Against Nature, Statutory Rape (no force), etc. *From the FBI's Uniform Crime Reporting Handbook* 

**SEXUAL ASSAULT WITH AN OBJECT**: To use an object or instrument to unlawfully penetrate, however slightly, the genital or anal opening of the body of another person, forcibly and/or against that person's will; or not forcibly or against the person's will where the victim is incapable of giving consent because of his/her youth or because of his/her temporary or permanent mental or physical incapacity. For Incident Based Reporting (IBR) purposes, this falls under the category of "Sex Offenses, Forcible." *From the FBI's Uniform Crime Reporting Handbook, NIBRS Edition* 

**SIMPLE ASSAULT**: The FBI's Uniform Crime Reporting Program defines Simple Assault as: "All assaults which do not involve the use of a firearm, knife, cutting instrument, or other dangerous weapon and in which there were no serious or aggravated injuries to the victim."

Simple Assault IS NOT considered an "Index Crime," and simple assaults are not included in breakdowns of "Index Crimes," or analyses of aggravated assaults. See the definition of Aggravated Assault.

**STATUTORY RAPE**: Non-forcible sexual intercourse with a person who is under the statutory age of consent. For Incident Based Reporting (IBR) purposes, this falls under the category of "Sex Offenses, Non-forcible." *From the FBI's Uniform Crime Reporting Handbook, NIBRS Edition* 

**STOLEN PROPERTY OFFENSES**: Receiving, buying, selling, possessing, concealing, or transporting any property with the knowledge that it has been unlawfully taken, as by burglary, embezzlement, fraud, larceny, robbery, etc. *From the FBI's Uniform Crime Reporting Handbook, NIBRS Edition* 

**SYNTHETIC NARCOTICS**: According to the Federal Bureau of Investigation's Uniform Crime Reporting Program, the drug category "Synthetic Narcotics" includes all "manufactured narcotics which can cause true drug addiction (demerol, methadones, etc.)"

**THEFT**: (also referred to as Larceny or Larceny/Theft) The FBI's Uniform Crime Reporting Program defines Larceny/Theft as: "The unlawful taking, carrying, leading, or riding away of property from the possession, or constructive possession, of another person."

**TOTAL CRIME INDEX**: Total number of "Index Crimes" or "Part I Crimes" reported by an agency.

**TRESPASS OF REAL PROPERTY**: To unlawfully enter land, a dwelling or other real property. *From the FBI's Uniform Crime Reporting Handbook, NIBRS Edition* 

**UNIFORM CRIME REPORTING (UCR)**: A city, county, and state law enforcement program that provides a nationwide view of crime based on the submission of statistics by law enforcement agencies throughout the country. Data submitted in the Summary Based program is mostly limited to the reporting of known "Index Crimes" and criminal arrest data. Data submitted in the Incident Based Reporting (IBR) program gathers more detailed data than does the Summary Based program.

VAGRANCY: see Curfew/Loitering/Vagrancy Violations

VANDALISM: see Destruction/Damage/Vandalism of Property

**VIOLENT CRIMES**: The offenses of Homicide, Rape, Robbery, and Aggravated Assault. See also Property Crimes.

**WEAPON LAW VIOLATIONS**: The violation of laws or ordinances prohibiting the manufacture, sale, purchase, transportation, possession, concealment, or use of firearms, cutting instruments, explosives, incendiary devices, or other deadly weapons. *From the FBI's Uniform Crime Reporting Handbook, NIBRS Edition* 

**WHITE - RACE**: A person having origins in any of the original peoples of Europe, North Africa, or the Middle East. The other three categories of race are Black, American Indian or Alaskan Native, and Asian or Pacific Islander. *From the FBI's Uniform Crime Reporting Handbook*